

PROJECT TEAM

Cathy Baker-Eclipse

Project Manager cathy.baker-eclipse@boston.gov or 617-961-3058

Marchelle Jacques-Yarde

Outreach Coordinator, External Affairs marchelle.jacques-yarde@boston.gov or 617-961-3006

Cheri Ruane, RLA

Practice Leader, Weston & Sampson Design Studio

Jeanne Lukenda, RLA

Senior Project Manager, Weston & Sampson Design Studio

Elise Bluell

Landscape Designer, Weston & Sampson Design Studio

Dave Cotter

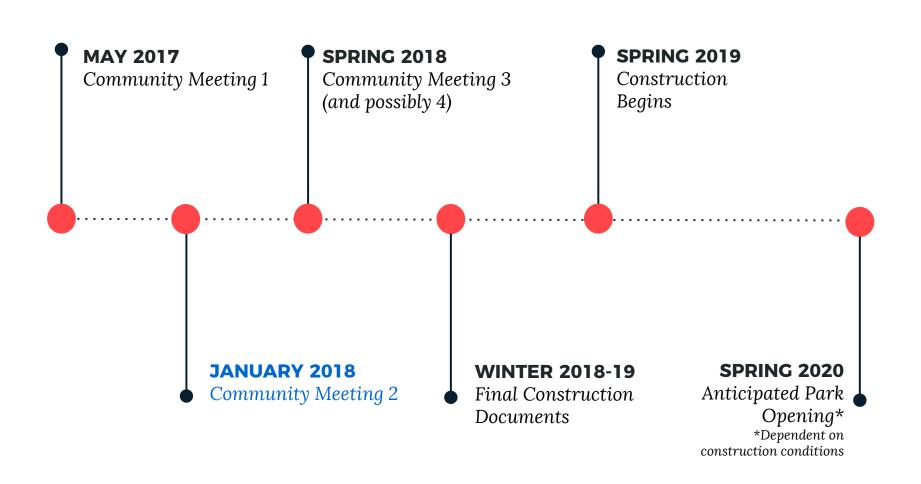
Office of Neighborhood Services for McConnell Playground david.cotter@boston.gov or 617-635-4819

AGENDA

- WELCOMING REMARKS
- PROJECT OVERVIEW & SCHEDULE
- COMMUNITY MEETING #1 REVIEW WHAT WE HEARD
- **EXISTING CONDITIONS**
- PROPOSED CONCEPT PLANS
- 6 PRECEDENT IMAGERY
- LISTENING & DISCUSSION



PROJECT SCHEDULE & FUNDING



Community Meeting #1 - What we heard from you

- The park is loved by the neighborhood and is a premier waterfront destination for the residents
- Parking is an ongoing issue unorganized, unenforced, and lacks emergency access
- Consider field layout for multiple sport uses, but Baseball/Little League/Softball should remain the primary use
- Improve field drainage and/or Synthetic Turf surfacing
- Interested in the addition of a Challenger League ball field
- Modernize sports lighting
- Sport equipment storage should remain
- Imaginative and interactive playground with increased accessibility

Ongoing Coordination:

Department of Conservation and Recreation (DCR)

Boston Police Department (BPD)

Boston Transportation Department (BTD)

MassDOT

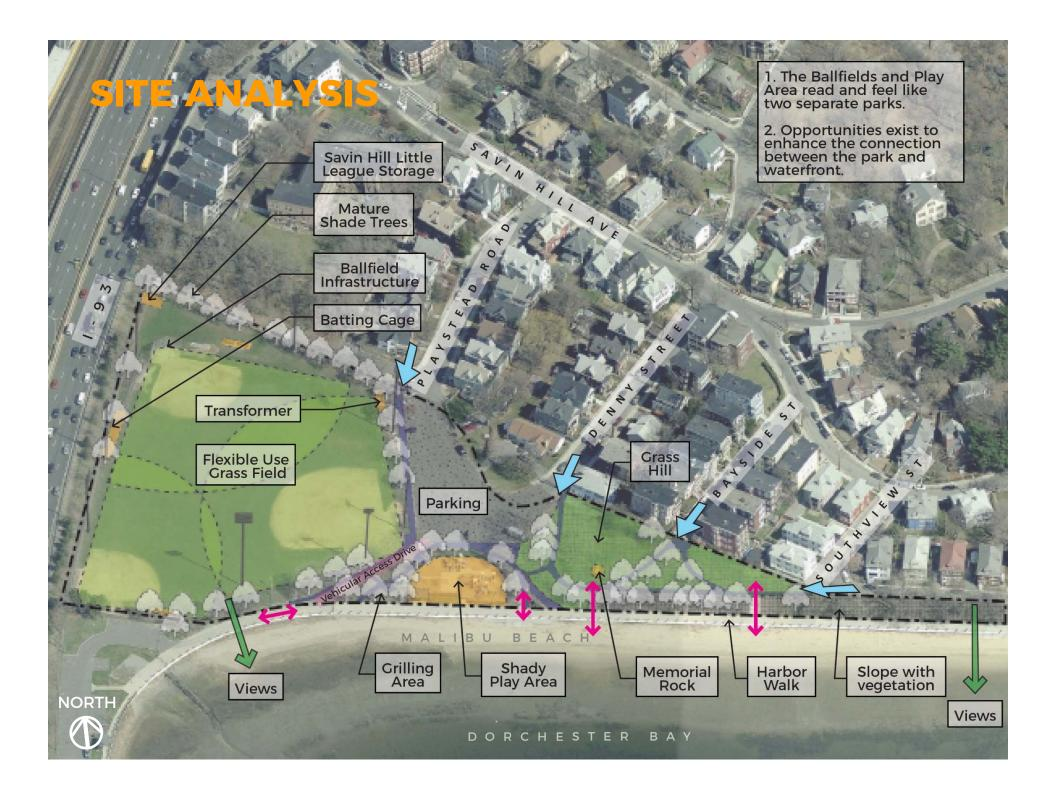
Office of Neighborhood Services (ONS)

Public Works Department (PWD)

Boston Water and Sewer Commission (BWSC)

Climate Ready Boston

Conservation Commission



EXISTING PERMITTED USE ACTIVITIES

Savin Hill Little League

- Baseball (ages 4-15)
- Challenger (ages 6-14)
- Youth Softball
- Adult Softball
- Soccer (ages 4-13)
- Kickball



NON-PERMIT SITE AREAS









Walking, jogging, reading, social interaction, sun bathing, frisbee, yoga, picnicking, and others...

RECENT STORM EVENTS



1/4/2018 Photo via Brian Taylor



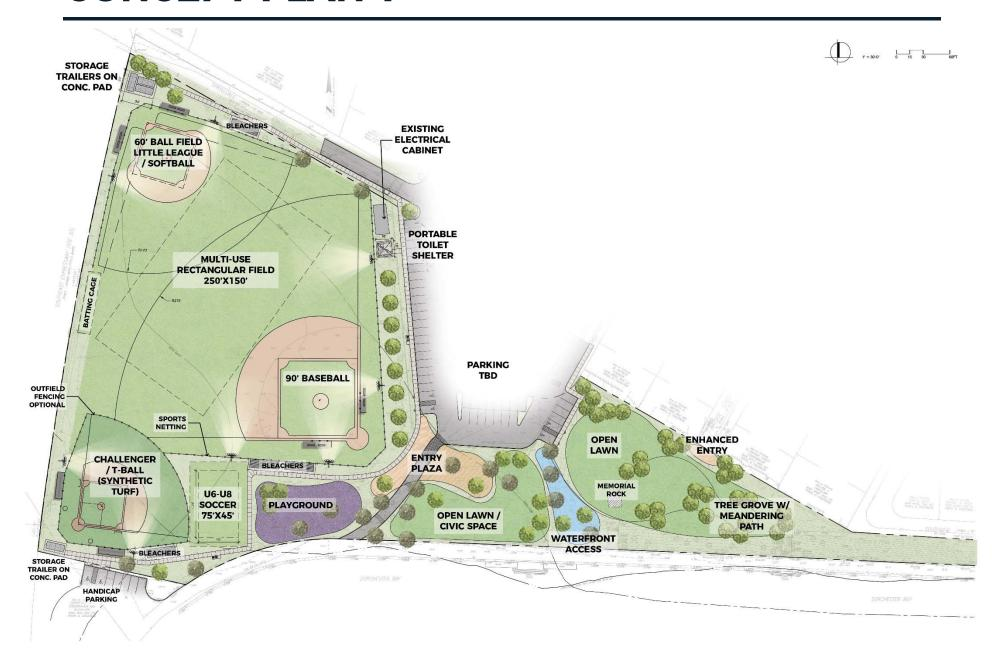
High Tide 11/6/2017 +/- 12ft. Photo via W&S

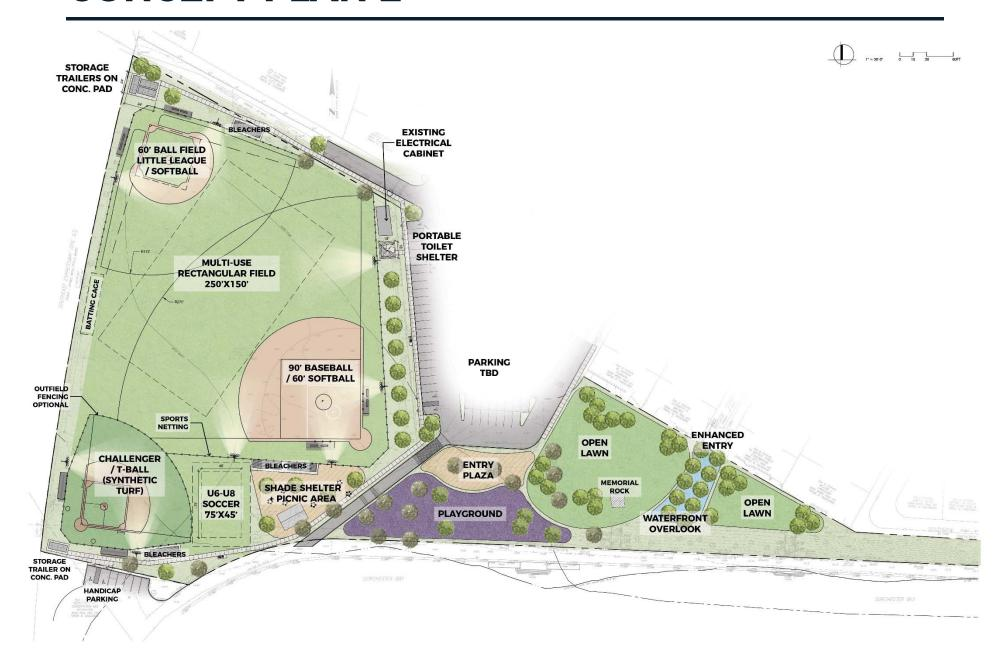


1/4/2018 Photo via Twitter



High Tide 11/6/2017 +/- 12ft. Photo via W&S





PRECEDENT IMAGES - FIELDS









PRECEDENT IMAGES - PLAYGROUND









PRECEDENT IMAGES - PASSIVE / PLAZA





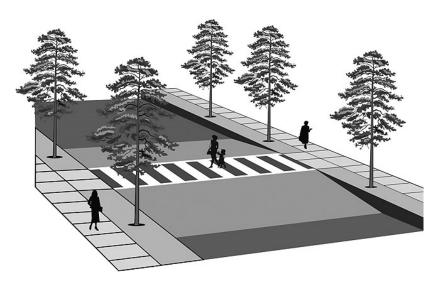




PRECEDENT IMAGES - PEDESTRIAN SAFETY









LISTENING & DISCUSSION

Field Alternatives:

- Combined Little League / Baseball vs separate 90' / 60' base paths
- Natural vs. Synthetic Turf

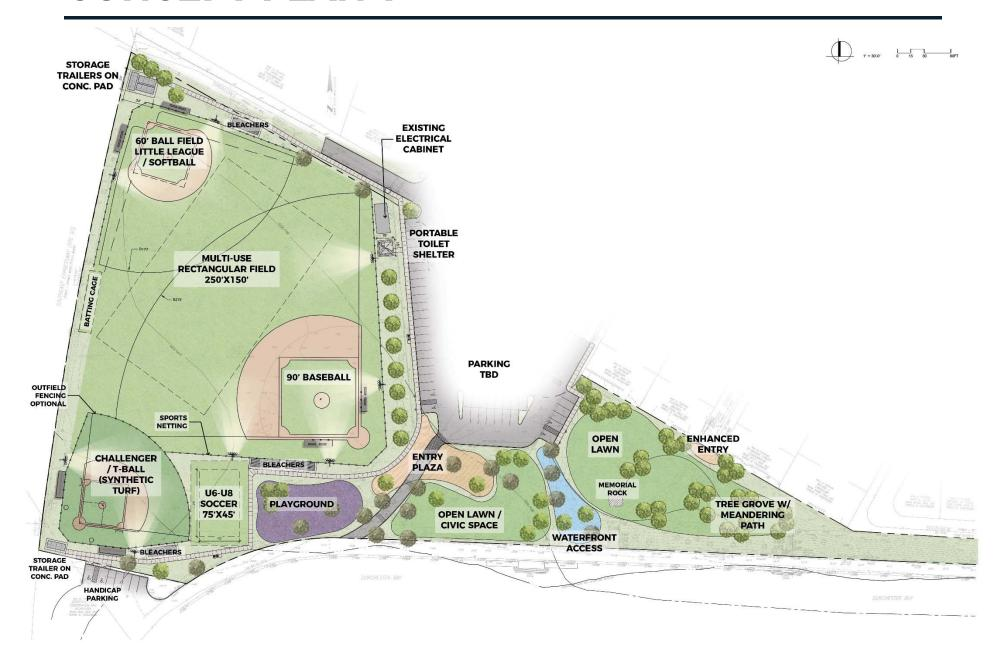
Playground Locations:

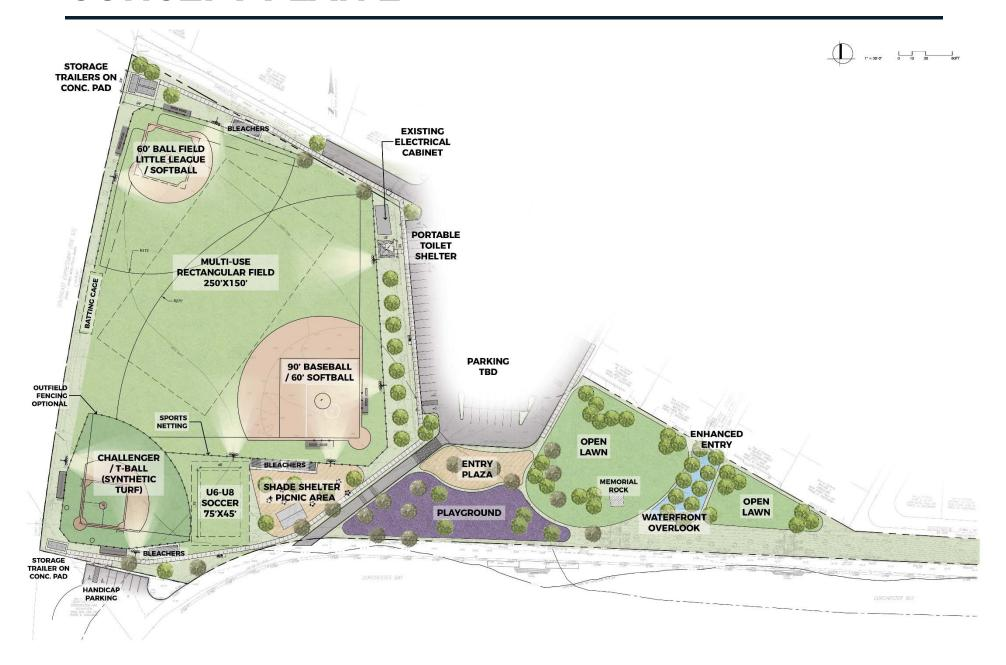
Next to fields vs. existing location

Entry Plaza:

Vehicular separation vs. integrated with traffic calming devices

Other thoughts or concerns?







Next Meeting Date TBD

For questions, maintenance requests or concerns regarding any of our parks contact 311





