

Improvements to

Paul Revere Mall The Prado Community Meeting #2



AGENDA

- 1 PROJECT TEAM INTRODUCTION
- 2 PROJECT OVERVIEW
- 3 PRESENTATION
- 4 LISTENING & DISCUSSION
- 5 CLOSING REMARKS & NEXT STEPS

Project Team

Allison Perlman

Allison.Perlman@boston.gov or 617-961-3035

Marchelle Jacques-Yarde

Outreach Coordinator, External Affairs marchelle.jacques-yarde@boston.gov or 617-961-3006

Kyle Zick

Kyle Zick Landscape Architecture, Inc.

Maria Lanza

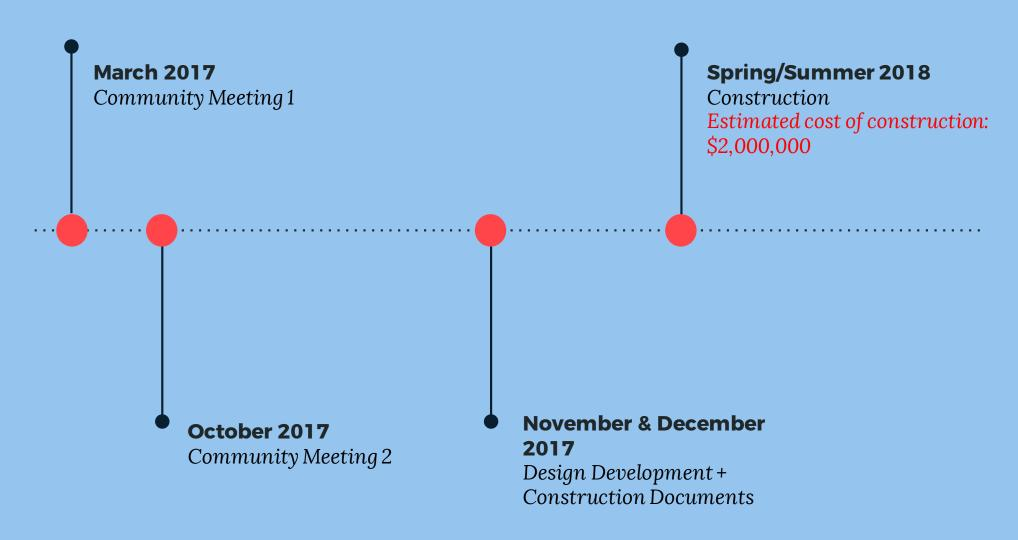
Office of Neighborhood Services

Maria.Lanza@boston.gov or phone number 617-635-4987

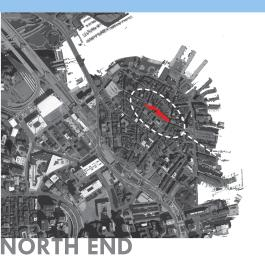


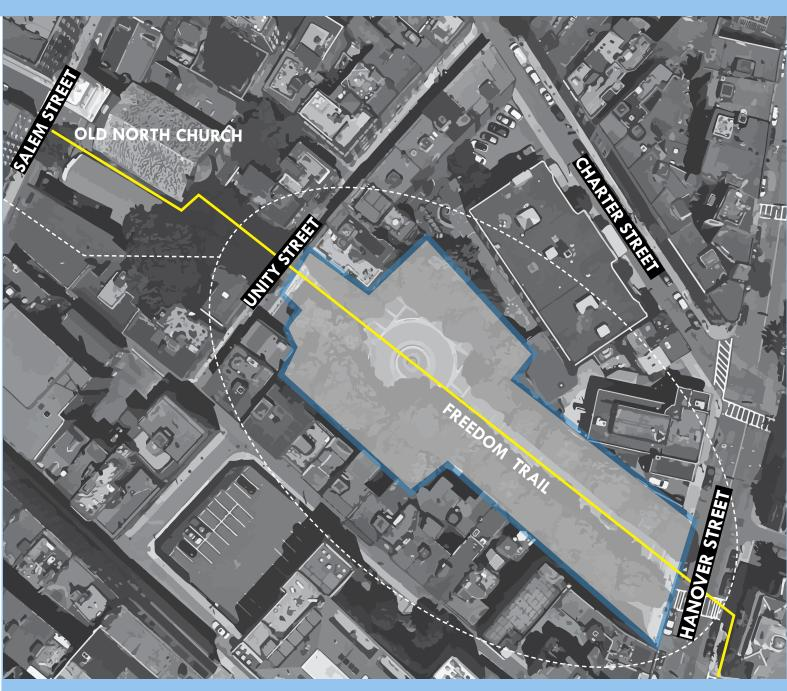
Project Schedule & Funding

*Construction timing contigent on availabilty of funding through the White Fund



Project Overview








Project Overview


- Preserve and Protect/ExistingTrees
- •Expand Usable Park Area
- •Improve Universal Access
- •Improve Park Access
- Enhance Park Visibility
- •Improve Neighborhood Connectivity/Programming
- •Design Flexible, Multifunctional park spaces
- Site Drainage
- Fountain Operation
- Conservation of Historic Features



Site Analysis History & Context

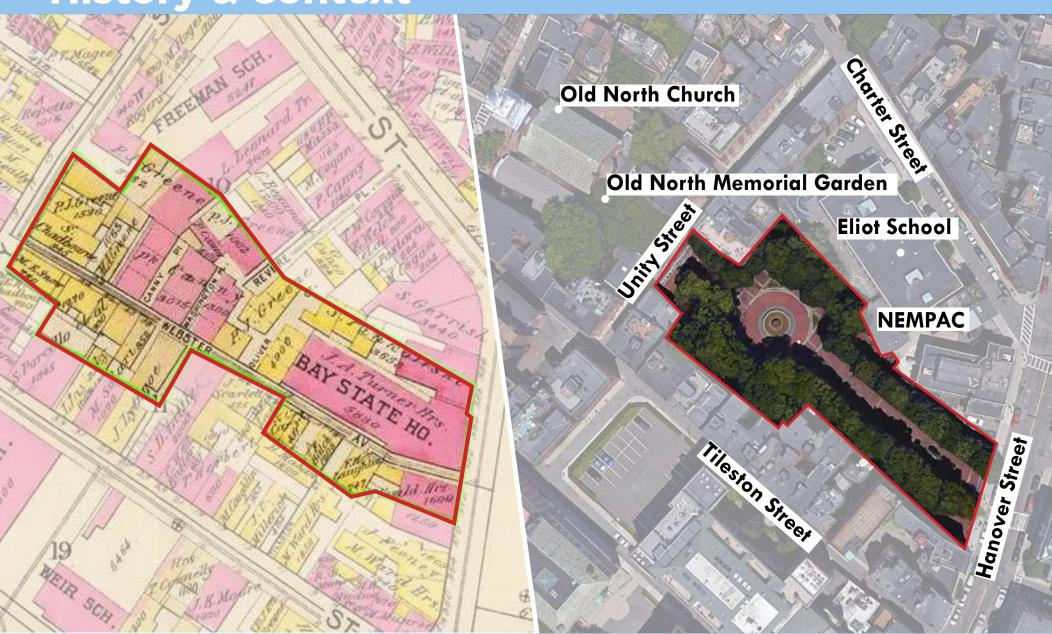


Webster Avenue, razed to create the Prado



Newly Constructed Prado

History & Context



Site Analysis Access & Accessibility




Site Analysis Amenities





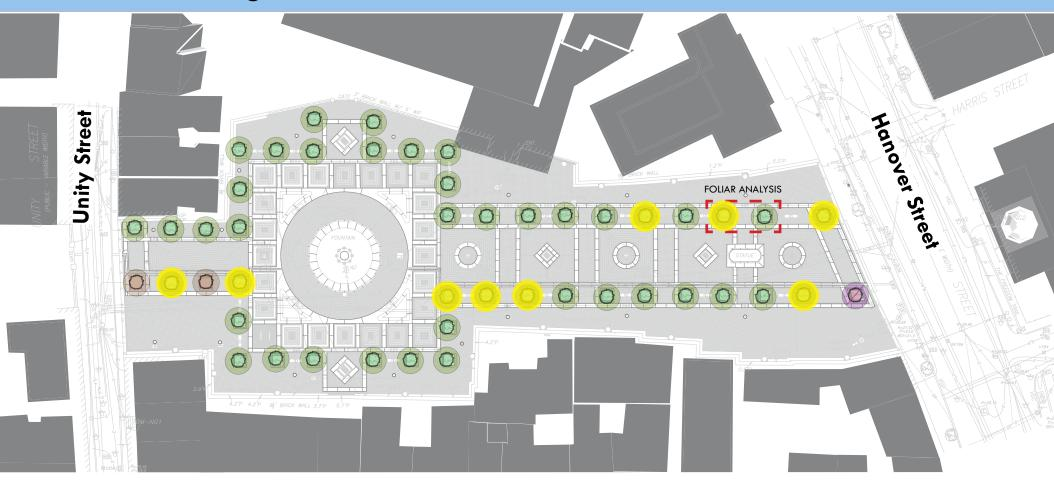
Site Analysis. Amenities







Site Analysis Tree Analysis



Legend

Existing tree with salt stress



(9)

Existing tree to pruned



(44)

Existing tree to remove and replace



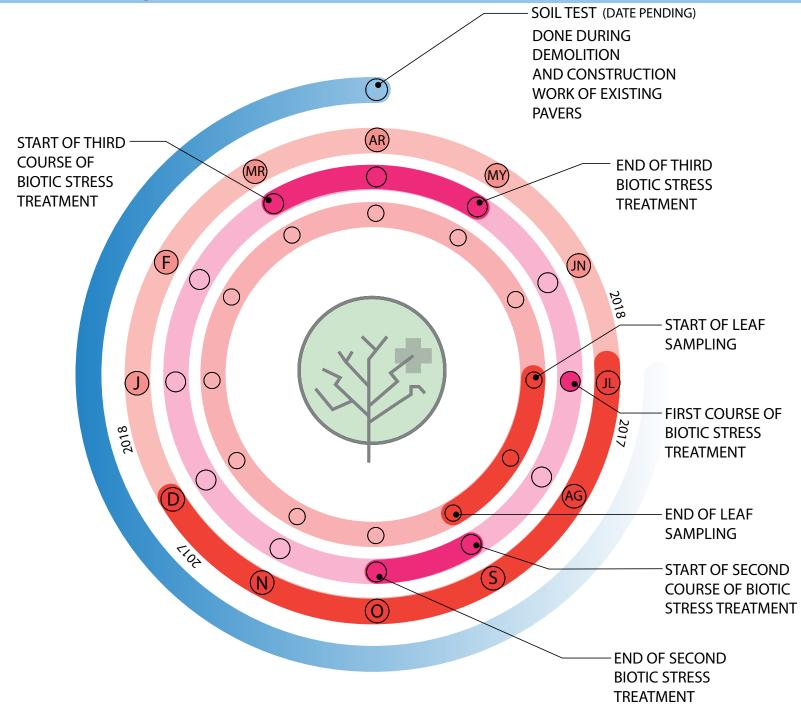
(1)

New 5" caliper linden



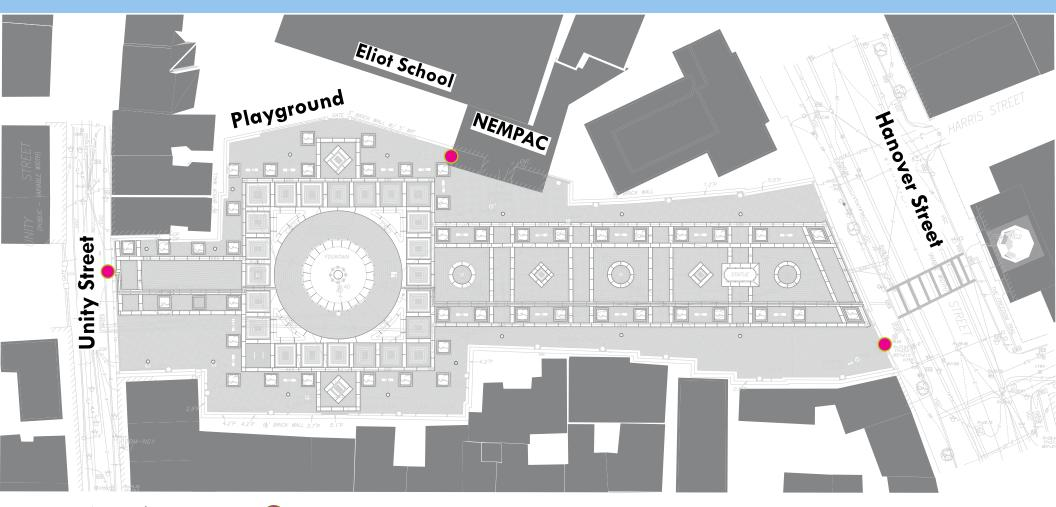
(2)

Site Analysis
Tree Analysis



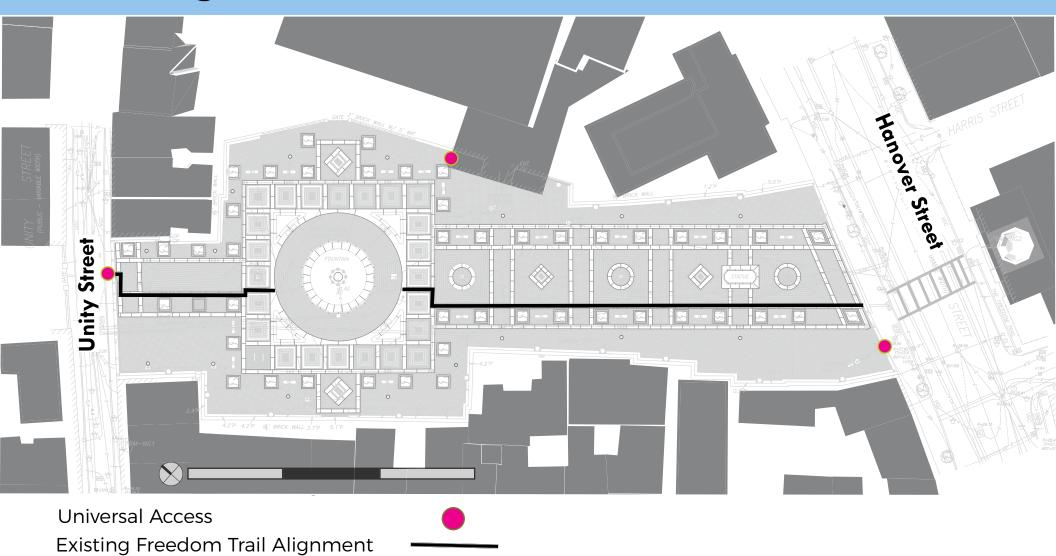


Site Analysis Universal Access



Universal Access

Site Analysis **Existing Freedom Trail**

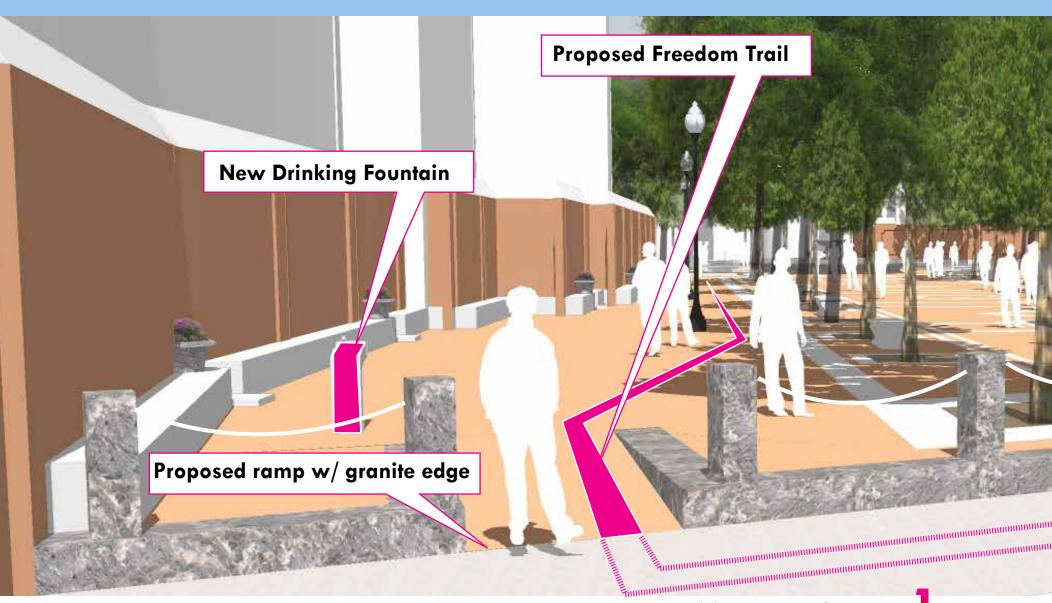


Site Analysis Universal Access




Hanover Street

Universal Access



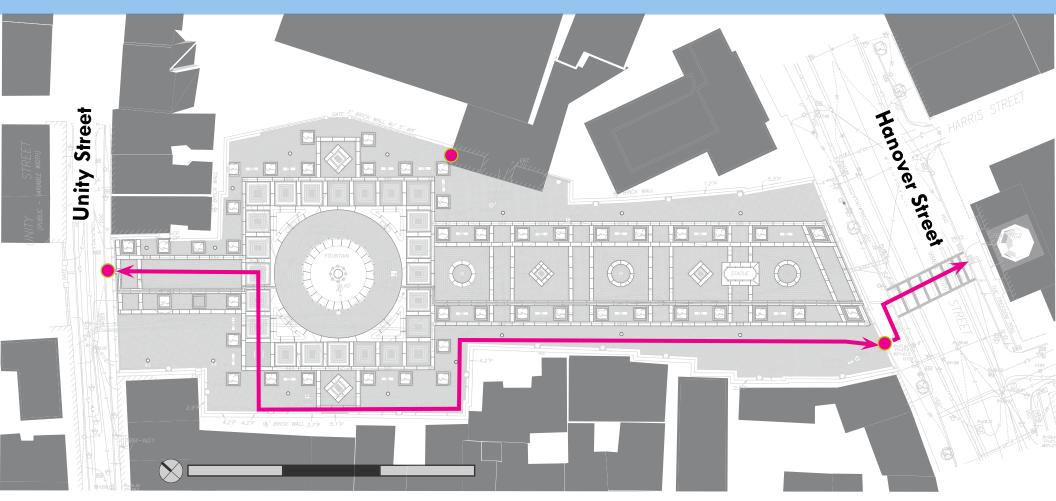
Design Development: Hanover Street
Improvements to Paul Revere Mall

Universal Access



Design Development: Hanover Street 2
Improvements to Paul Revere Mall

Proposed Freedom Trail




Legend

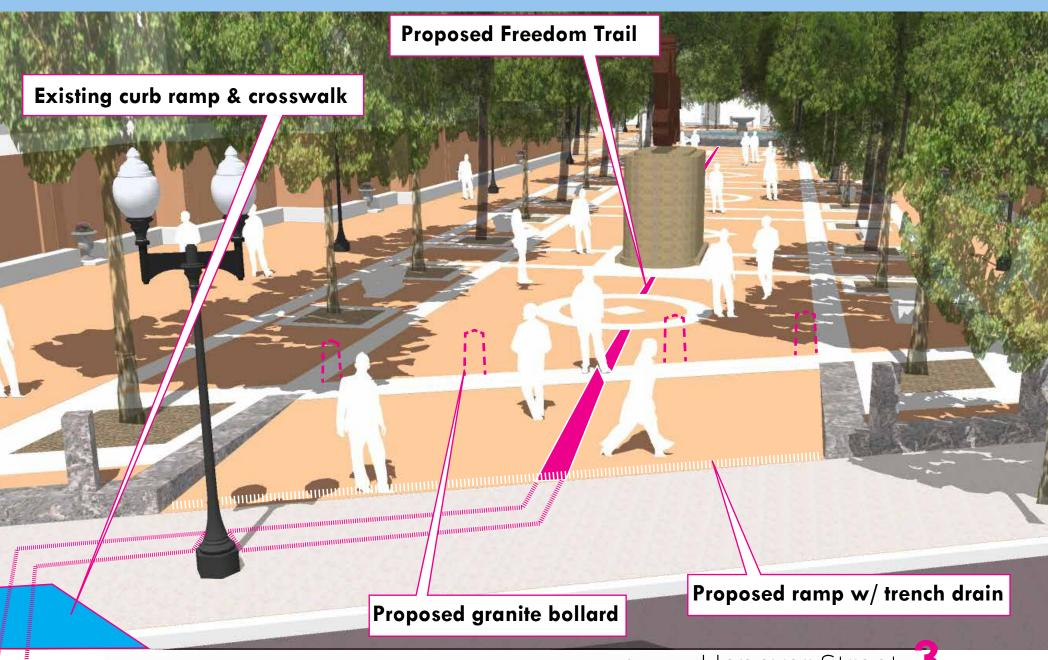
Potential Freedom Trail Alignment Universal Access



Site Analysis Universal Access



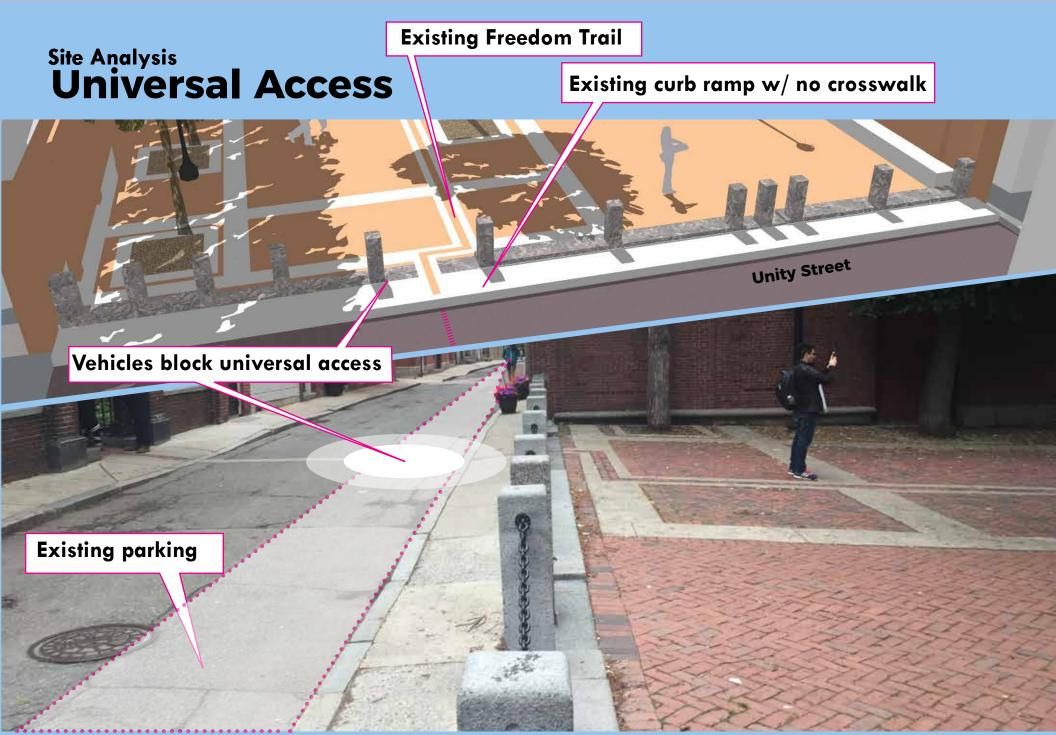
Hanover Street



Design Development: Hanover Street 3 Improvements to Paul Revere Mall

Site Analysis Proposed Freedom Trail



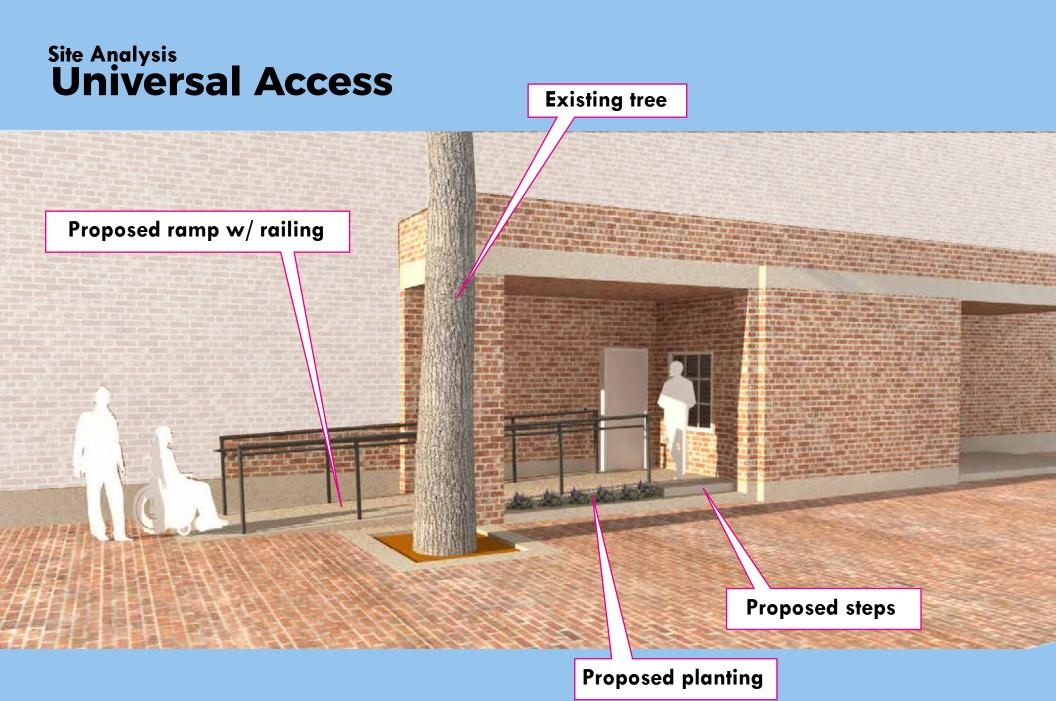


Unity Street

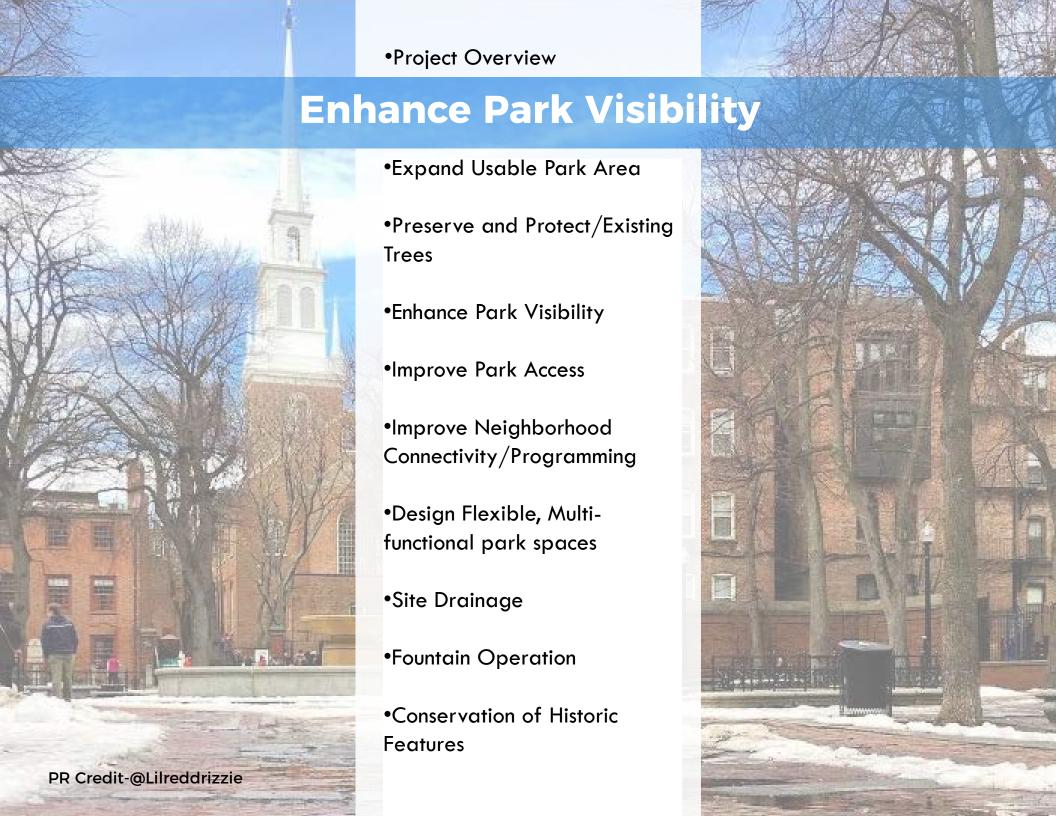
Site Analysis Universal Access





Unity Street





NEMPAC Access











Project Overview

Design Flexible, Multi-functional Park Spaces



- •Expand Usable Park Area
- •Improve Universal Access
- Preserve and Protect/ExistingTrees
- Enhance Park Visibility
- •Improve Park Access
- •Improve Neighborhood Connectivity/Programming
- Site Drainage
- Fountain Operation
- Conservation of Historic Features



Site Analysis Holiday Tree Location



Legend

Potential Seasonal Tree Location



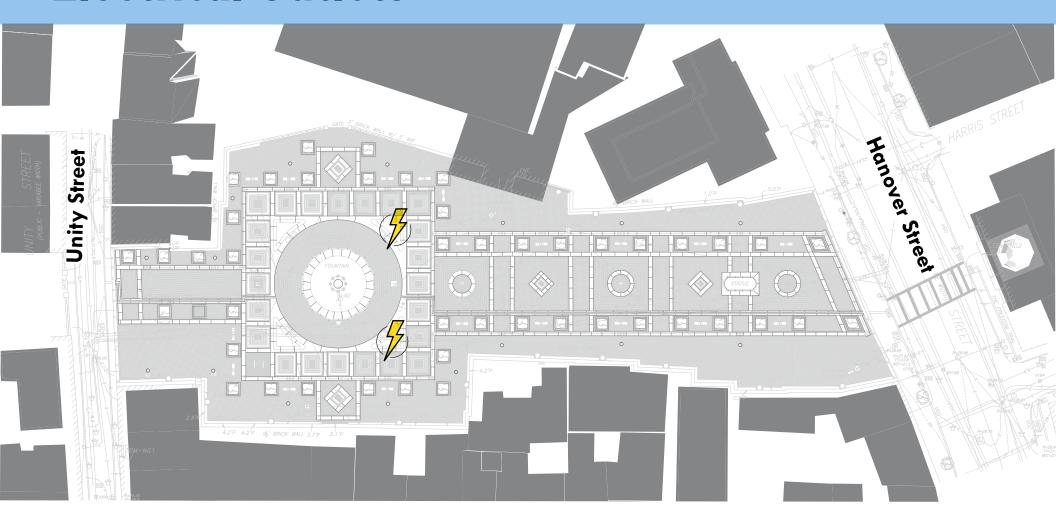
Existing Seasonal Tree Location



Existing Catch Basin



Site Analysis Electrical Outlets

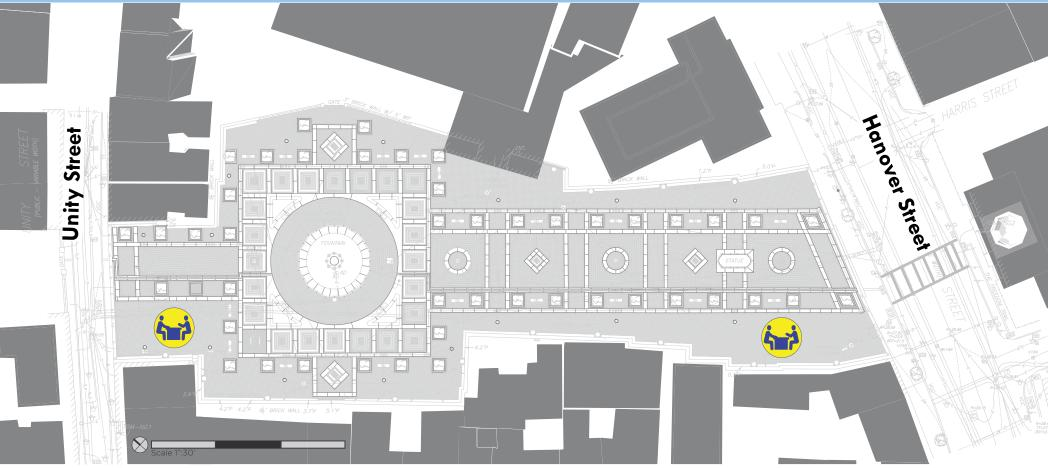


Legend

Potential electrical outlet location



Site Analysis Potential Seating Location




Legend



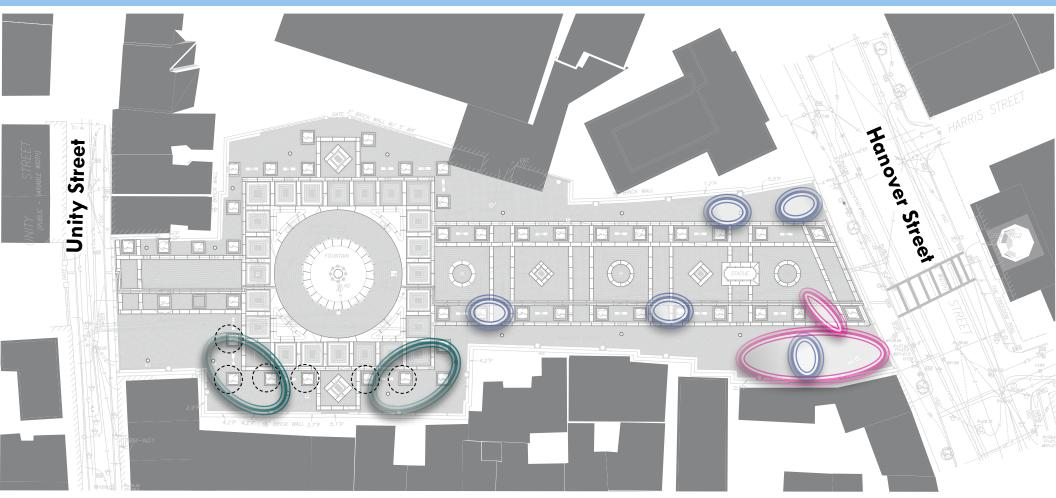
Site Analysis Seating



Site Analysis Potential Seating



Site Analysis Potential Vendor Location



Legend

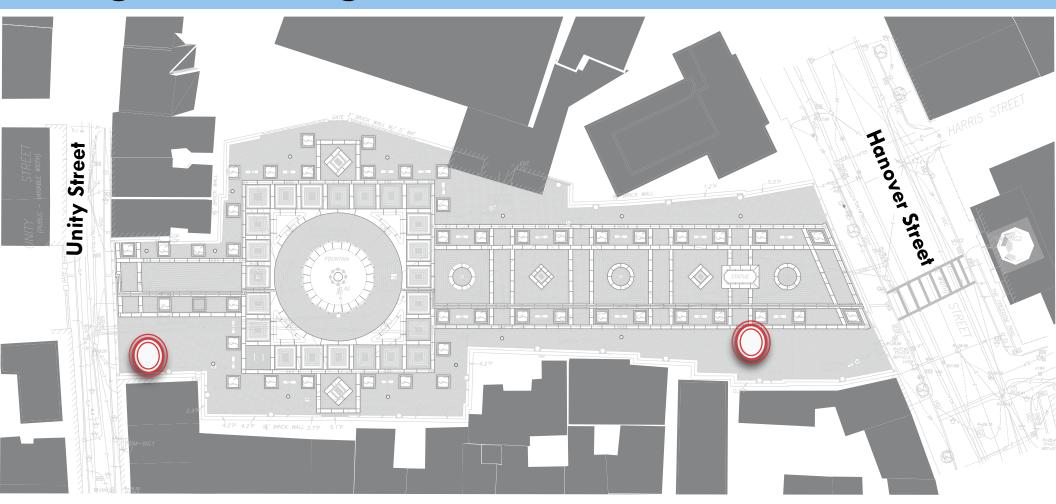
Existing Busker locations

Existing Vendor locations

Potential Vendor locations



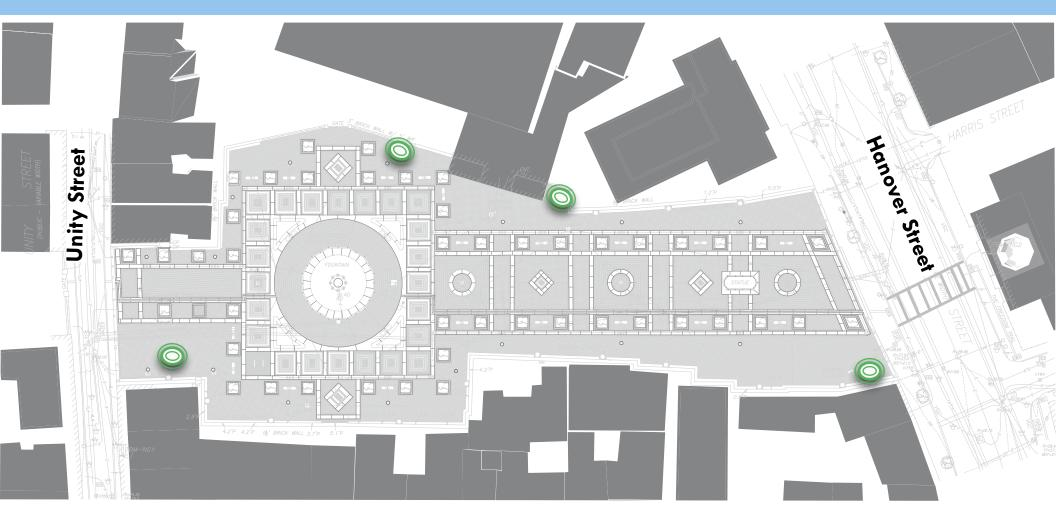
Site Analysis Dog Waste Bag Locations



Legend

Potential Dog Waste Bag Location

Site Analysis Bike Rack Locations




Legend

Potential Bike Rack Location






Site Analysis Fountain












Site Analysis Fountain





Project Overview

Site Drainage

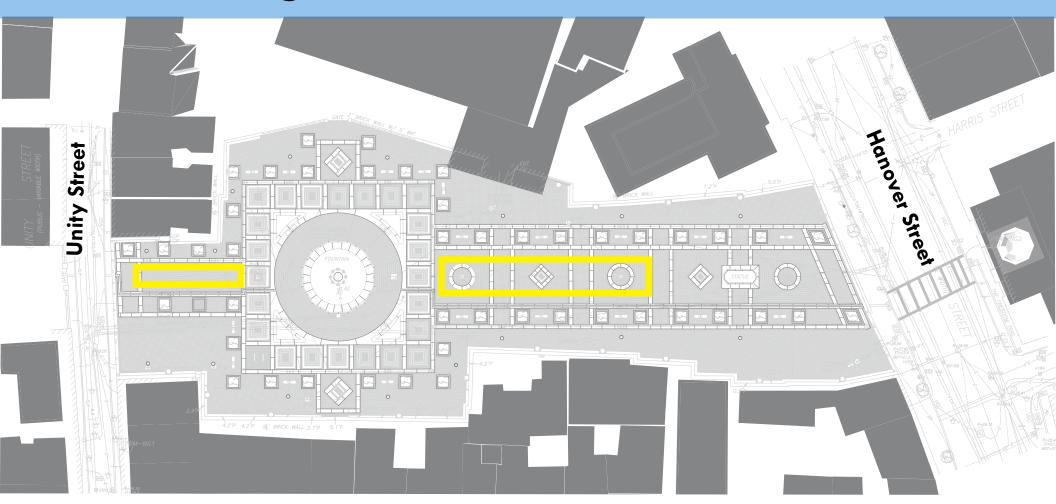
- •Expand Usable Park Area
- •Improve Universal Access
- Preserve and Protect/ExistingTrees
- Enhance Park Visibility
- •Improve Park Access
- Improve NeighborhoodConnectivity/Programming
- Fountain Operation
- Design Flexible, Multifunctional park spaces
- Conservation of Historic Features



Site Analysis Site Drainage



Site Analysis Site Drainage



Legend

Potential Infiltration Areas


Site Analysis Site Drainage



Cultec Stormwater System



Site Analysis. Amenities



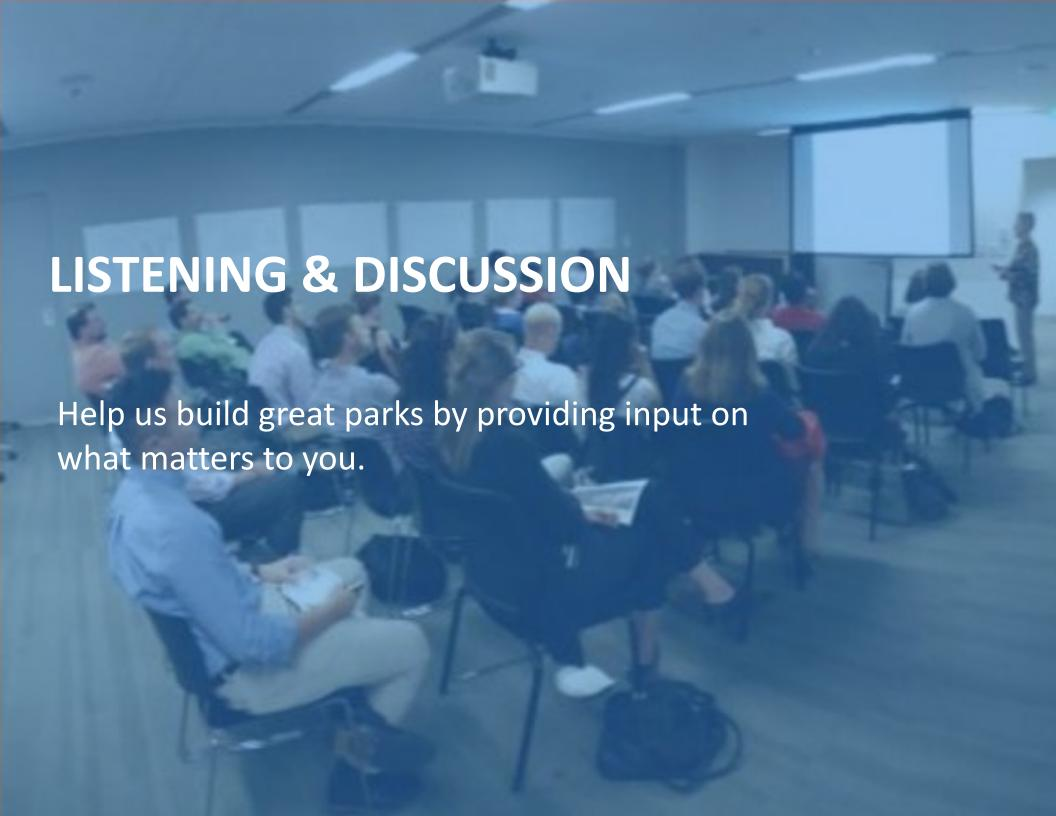


Site Analysis
Amenities











Allison Perlman, Project Manager Allison.Perlman@boston.gov or 617-961-3035

Marchelle Jacques-Yarde, Outreach Coordinator, External Affairs marchelle.jacques-yarde@boston.gov or 617-961-3006

ONS representative, Office of Neighborhood Services
Maria.Lanza@boston.gov or 617-635-4987
For questions, maintenance requests or concerns regarding any of our parks contact 311