

#### **DOWNER PARK**

Community Meeting #1 – January 25, 2017





## Agenda

- Project Overview Boston Parks and Recreation
  - Project Team & Partners
  - Budget / Schedule
  - Project Goals
- Site Analysis of Existing Conditions Ground
- Explore Project Ideas & Possibilities Ground
- Discussion Everyone





#### Capital Improvement Project Team



Michele Folts, Project Manager



Shauna Gillies-Smith, Landscape Architect





#### City Department Project Partners

**Councilor Baker** City Councilor

**Captain Connolly** Police Commander District C-11

Flavio Daveiga Neighborhood Liaison

Mayor's Office of Neighborhood Services

**Zach Wassmouth** Principal Civil Engineer

**Public Works Department** 







## Project Budget & Schedule

#### **Project Budget**

Construction - \$910,000

#### **Schedule**

+ January 25, 2017 Community Meeting #1

+ Spring 2017 Community Meeting #2 & #3

+ Summer 2017 Construction Starts

+ Spring 2018 Construction Completed





#### **Community Process**







#### **Project Goals**

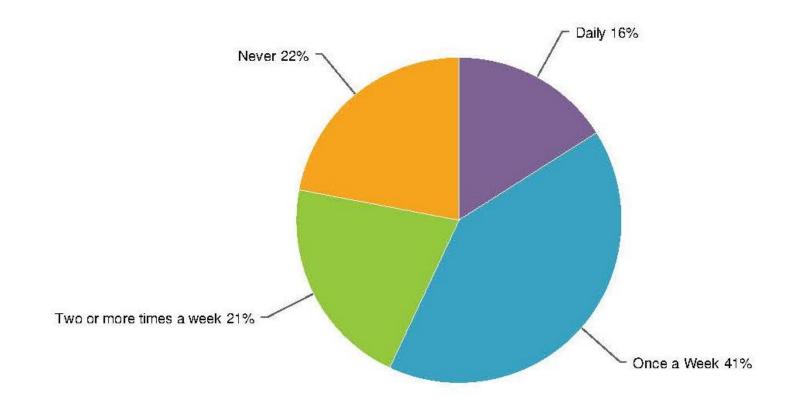
- Preserve & Protect Existing Trees
- Expand Usable Park Area
- Improve Universal Access
- Enhance Park Visibility
- Improve Park Access
- Preserve & Enhance existing active Recreation Spaces
- Design Flexible, Multi-functional park spaces





## Project Kick off Survey

1. How often do you visit Downer Avenue Park?



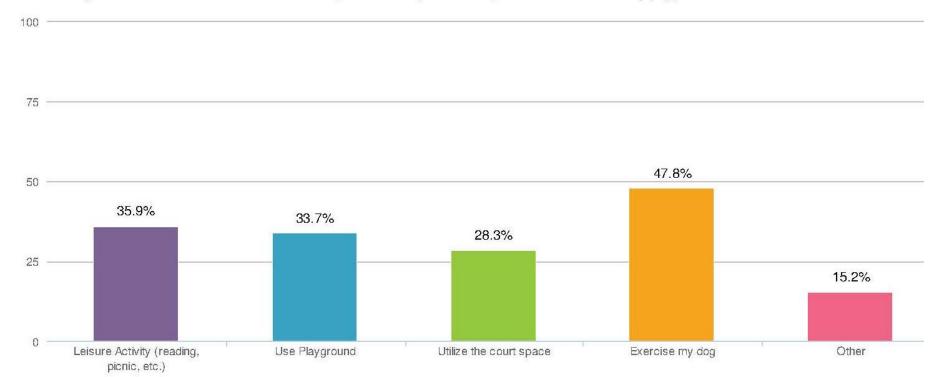
Approx. 100 responses





## Project Kick off Survey

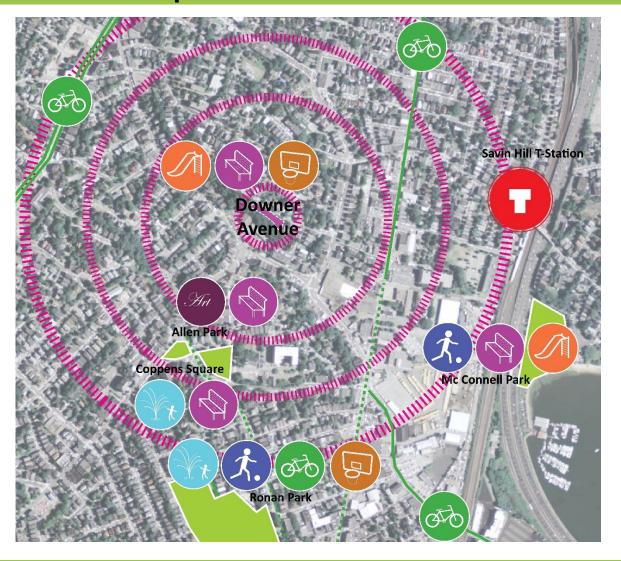
2. When you visit Downer Avenue Park, what do you do? (Select ALL that apply)







## Context plan: What is around?





**PLAYGROUND** 



**SEATING AREA** 



**ATHLETIC** 



**BASKETBALL COURT** 



WATER FEATURE



BIKE PATH/CIRCUIT



**COMMUNITY ART** 





#### Project Site: Proximity to Residential Areas



5 min walking Commercial Street Residential Street









#### **Project Site: Existing conditions**







#### Site Analysis—Existing Landscape



Large Amount of Green Open Space







#### **DOWNER PARK**

ground



## Site Analysis – Existing Play Areas

#### **Basketball Court**









**Well used Equipment** 

#### **DOWNER PARK**

ground



#### Site Analysis—Site Edges

**Existing Stone Wall** 



**Clearly Defined Park Entrance** 









**Wooded Lot** 

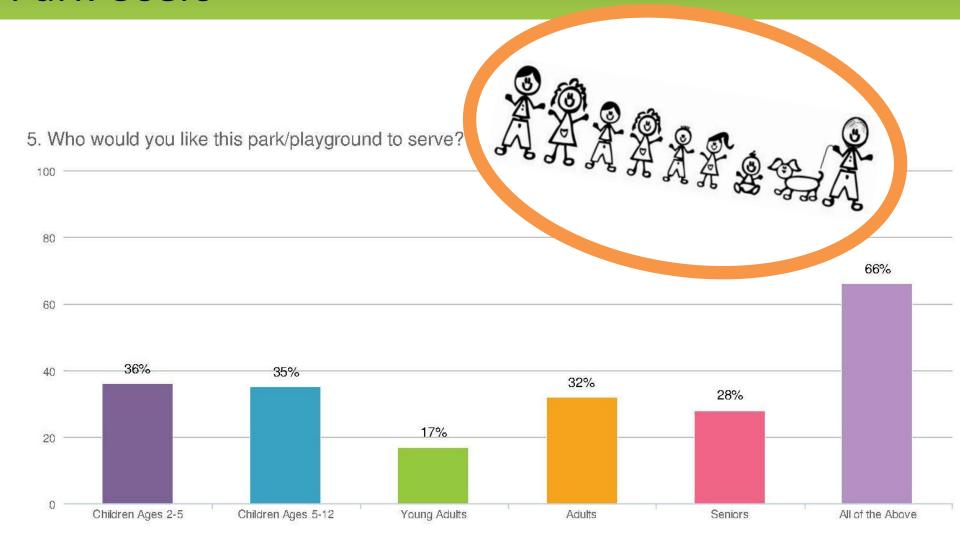


Connection to Hancock St.





#### Park Users







#### **Project Goals and Aspirations**

#### WHAT WE HEARD FROM THE COMMUNITY SURVEY:

#### **IDEAS**

- Improve play equipment
  - Improve safety
- Improve lighting and visibility
- Improve green feeling and seating areas
  - Add social and fitness spaces
    - Add dog park
      - Other







# **Exploring Ideas - PLAY EQUIPMENT**









# **Exploring Ideas - ACTIVITIES**



MORE ACTIVITITES



**PROGRAMMING** 

**ARTISTIC FURNITURES** 







# **Exploring Ideas - LIGHTING**



#### **DOWNER PARK**

Community Meeting #1 – January 25, 2017





# Exploring Ideas - GREEN FEELING



TREES IMPROVEMENTS



**GREEN CIRCUIT** 





**VIEW POINT** 



Community Meeting #1 – January 25, 2017





# Exploring Ideas - SOCIAL/FITNESS ACTIVITIES









# Exploring Ideas - DOG PARK

#### DOG FRIENDLY AREA





## **DOWNER PARK**

Community Meeting #1 – January 25, 2017





#### Discussion/Input

# DISCUSSION





#### Favorite things about Downer Park





## **DOWNER PARK**

ground



children







Online Survey: http://www.surveygizmo.com/s3/3241581/Downer-Avenue-Improvements





# THANK YOU!

#### Next Community Meeting – Coming Soon!

Should you have any additional questions, comments, or concerns regarding the Capital improvement project and/or process, please contact:

Michele Folts - Project Manager Design & Construction Unit 617-961-3025 Michele.folts@boston.gov

For questions comments or concerns that are *non-design* related or if you have interest in starting a friends group, please contact:

Marchelle Jacques-Yarde - Outreach Coordinator/Park Partners Manager 617.961.3006

Marchelle. Jacques-Yarde@boston.gov



