DOIT PORTAL #: EXT 2264 BSL APPROVAL ON FILE

EXTENET ID: NE-MA-BACKBAY-00101 - (BB_01)

LATITUDE / LONGITUDE: 42.350460 / -71.086401

SITE ADDRESS: BESIDE 362 MARLBOROUGH ST.

CITY, STATE, ZIP: BOSTON, MA 02115

NOTE:

GENERAL CONTRACTOR IS REQUIRED TO CROSS CHECK COORDINATES, EXHIBIT PHOTO, AERIAL PHOTO AND SITE PLAN TO ENSURE PROPER POLE LOCATION PRIOR TO BREAKING GROUND, CONCERNS OR QUESTIONS SHOULD BE IMMEDIATELY DIRECTED TO ASSIGNED EXTENET PROJECT MANAGER.

CALL BEFORE YOU DIG
UNDERGROUND SERVICE ALERT
72 HOURS NOTICE REQUIRED.
ENTER 1-888-DIG-SAFE

GENERAL NOTES

THE FACILITY IS UNMANNED AND NOT FOR HUMAN HABITATION, A TECHNICHIAN WILL VISIT THE SITE AS REQUIRED FOR ROUTINE MAINTENANCE. THE PROJECT WILL NOT RESULT IN ANY SIGNIFICANT DISTURBANCE OR EFFECT ON DRAINAGE; NO SANITARY SEWER SERVICE, POTABLE WATER OR TRASH DISPOSAL IS REQUIRED AND NO COMMERCIAL SIGNAGE.

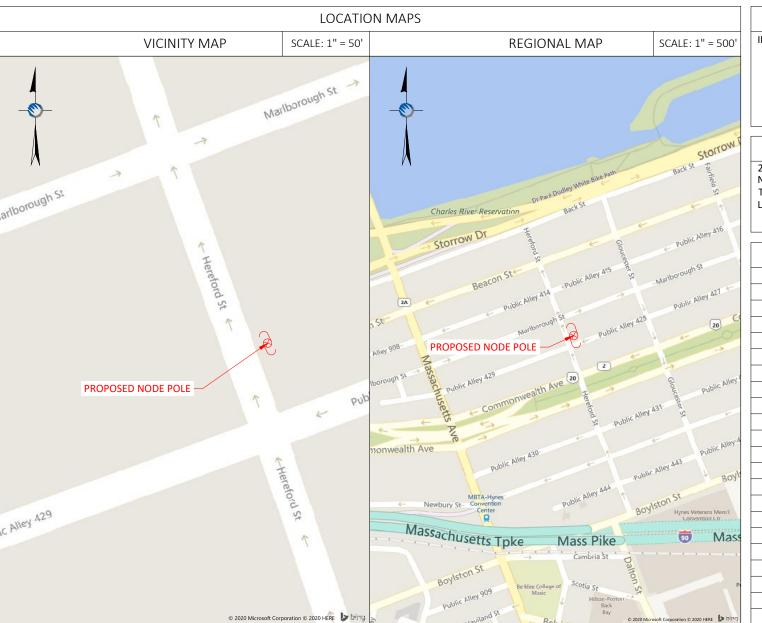
SITE INFORMATION	
EXTENET NODE ID:	NE-MA-BACKBAY-00101
LATITUDE:	42.350460
LONGITUDE:	-71.086401
SITE ADDRESS:	32 HEREFORD ST
CITY, STATE ZIP:	BOSTON, MA 02115
COUNTY:	SUFFOLK
JURISDICTION:	BOSTON
PROPERTY OWNER:	PUBLIC RIGHT-OF-WAY
APPLICANT:	EXTENET SYSTEMS 3030 WARRENVILLE RD LISLE, IL 60532 (630) 505-3800

PROJECT MANAGER

JEREMY WEBER 3030 WARRENVILLE RD SUITE 340 LISLE, IL 60532 NOC: (866) 892-5327

DO NOT SCALE DRAWINGS

CONTRACTORS SHALL VERIFY ALL PLANS, (EX.) DIMENSIONS & FIELD CONDITIONS ON THE JOB SITE & SHALL IMMEDIATELY NOTIFY THE ARCHITECT / ENGINEER IN WRITING OF ANY DISCREPANCIES BEFORE PROCEEDING WITH THE WORK OR BE RESPONSIBLE FOR SAME.



PROJECT DESCRIPTION

INVOLVING INSTALLMENT:

THESE PLANS REPRESENT A PORTION OF A PROPOSED SMALL CELL BUILD INVOLVING THE INSTALLMENT OF AN ANTENNA AND RADIO EQUIPMENT ON AN EXISTING WOODEN UTILITY OR REPLACEMENT METAL STREETLIGHT POLE.

CODES

2019 INTERNATIONAL BUILDING CODE NATIONAL ELECTRIC SAFETY CODE TIA/EIA-222-G-2 OR LATEST EDITION LOCAL BUILDING / PLANNING CODE

DRAWING INDEX		
SHEET NO:	SHEET TITLE	
T-1	TITLE SHEET	
SP-1	SITE PLAN & EXHIBIT PHOTO	
EV-1	ELEVATION SIDE VIEW	
EV-2	ELEVATION REAR VIEW	
AT-1	ANTENNA DETAILS	
WD-1&2	WIRING DIAGRAM	
RS-1	RADIO SHROUD DETAILS	
GN-1	GENERAL NOTES	
GN-2	GENERAL NOTES	



PLANS PREPARED BY: -



- LOCATION

BOSTON, MA 02115
SUFFOLK COUNTY

PE STAMP AREA: -

- DRAWING NOTES:

ORIGINAL PLAN—
SCALE: AS NOTED

DRAWN BY: GL

PLAN ORIG. DATE: 02/23/23

REVISIONS:

REV DESCRIPTION BY DATE

O FINAL REVIEW GL 04/26/2

1 PER EXTENET REVIEW GL 05/03/2

SITE INFO:

LAT: 42.350460

LONG: -71.086401

EXTENET NODE ID:

NE-MA-BACKBAY-00101

SITE ADDRESS:

BESIDE 362 MARLBOROUGH ST.

SHEET TITLE:

TITLE SHEET

SHEET NUMBER: -

T-1

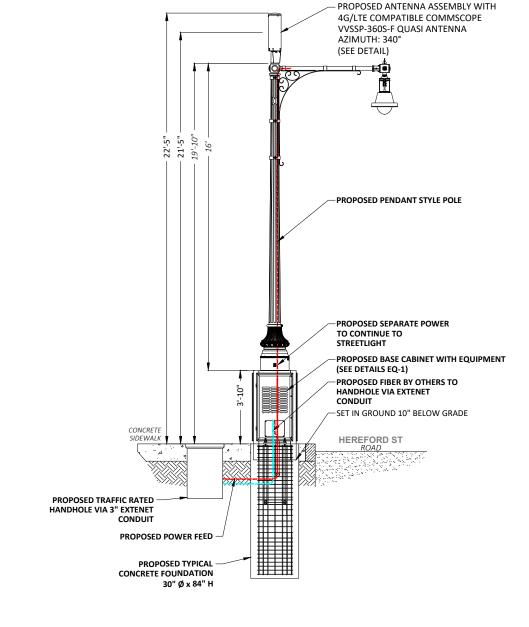


NOTE 1:

PROPOSED FIBER TO BE INSTALLED BY OTHERS.

PROPOSED EQUIPMENT TO BE PAINTED TO BLEND WITH POLE.

FCC MANDATED SIGNAGE TO BE ATTACHED TO POLE.



CONCRETE HEREFORD ST SIDEWALK ROAD

EXISTING PROFILE - SIDE VIEW
LOOKING SOLITHEAST ALONG WEST LOOKING SOUTHEAST ALONG HEREFORD ST

PROPOSED PROFILE - SIDE VIEW LOOKING SOUTHEAST ALONG HEREFORD ST

1"= 5 FEET

POLE ELEVATIONS SCALE: 1" = 5'

PLANS PREPARED FOR:

PLANS PREPARED BY:



www.piketelecom.org

BESIDE 362 MARLBOROUGH ST BOSTON, MA 02115 SUFFOLK COUNTY

PE STAMP AREA: -

DRAWING NOTES: •

ORIGINAL PLAN SCALE: AS NOTED DRAWN BY: PLAN ORIG. DATE: 02/23/23

REVISIONS: REV BY DATE DESCRIPTION 0 FINAL REVIEW GL 04/26/23 1 PER EXTENET REVIEW GL 05/03/23

LAT: 42.350460

LONG: -71.086401 EXTENET NODE ID:

NE-MA-BACKBAY-00101

SITE ADDRESS:


BESIDE 362 MARLBOROUGH ST.


SHEET TITLE:

POLE ELEVATIONS

SHEET NUMBER:

EV-1





PROPOSED PHOTOGRAPHIC SIMULATION





BESIDE 65 COMMONWEALTH AVE BOSTON, MA 02115 SUFFOLK COUNTY

PE STAMP AREA:

DRAWING NOTES:

AS NOTED PLAN ORIG. DATE:

REV DESCRIPTION
0 FINAL REVIEW PER EXTENET REVIEW GL 05/03/23

LONG: -71.086401

NE-MA-BACKBAY-00101

BESIDE 362 MARLBOROUGH ST.

SHEET TITLE:

PHOTOSIM

EXISTING PHOTOGRAPHIC VIEW

