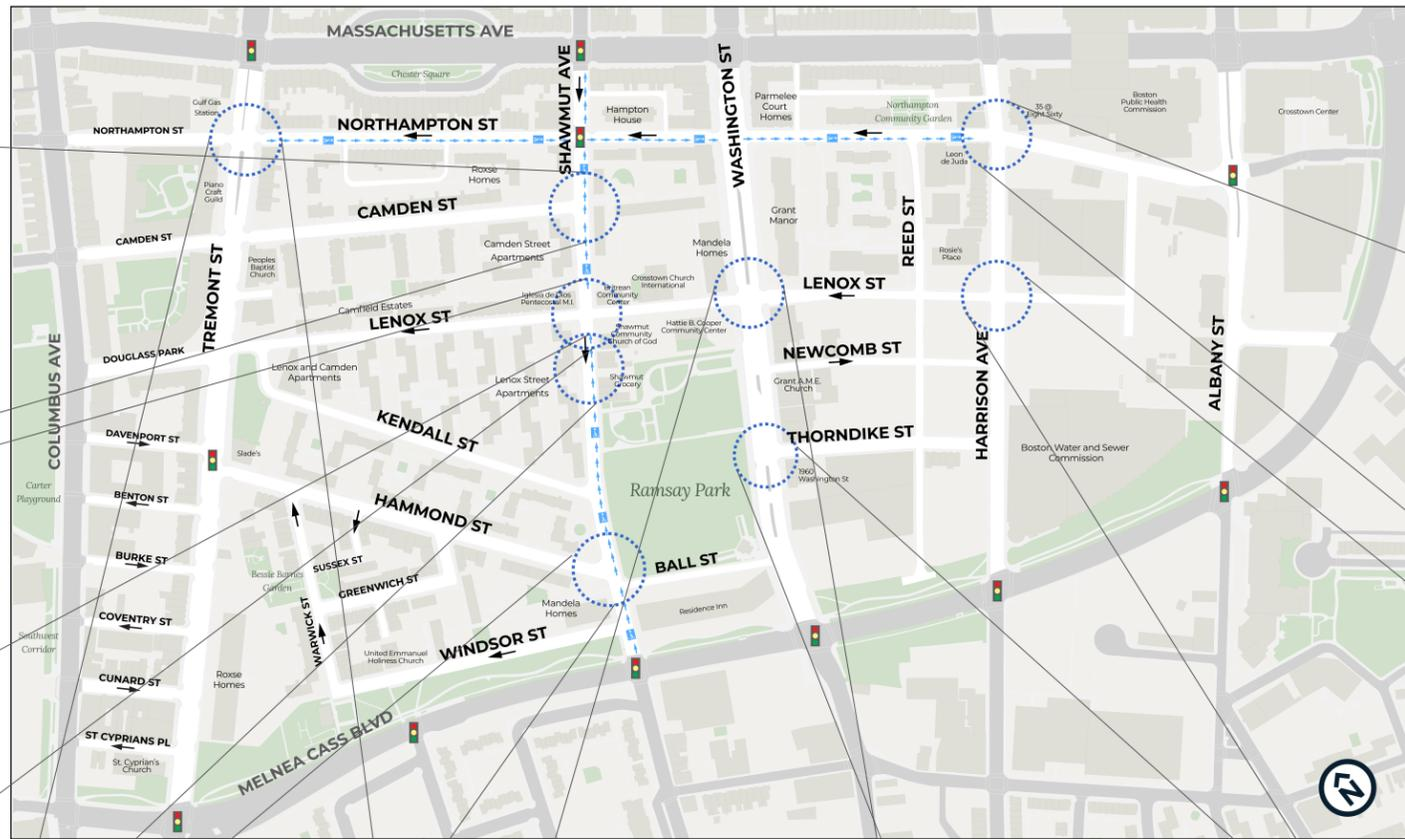
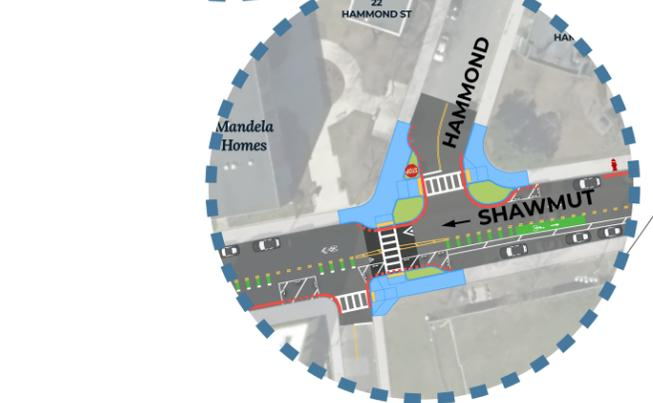
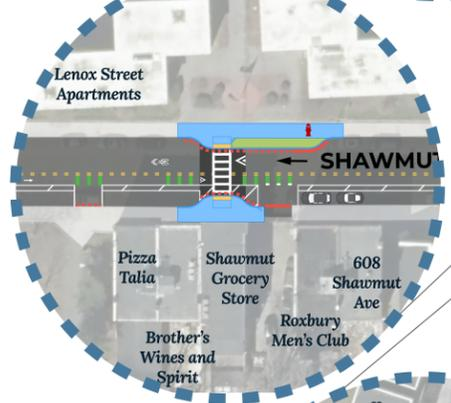
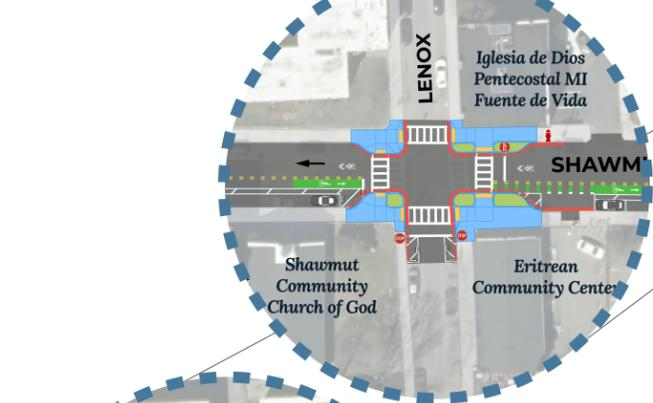


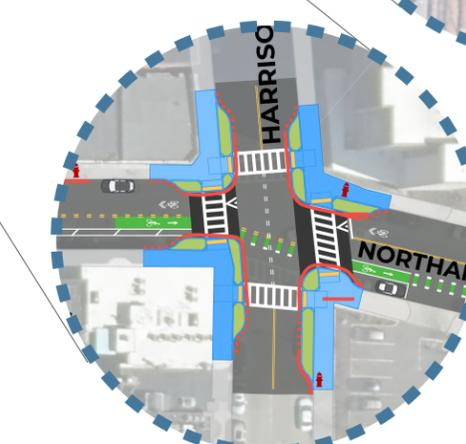
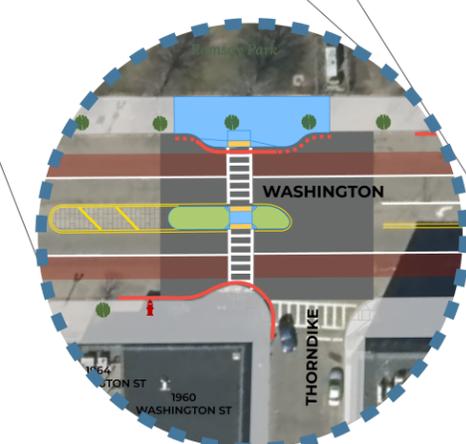
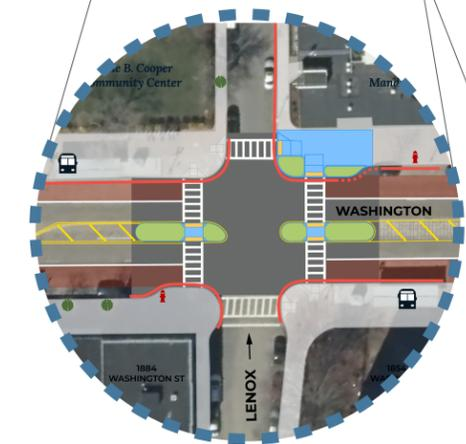
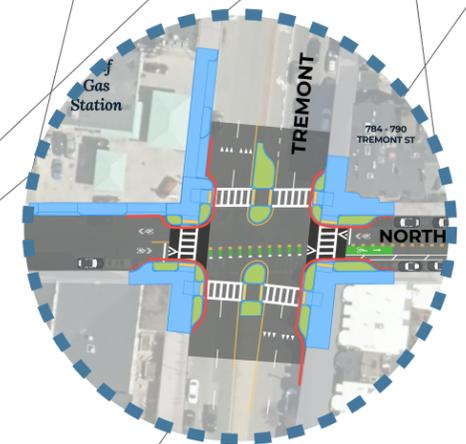
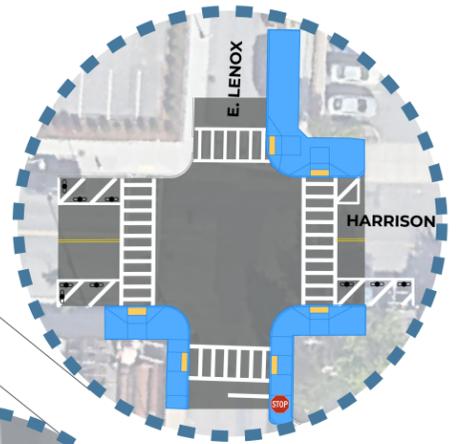
Here are final design plans for changes to the locations we've prioritized together.

Aquí están los planos de diseño final para los cambios en los lugares que hemos priorizado juntos.


Download all the plans
 Descargar todos los planos
boston.gov/lower-roxbury




- Study area street / Calle en el área de estudio
- Other street / Otra calle
- One-way street / Calle de sentido único
- Existing crosswalk / Cruce existente
- Proposed crosswalk / Nueva cruce
- New raised crosswalk / Nuevo cruce elevado
- Crossing islands and curb extensions / Isla de refugio peatonal y extensiones de bordillo
- New two-way travel for people biking, not driving (contraflow bike lanes) / Nueva calle para la circulación en doble sentido para ciclistas, no motoristas (carril bici en contrasentido)
- New green stormwater infrastructure / Nueva infraestructura de aguas pluviales
- Existing stop light / Alumbrado público y existente
- Existing parking restriction / Restricción de estacionamiento existente
- New parking restriction / Nueva restricción de estacionamiento



Types of changes / Tipos de cambios




Raised crosswalk
 El cruce peatonal elevado



Crossing island
 La isla divisoria




Curb extension
 Una extensión de la acera



Contraflow bike lanes
 La ciclovía de contraflujo



Clear corners
 Al despejar las esquinas



'T' intersection
 Intersección 'T'