

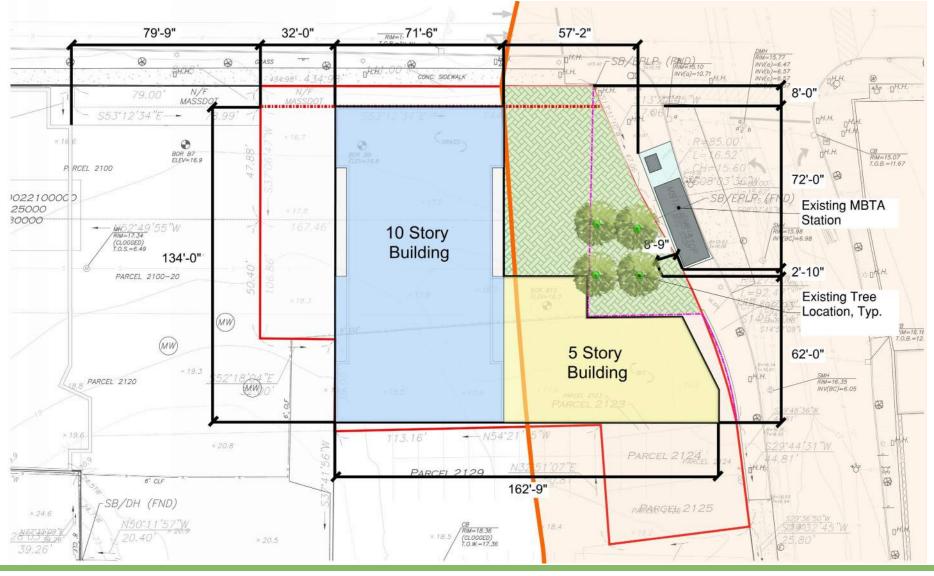
# **Boston Landmarks Commission**

June 28th, 2022



A new gateway plaza at the entry to Nubian Square (expands open space at MBTA bus stop)

Incorporates the 4 existing mature pear trees in a landscaped plaza with additional trees in the plaza and along Melnea Cass Boulevard & Wash. St. Respects the 60-foot height limit of the Eustis St. Landmarks District (see orange zone)

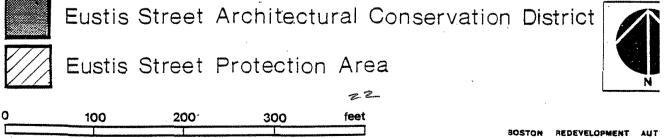


Parcel 10 Redevelopment 2085 Washington Street

EXISTING PROTECTION ZONE DIAGRAM







#### 2085 Washington Street Boston Landmarks Commission Presentation -



1. 96 units of mixed-income rental and homeownership housing units (down from 114) 2. A new gateway plaza at the entry to Nubian Square (expands open space at MBTA bus stop) 3. 91 parking spaces preserved for Tropical Foods and 2021 Washington St., per the 2013 agreement 4. Respects the 60-foot height limit of the Eustis St. Landmarks District 5. Incorporates the 4 existing mature pear trees in a landscaped plaza with additional trees in the plaza and along Melnea Cass Boulevard and Washington St.

sales space in live/work units for Roxbury artists 7. Activates the Melnea Cass Boulevard with community and resident activity space 8. Places the residential parking below ground, but above the ground water table





Parcel 10 Redevelopment 2085 Washington Street

#### **GROUND LEVEL SITE PLAN**

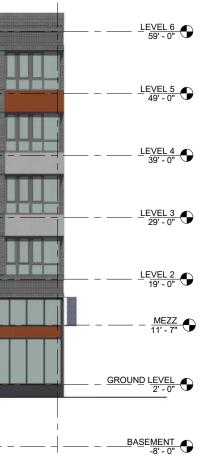
- 6. Activates the Washington Street frontage with exhibition and

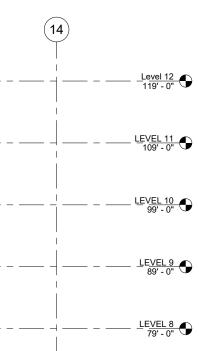




SOUTH BUILDING ELEVATION







LEVEL 7 69' - 0"



## **GROUND LEVEL SITE PLAN**







#### VIEW FROM MELNEA CASS BLVD





## VIEW FROM MELNEA CASS BLVD





#### VIEW FROM WASHINGTON ST

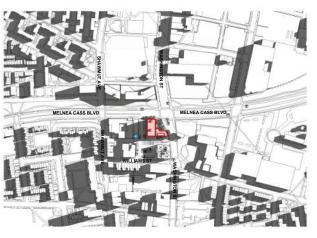


# SPRING

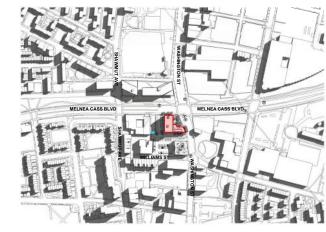
SUMMER

FALL

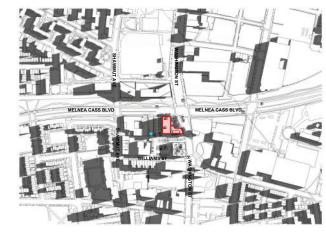
WINTER



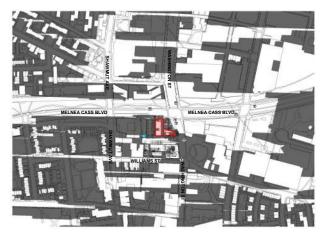
MARCH 21 - 9 AM



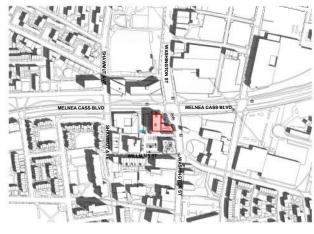
JUNE 21 - 9 AM



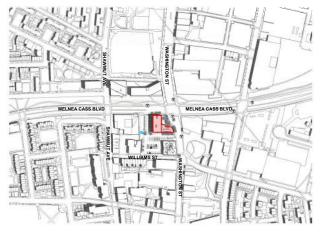
SEPTEMBER 21 - 9 AM



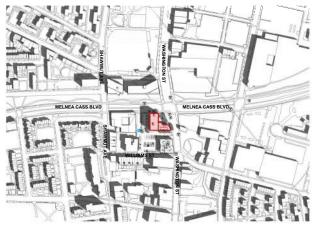
DECEMBER 21 - 9 AM



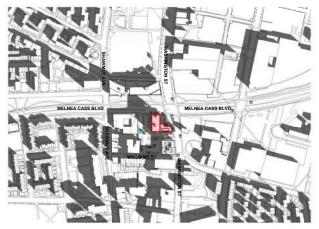
MARCH 21 - 12 PM



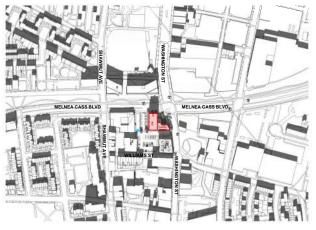
JUNE 21 - 12 PM



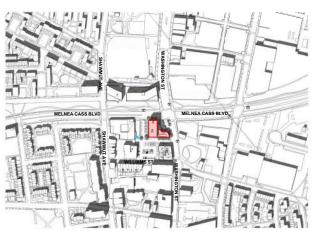
SEPTEMBER 21 - 12 PM



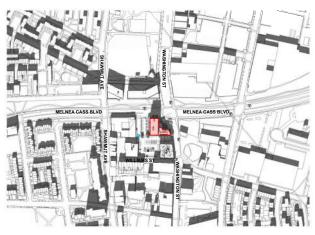
DECEMBER 21 - 12 PM



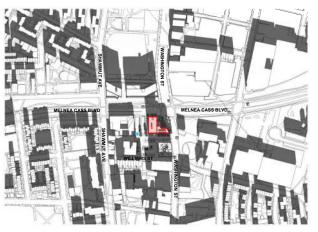
MARCH 21 - 3 PM



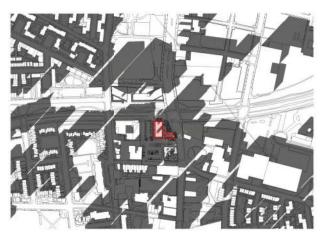
JUNE 21 - 3 PM



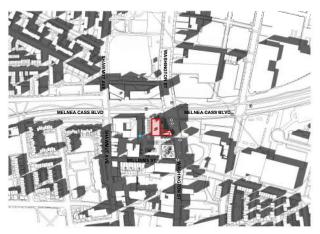
SEPTEMBER 21 - 3 PM



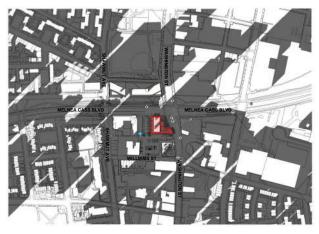
DECEMBER 21 - 3 PM



MARCH 21 - 6 PM



JUNE 21 - 6 PM



SEPTEMBER 21 - 6 PM

#### COMPILED SHADOW STUDY



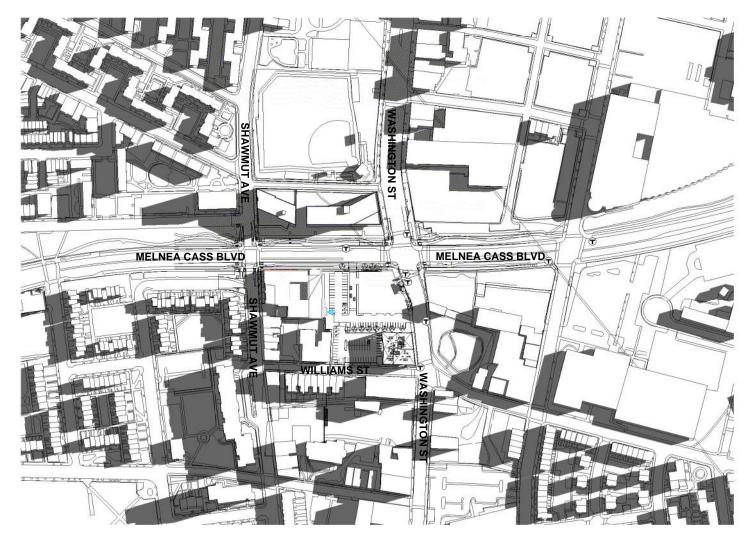
Proposed Building Location Tropical Foods Entrance
MBTA Transit Location

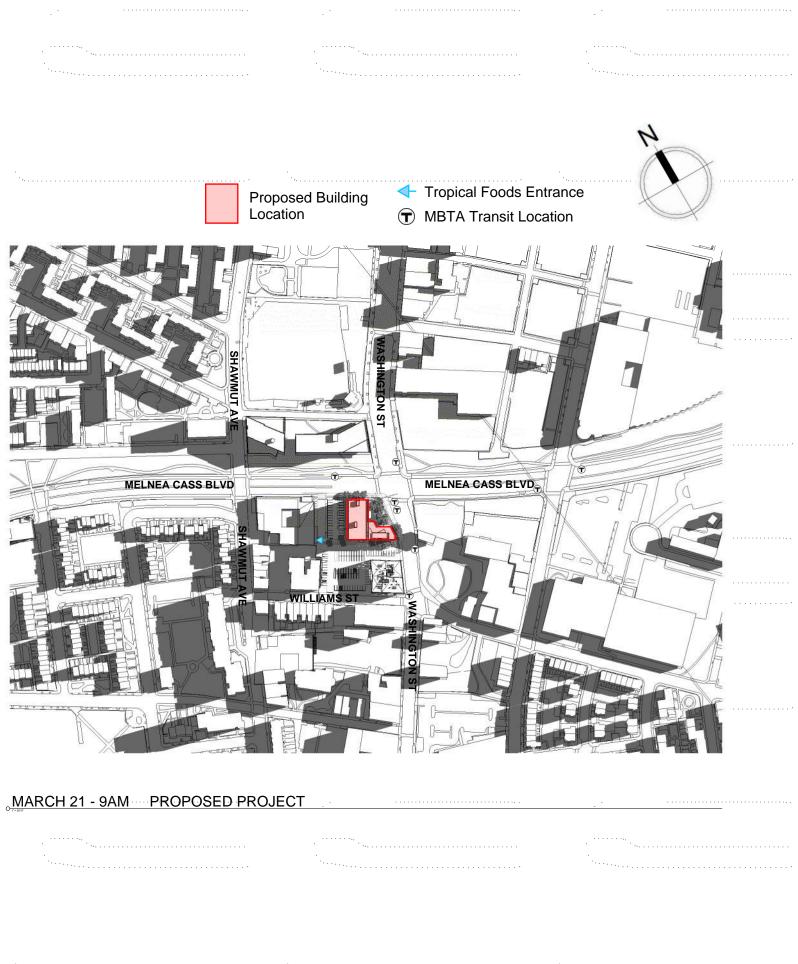






Azimuth: 112.7 ° Altitude: 23.45 °

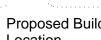




#### MARCH 21 - 9AM EXISTING CONDITIONS

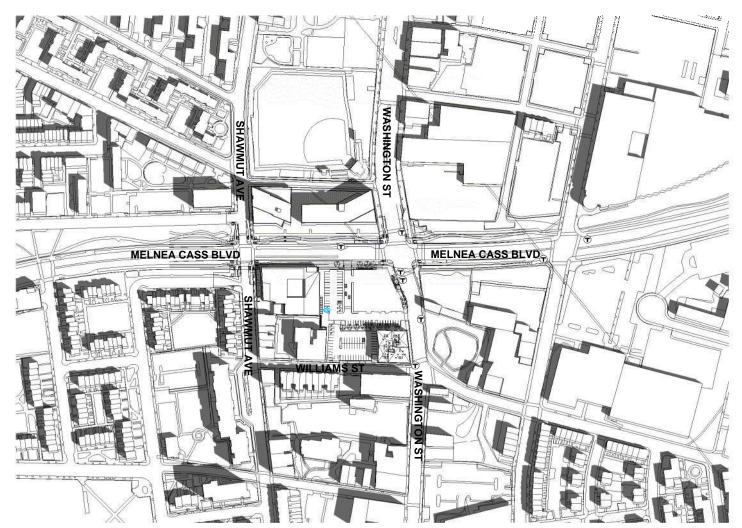
	•••		 												
n Der serveren				 											

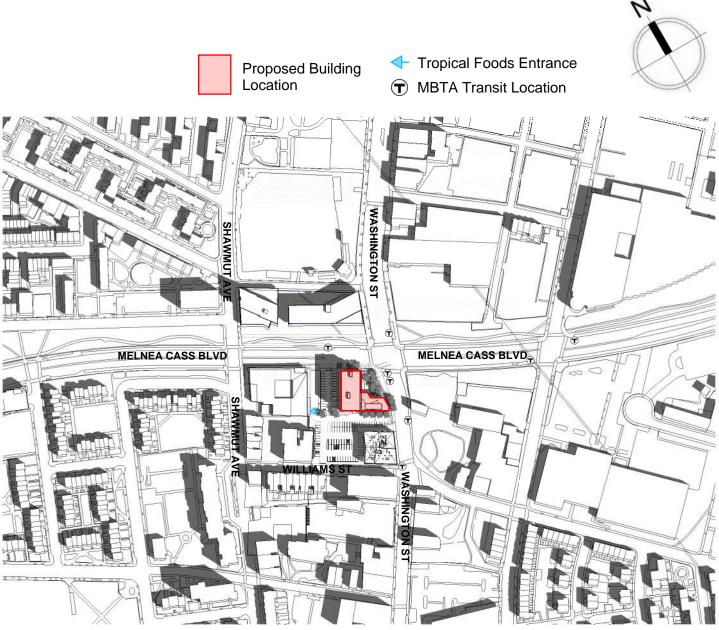
	·															
an Ann an Anna																



#### Figure 4.1-2. March 21 Shadows - 12:00 PM

Azimuth: 161.18 ° Altitude: 46.49 °



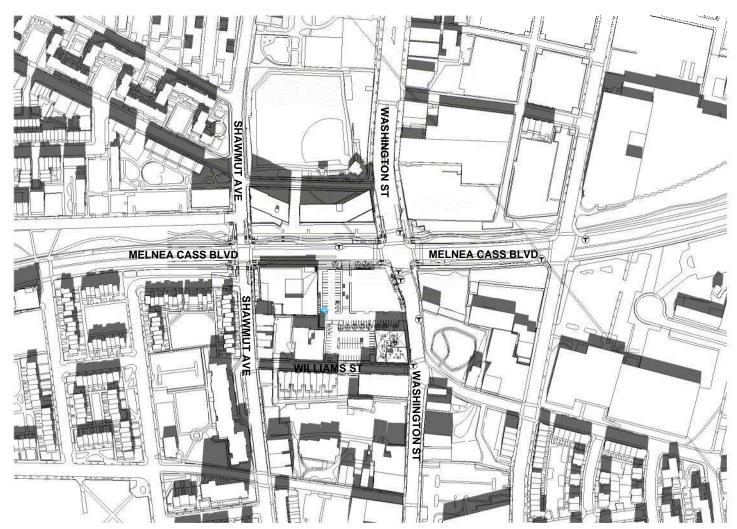


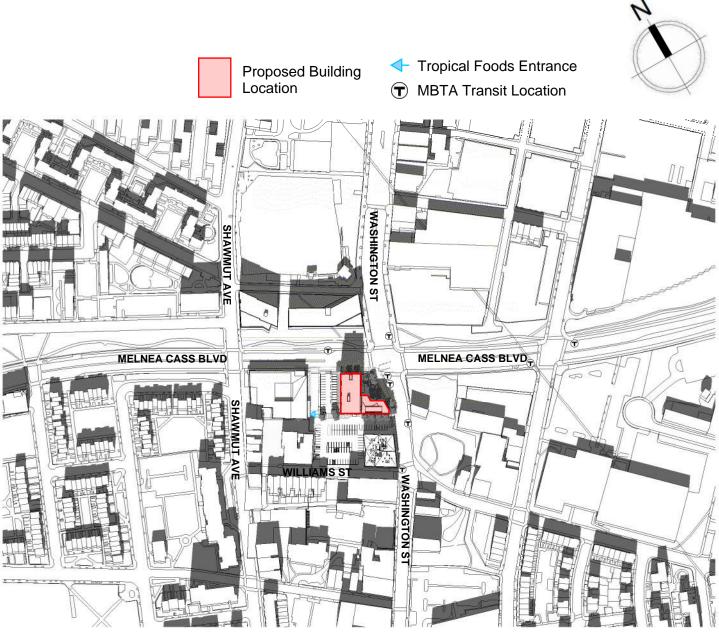
MARCH 21 - 12PM EXISTING CONDITIONS

MARCH 21 - 12PM PROPOSED PROJECT

#### Figure 4.1-3. March 21 Shadows - 3:00 PM

Azimuth: 223.33 ° Altitude: 39.11 °



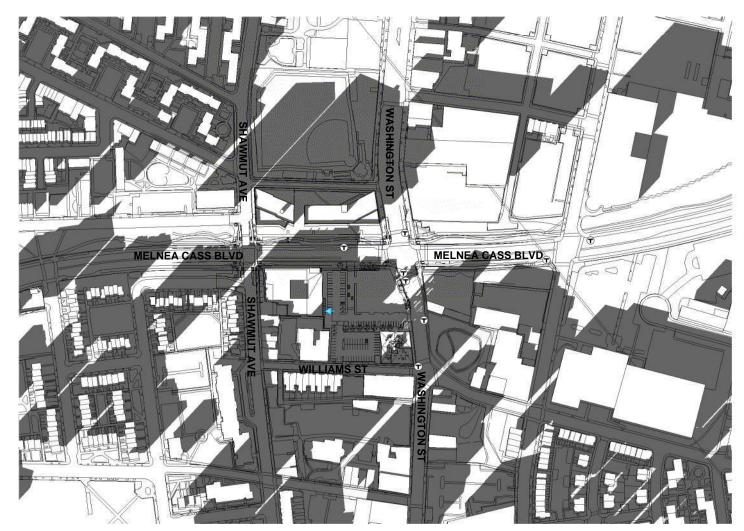


MARCH 21 - 3PM EXISTING CONDITIONS

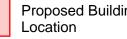
MARCH 21 - 3PM PROPOSED PROJECT

#### Figure 4.1-4. March 21 Shadows - 6:00 PM

Azimuth: 261.65 ° Altitude: 9.85 °



MARCH 21 - 6PM EXISTING CONDITIONS

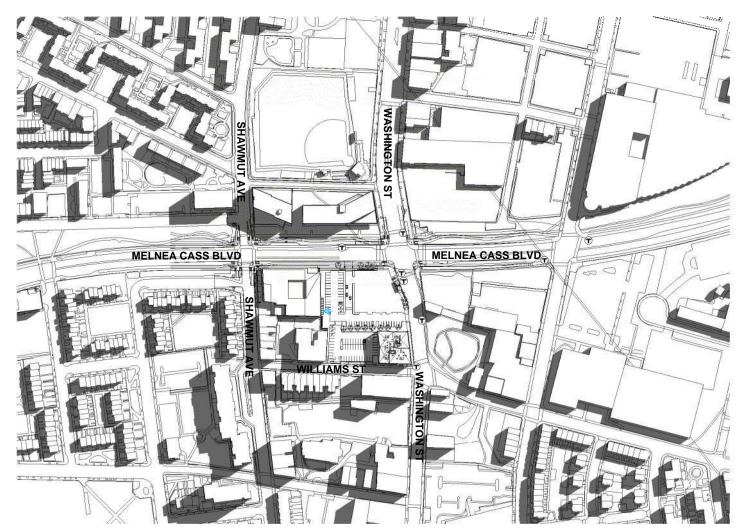


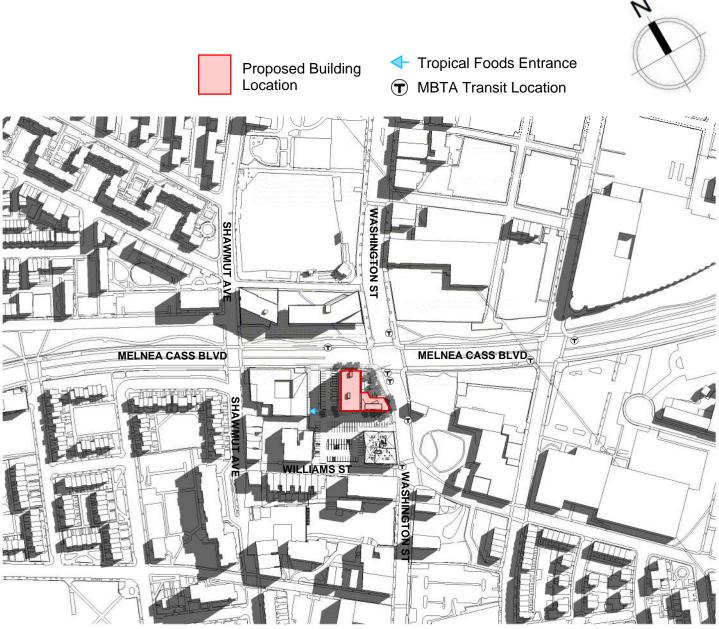


MARCH 21 - 6PM PROPOSED PROJECT

#### Figure 4.1-5. June 21 Shadows - 9:00 AM

Azimuth: 95.53 ° Altitude: 39.97 °



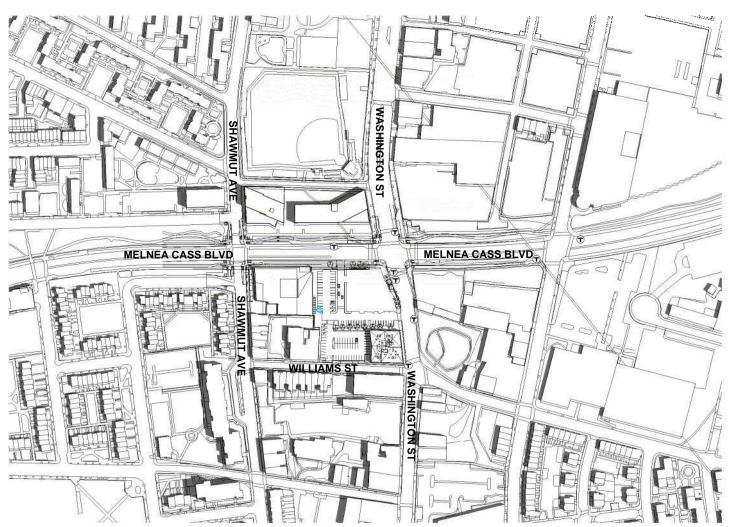


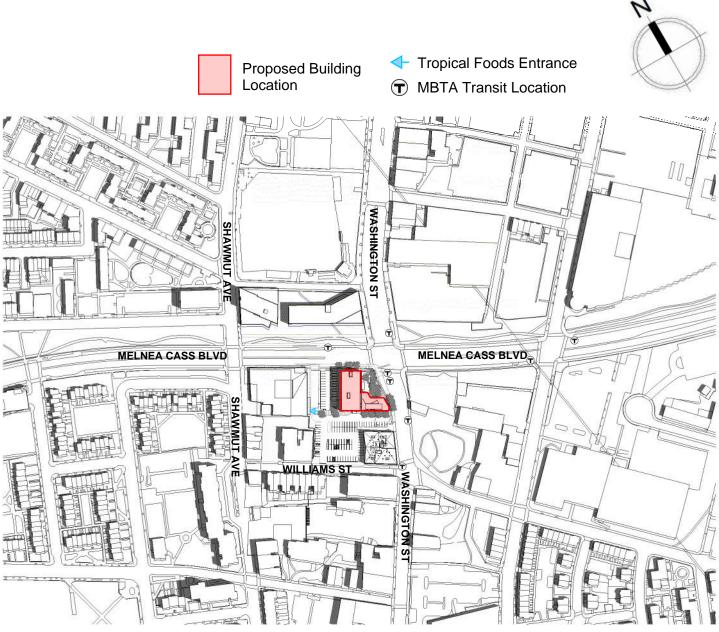
JUNE 21 - 9AM EXISTING CONDITIONS

JUNE 21 - 9AM PROPOSED PROJECT

#### Figure 4.1-6. June 21 Shadows - 12:00 PM

Azimuth: 149.58 ° Altitude: 68.81 °



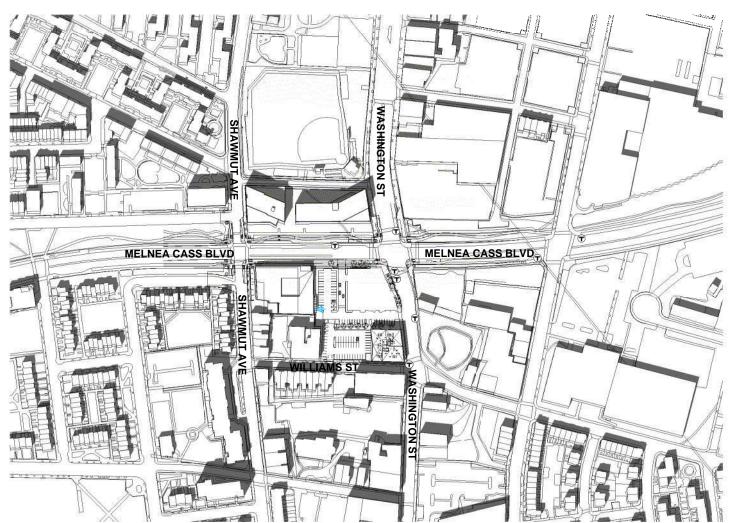


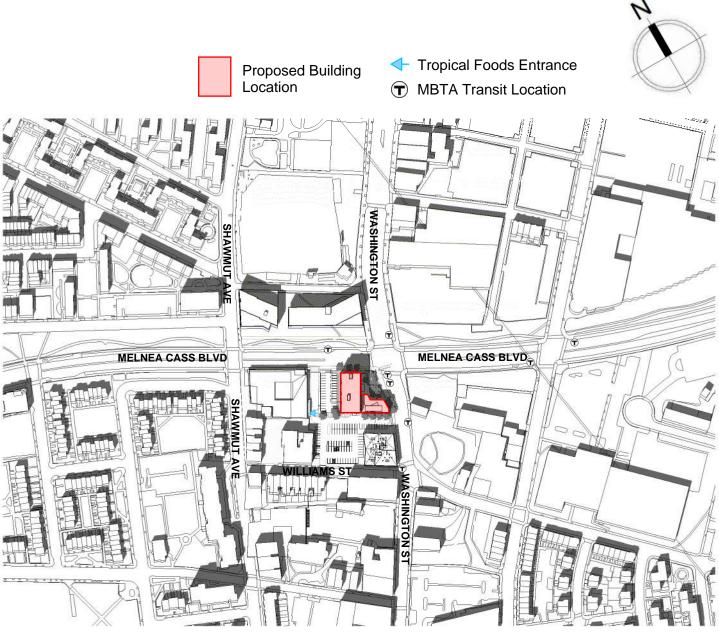
JUNE 21 - 12PM EXISTING CONDITIONS

JUNE 21 - 12PM PROPOSED PROJECT

#### Figure 4.1-7. June 21 Shadows - 3:00 PM

Azimuth: 246.36 ° Altitude: 56.46 °



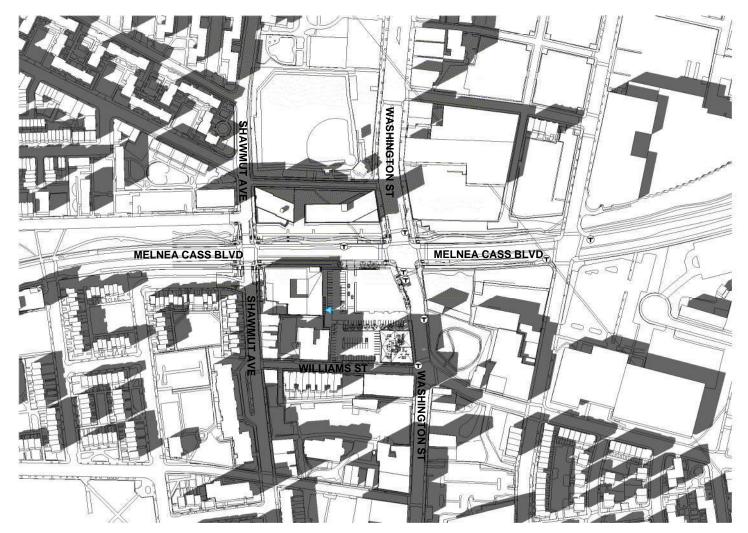


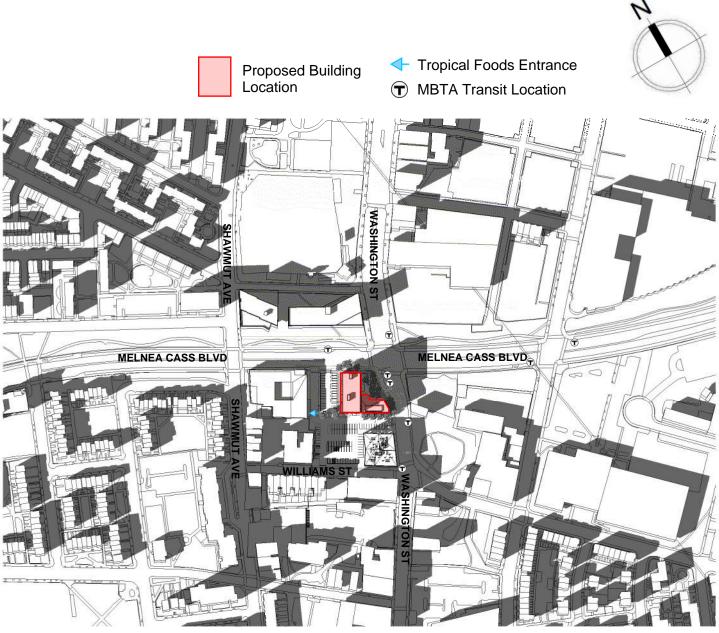
JUNE 21 - 3PM EXISTING CONDITIONS

JUNE 21 - 3PM PROPOSED PROJECT

#### Figure 4.1-8. June 21 Shadows - 6:00 PM

Azimuth: 280.73 ° Altitude: 23.82 °



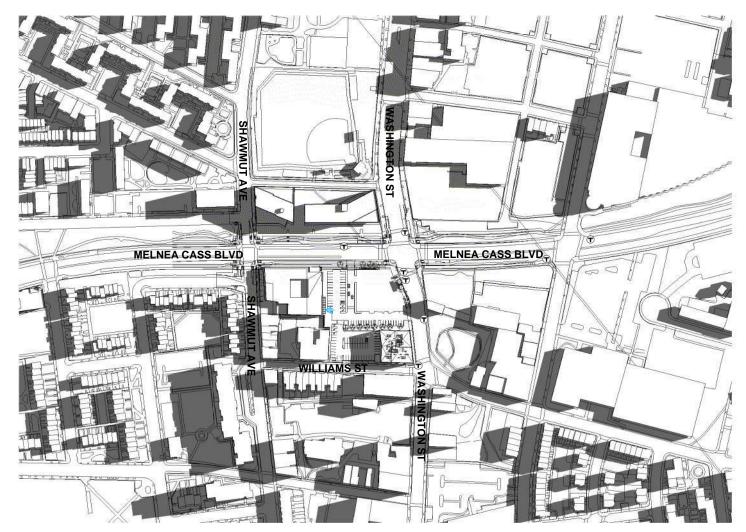


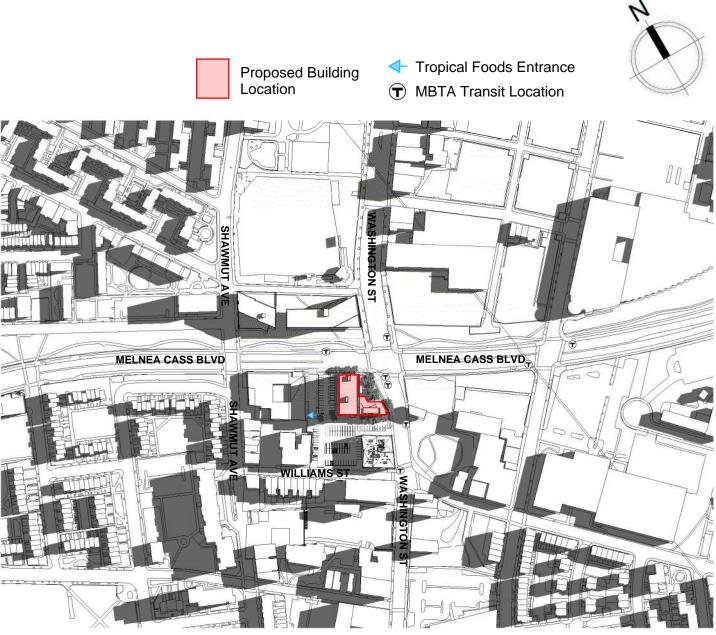
JUNE 21 - 6PM EXISTING CONDITIONS

JUNE 21 - 6PM PROPOSED PROJECT

#### Figure 4.1-9. September 21 Shadows - 9:00 AM

Azimuth: 115.36 ° Altitude: 26.01 °



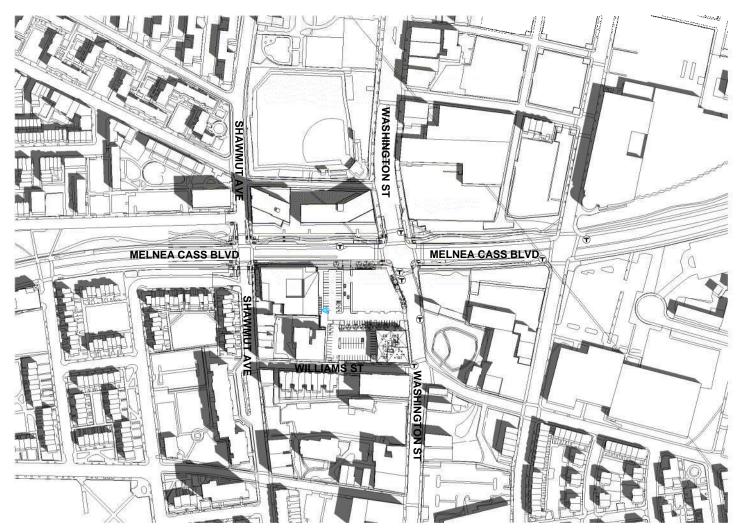


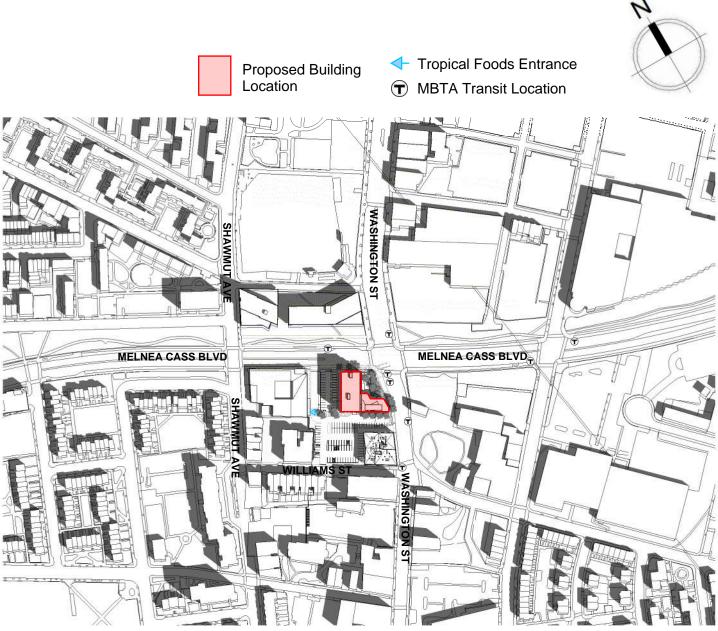
SEPTEMBER 21 - 9AM EXISTING CONDITIONS

SEPTEMBER 21 - 9AM PROPOSED PROJECT

#### Figure 4.1-10. September 21 Shadows - 12:00 PM

Azimuth: 166.17 ° Altitude: 47.38 °



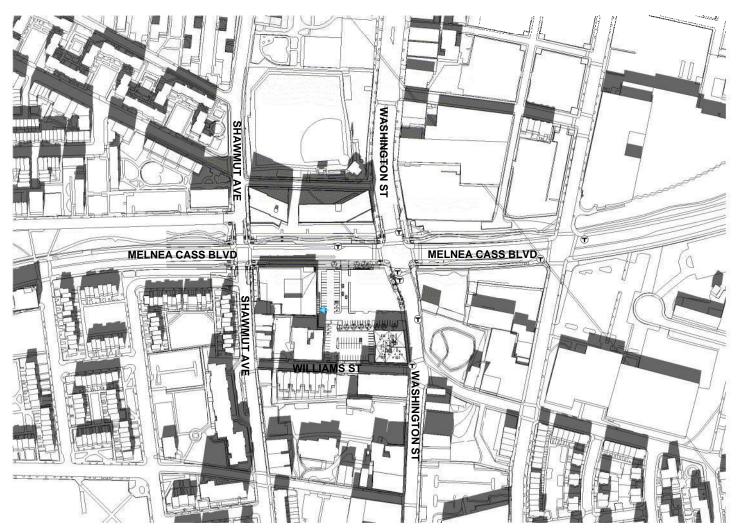


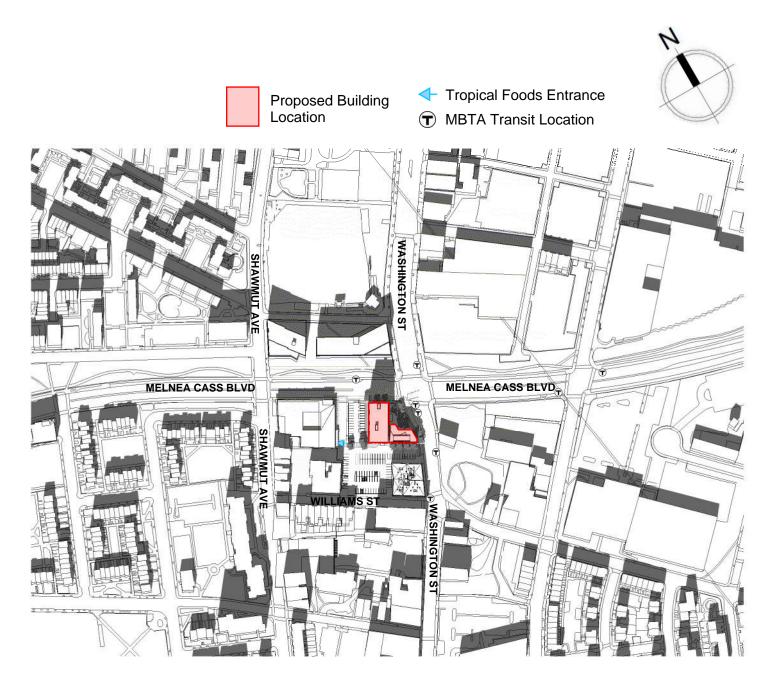
SEPTEMBER 21 - 12PM EXISTING CONDITIONS

SEPTEMBER 21 - 12PM PROPOSED PROJECT

#### Figure 4.1-11. September 21 Shadows - 3:00 PM

Azimuth: 227.18 ° Altitude: 37.32 °





SEPTEMBER 21 - 3PM EXISTING CONDITIONS

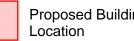
SEPTEMBER 21 - 3PM PROPOSED PROJECT

#### Figure 4.1-12. September 21 Shadows - 6:00 PM

Azimuth: 264.04 ° Altitude: 7.27 °

MELNEA CASS BLVD MELNEA CASS BLVD 

SEPTEMBER 21 - 6PM EXISTING CONDITIONS





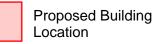
SEPTEMBER 21 - 6PM PROPOSED PROJECT

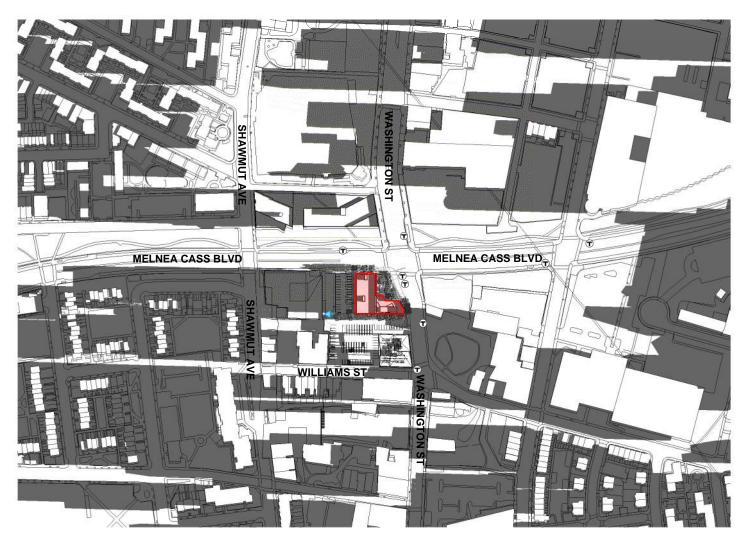
#### Figure 4.1-13. December 21 Shadows - 9:00 AM

Azimuth: 130.36 ° Altitude: 6.75 °

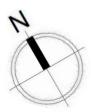
MELNEA CASS BLVD MULLIAMS ST MULLIAMS ST

DECEMBER 21 - 9AM EXISTING CONDITIONS





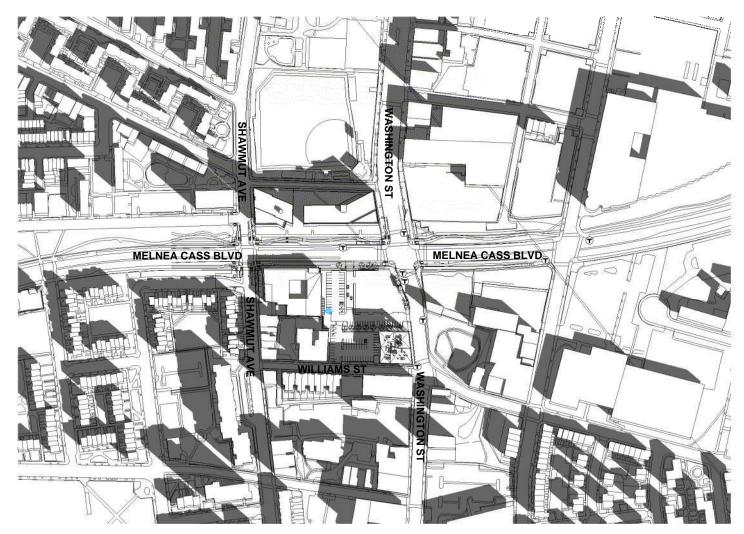
DECEMBER 21 - 9AM PROPOSED PROJECT

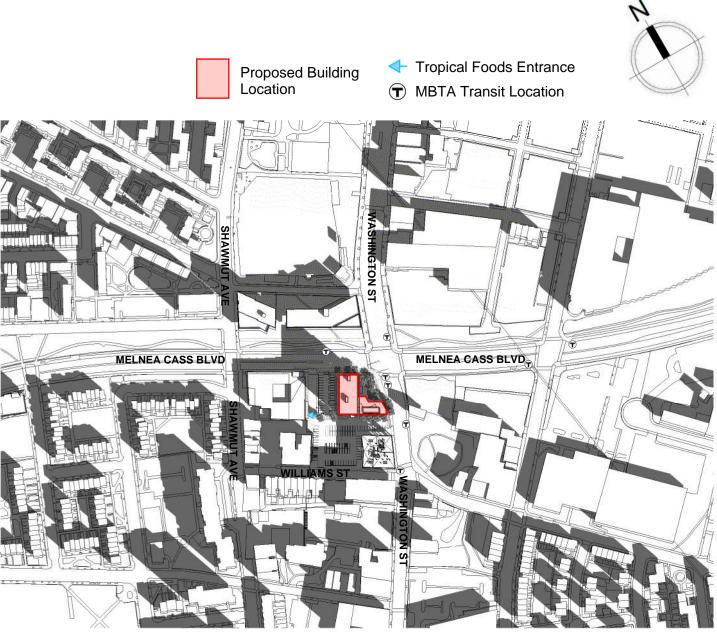


Tropical Foods EntranceMBTA Transit Location

#### Figure 4.1-14. December 21 Shadows - 12:00 PM

Azimuth: 169.4 ° Altitude: 23.52 °



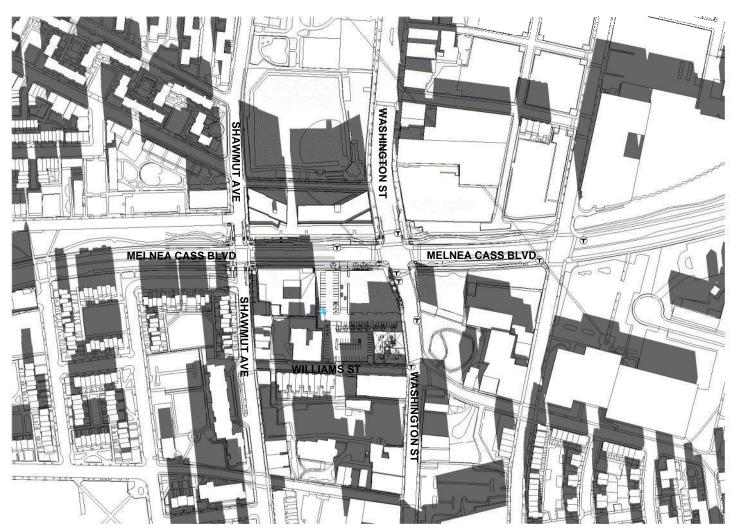


DECEMBER 21 - 12PM EXISTING CONDITIONS

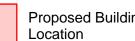
DECEMBER 21 - 12PM PROPOSED PROJECT

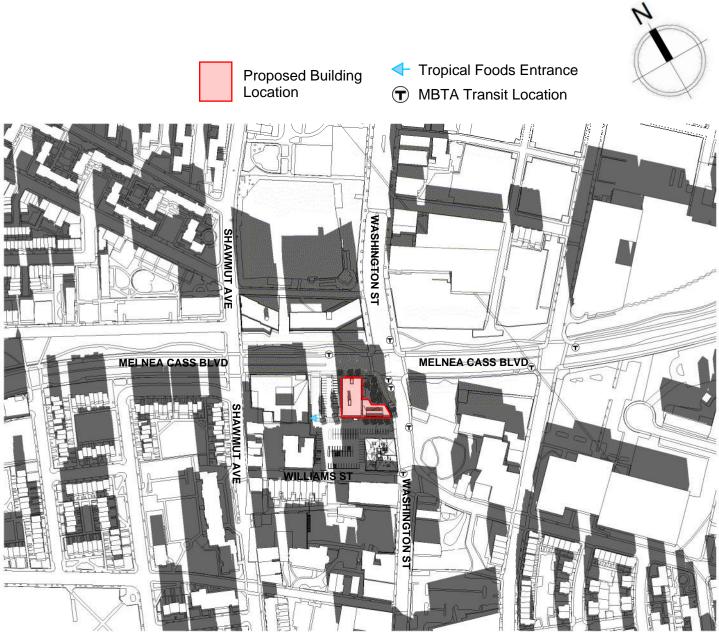
#### Figure 4.1-15. December 21 Shadows - 3:00 PM

Azimuth: 212.81° Altitude: 17 °



DECEMBER 21 - 3PM PROPOSED PROJECT





DECEMBER 21 - 3PM EXISTING CONDITIONS