NORWELL ST PARK







ZOOM TIPS

Here is how you can participate during the question and answer part of the presentation.

DURING THE PRESENTATION:

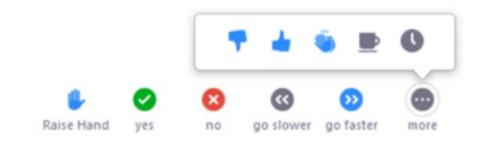
DURING THE Q&A:





JOINING VIA PHONE?

Use *9 to raise hand to ask for audio / video permission to ask questions or provide comments.





VIA WEB:

Chat to ask questions / comments or provide responses to poll questions

To use these non-verbal options click on participants (bottom of screen); these options will pop up in side bar.



Raise hand to ask for audio / video permission to ask questions or provide comments.

AGENDA

- 1 PROJECT OVERVIEW
- 2 WHAT WE HEARD COMMUNITY MEETING 1
- PROJECT BACKGROUND & GOALS
- 4 DESIGN CONCEPTS
- 5 LISTENING & DISCUSSION
- 6 CLOSING REMARKS & NEXT STEPS

PROJECT TEAM

B CHATFIELD

Project Manager

abigail.chatfield@boston.gov, 617-504-7709

CHRISTINE BRANDAO

Outreach Coordinator

christine.brandao@boston.gov, 617-961-3006

KAKI MARTIN & JENNIFER NG

Landscape Architects Klopfer Martin Design Group

kaki@klopfermartin.com jng@klopfermartin.com

DENISE DOSSANTOS

Mayor's Office of Neighborhood Services denise.dossantos@boston.gov

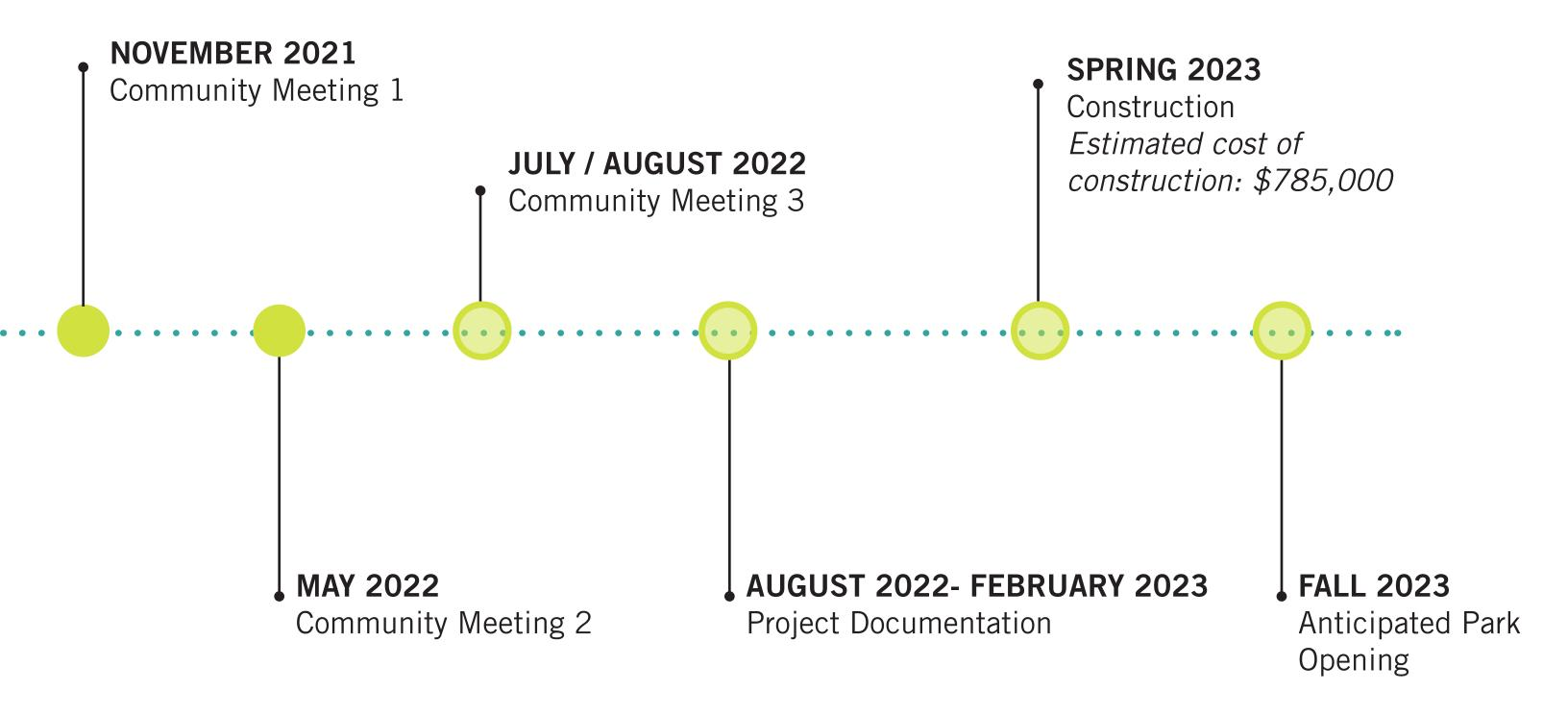
KELLY BOLING & GUADALUPE GARCIA

Trust for Public Land guadalupe.garcia@tpl.org, 617-371-0544





PROJECT SCHEDULE & FUNDING










CITY OF BOSTON PRIORITIES

- -Expanding walkable access to parks
- -Addressing equity
- -Climate resilience
- -Healthy Communities
- -Community building



PARKS & RECREATION GOALS

- -Accessible and available to all
- -Diverse, balanced, and efficient mix of uses
- -Meaningful and inclusive community engagement
- -Adaptive and resilient landscapes
- -Promote connections



SUMMER 2020 WOW RESEARCH



Credit: WOW YPAR2020 youtube

2020 Youth Participatory Action Research

Priorities: Physical and Social safety

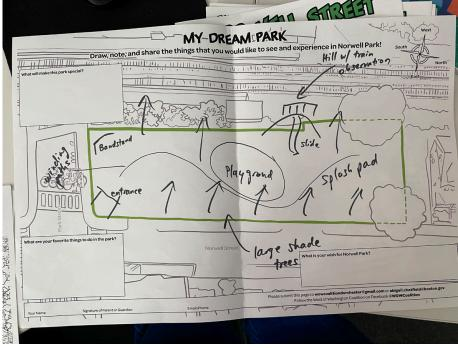
- > Make the park a safe and public health-oriented space Lighting, clean, community-led watching, water and cooling stations trees and shade, exercise equipment
- > Make the park a welcoming space Accessible seating, areas for gathering, local artwork
- > Inclusion and empowerment
 Intentional outreach, positive representation, events to
 draw people together, intergenerational inclusion

FORMS OF OUTREACH

Interactive Artwork




Activity Books



Wish Fence




Local School Outreach | Joseph Lee 3rd and 5th Grade Classes



Open Conversation



Survey







WHAT WE HEARD

"My wish for Norwell Park is that it becomes a place to build a stronger neighborhood."

"I wish for a beautiful place with trees and flowers where neighbors can meet and rest together."

What will make this park special?

"A place for my mom to sit on a bench."

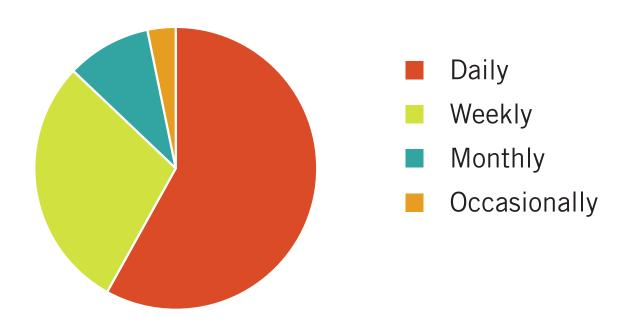






COMMUNITY MEETING 1 We received 31 responses from the Fall 2021 survey.

How often do you pass this property?

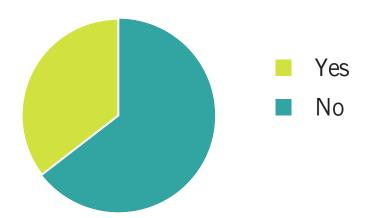


How did you hear about this event/survey?




Over 50% of respondents have at least one child under the age of 18 in their household.

Do you have elderly relatives or neighbors that use this park?



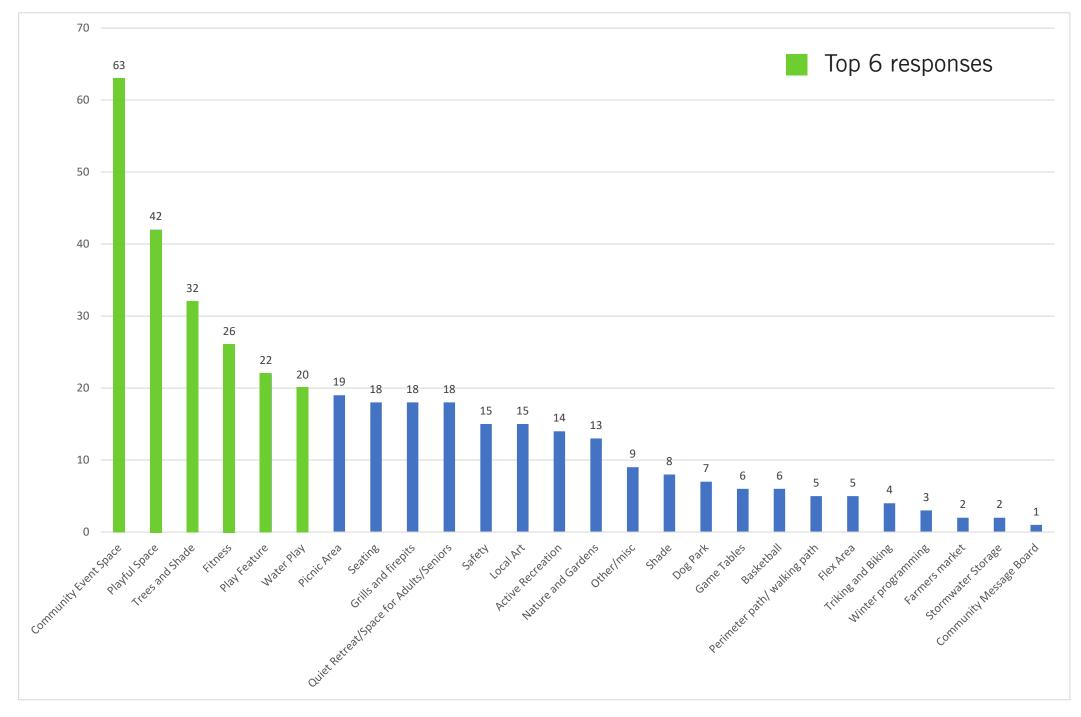
58% of respondents pass this property on their way to the Talbot Station.





COMMUNITY MEETING 1

This graph shows the top 6 responses from community activities and surveys.



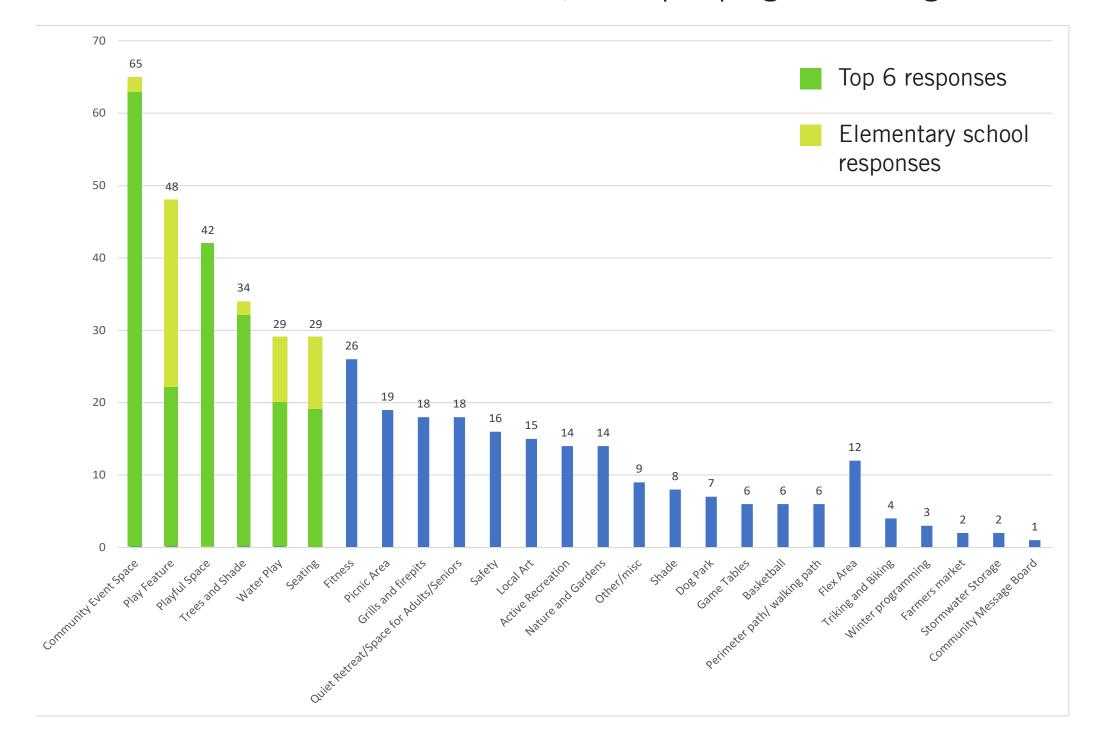


*Data Sources: Survey questions (online and paper): "Please choose your top 5 activities or features in parks that are most important to you.", "What is missing in your neighborhood parks that you would like to see in this future park?", "What is your wish for Norwell Park?"; Mural Activity from 11/6 Outreach event; Wish Fence activity from 11/6 Outreach Event, Open Conversation from 11/6 Outreach Event, Activity Books



COMMUNITY MEETING 1

With the addition of student feedback, the top 6 programs change to include seating.







SITE ANALYSIS

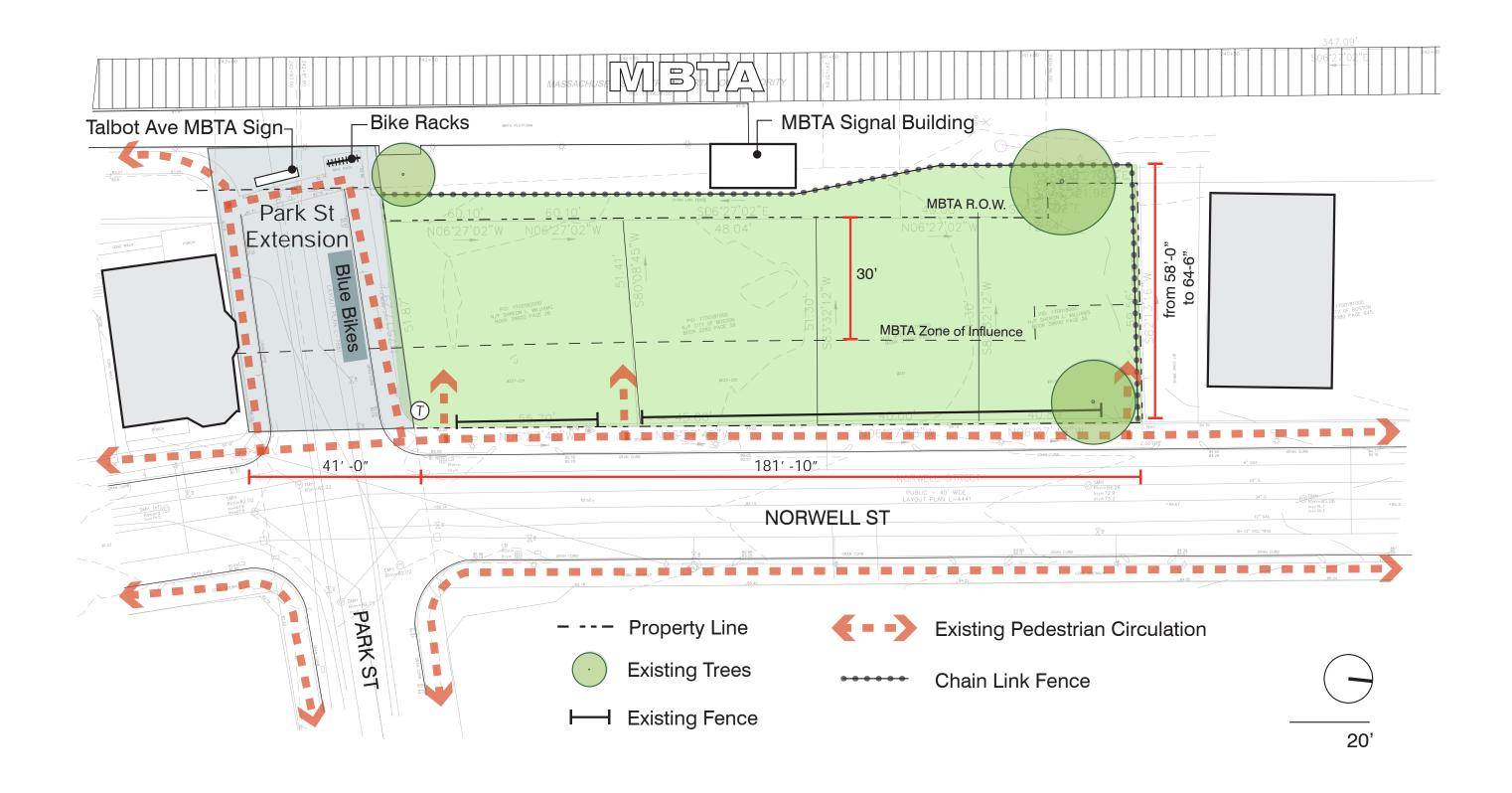








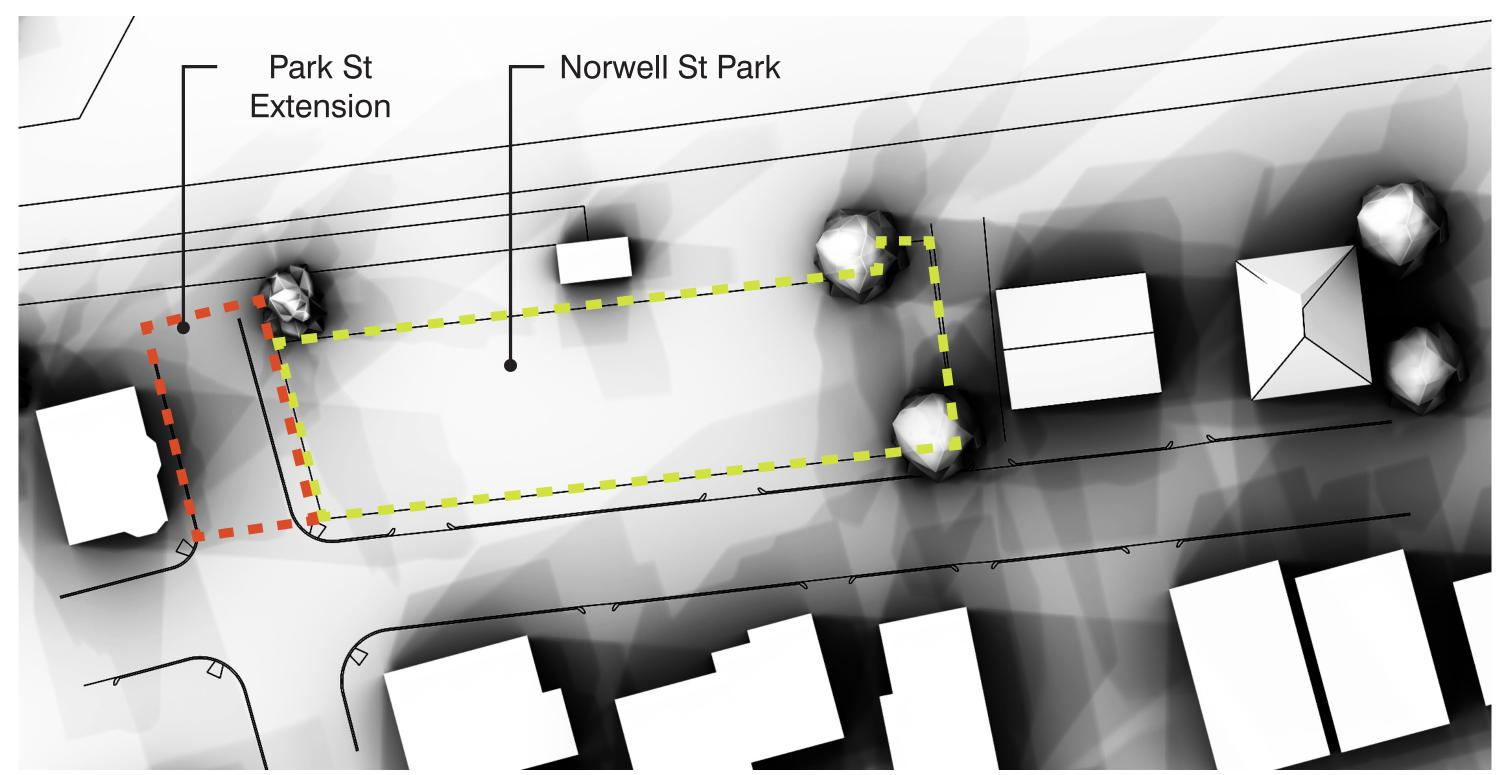
EXISTING CONDITIONS / CONSTRAINTS





SUN SHADE STUDY

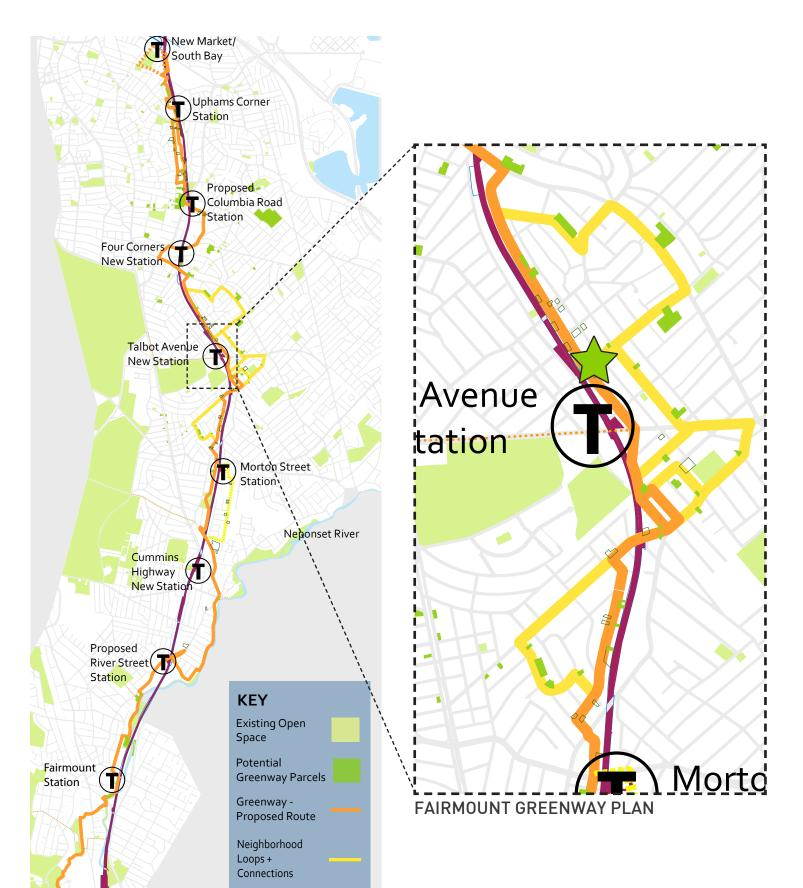
Combined sun shade study showing all seasons







FAIRMOUNT GREENWAY CONNECTION



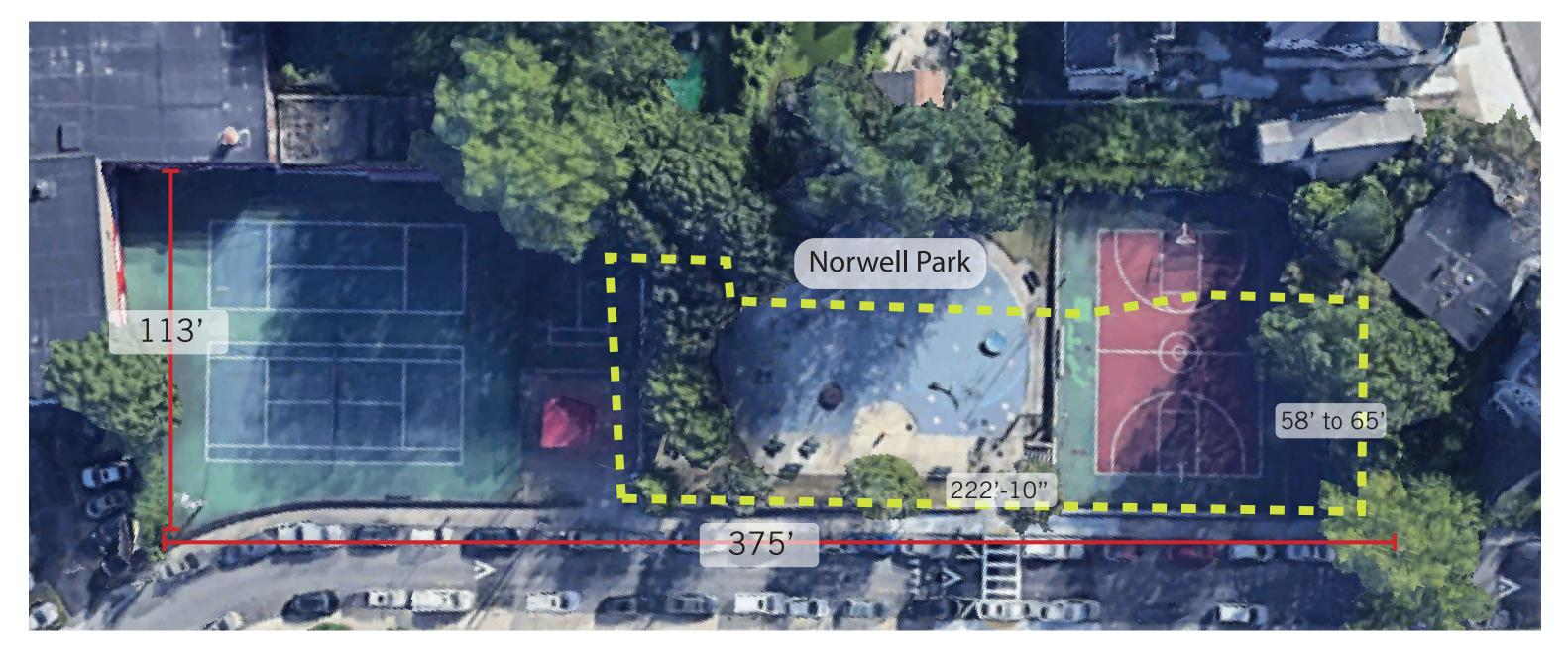
Fairmount Line

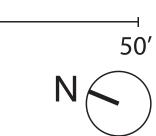
- A 9-mile walking and biking route that parallels the Fairmount Indigo Line
- Norwell St Park a new link in the chain of green spaces that will form the Fairmount Greenway Connection
- Goals along the Greenway include traffic calming, wider sidewalks, wayfinding signs, improved intersection crossings, and green infrastructure.

EXISTING NEIGHBORHOOD PARKS



RIPLEY PLAYGROUND COMPARISON







PROJECT GOALS

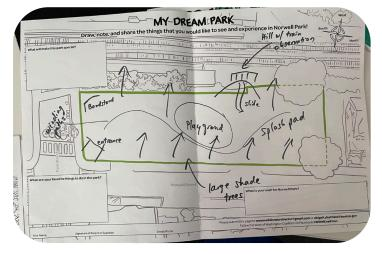
- > Provide space for the **community** to gather and celebrate across generations
- > Provide opportunities for flexible and structured play
- > Provide relief from heat through trees and shade or cooling stations
- > Provide a space that feels **safe** and inclusive to all members of the community











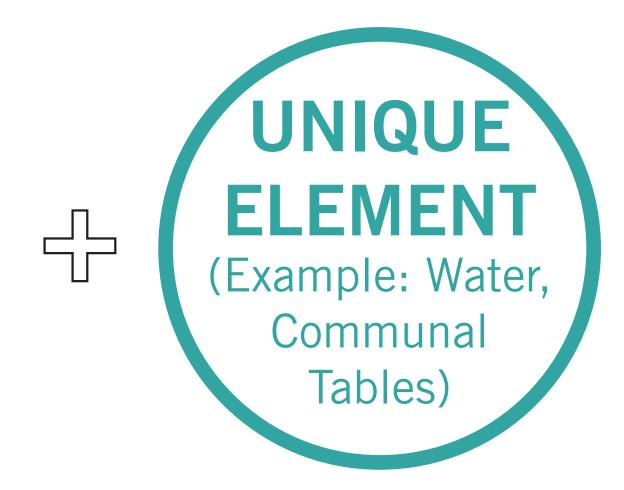




KIT OF PARTS

Each option includes these types of spaces





CONCEPT OVERVIEW



CONCEPT 1
ONE ROOM



CONCEPT 2 TWO ROOMS

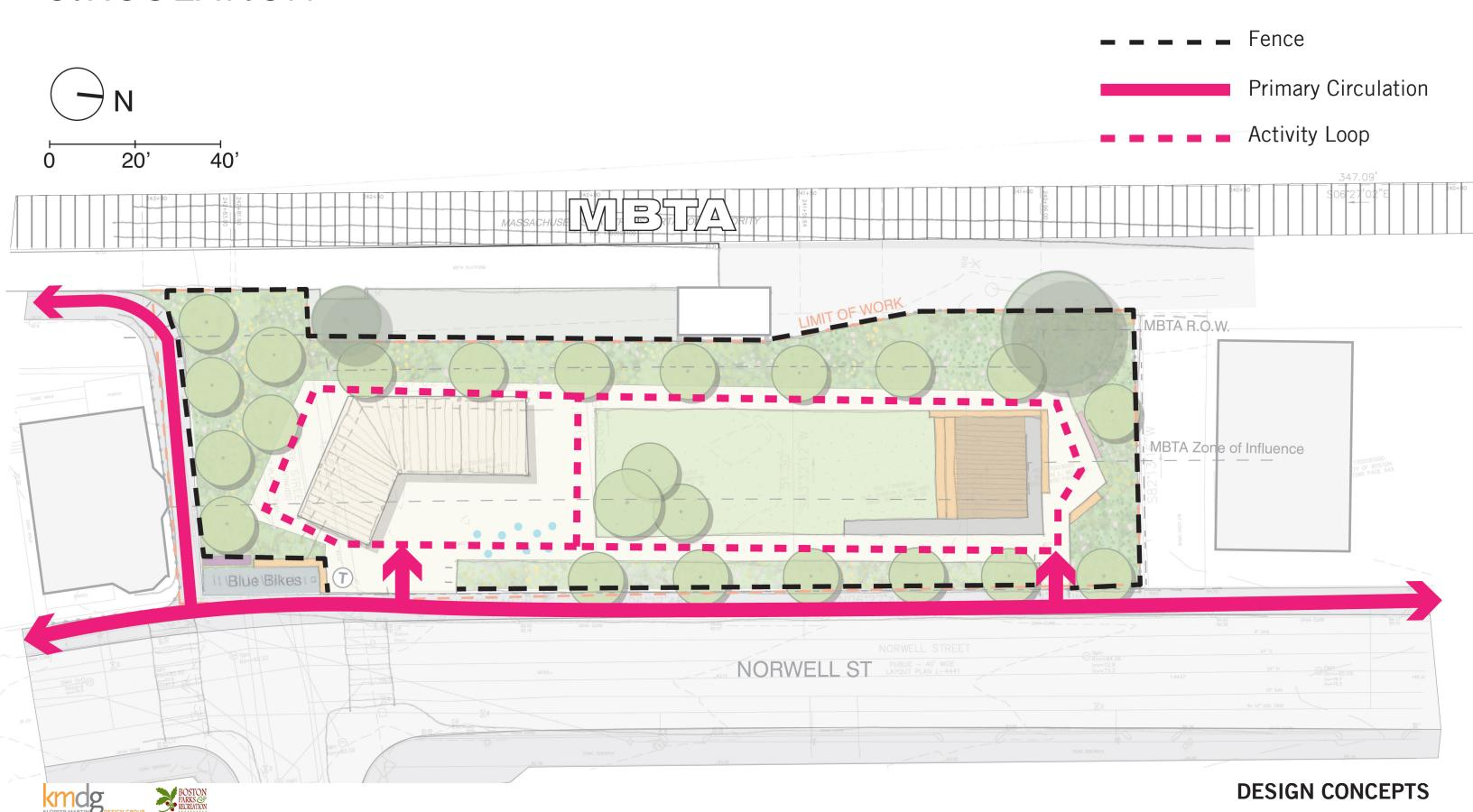


CONCEPT 3 THREE ROOMS



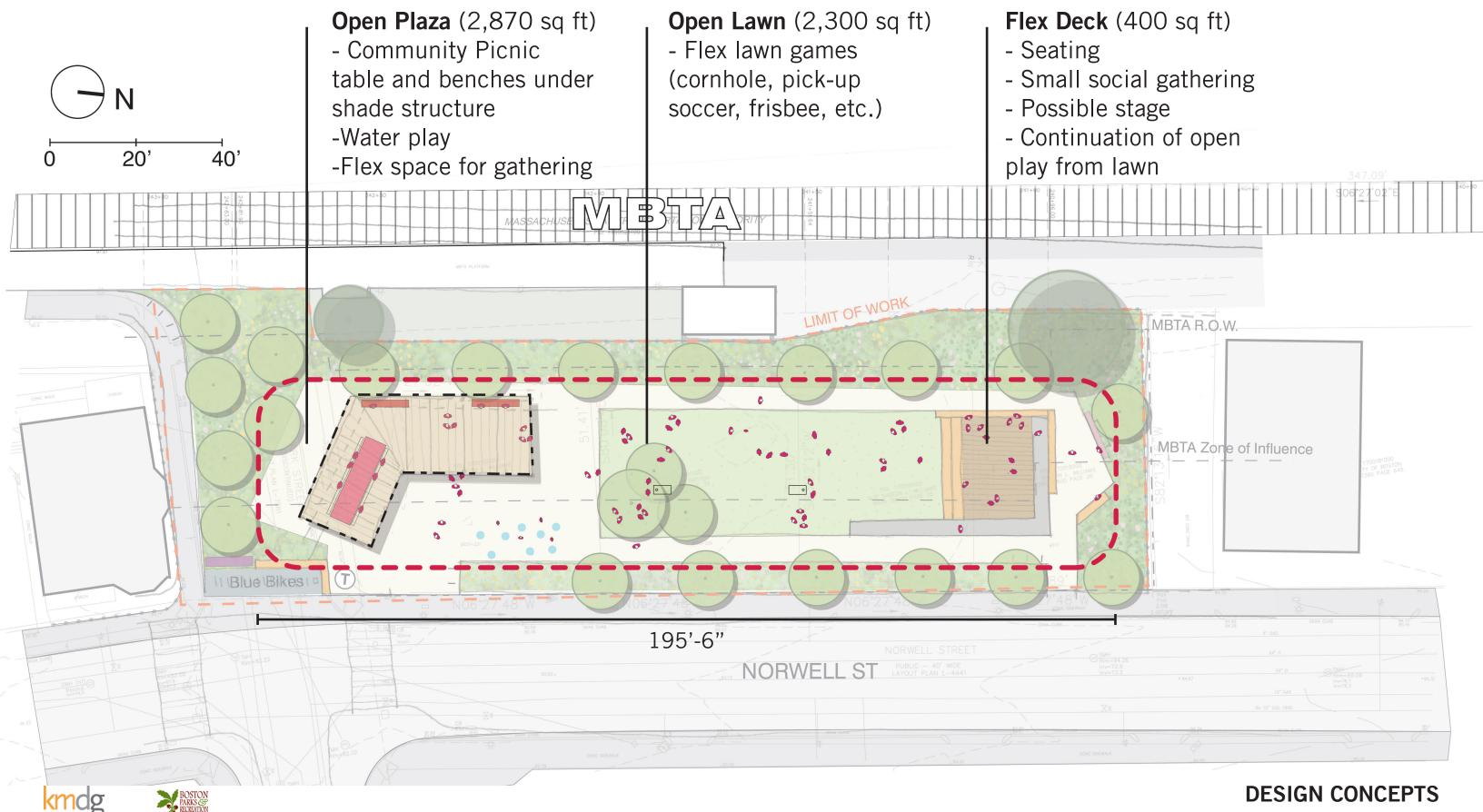
CONCEPT 1: PLAN **GATHER** GATHER + PLAY **GATHER** 20' 40' Bike Racks LIMIT OF WORK MBTA R.O.W. Space STRUCTURE MBTA Zone of Influence **OPEN LAWN** DECK 1700181000 TY OF BOSTON 7380 PAGE 645 WATER PLAY TRIKE LOOP Blue Bikes 1 12 Talbot Ave MBTA Sign NORWELL ST PUBLIC - 40' WIDE LAYOUT PLAN L-444 **DESIGN CONCEPTS**

CONCEPT 1: PAVED ACCESSIBLE CIRCULATION




CONCEPT 1 : PROGRAM STUDY

1 ROOM



CONCEPT 1: PRECEDENTS NOTE: Final finishes to be confirmed based on funding and budget

Community Picnic Table



Shade Structure



Water Play



Open Lawn



Flex Deck



Trike Loop

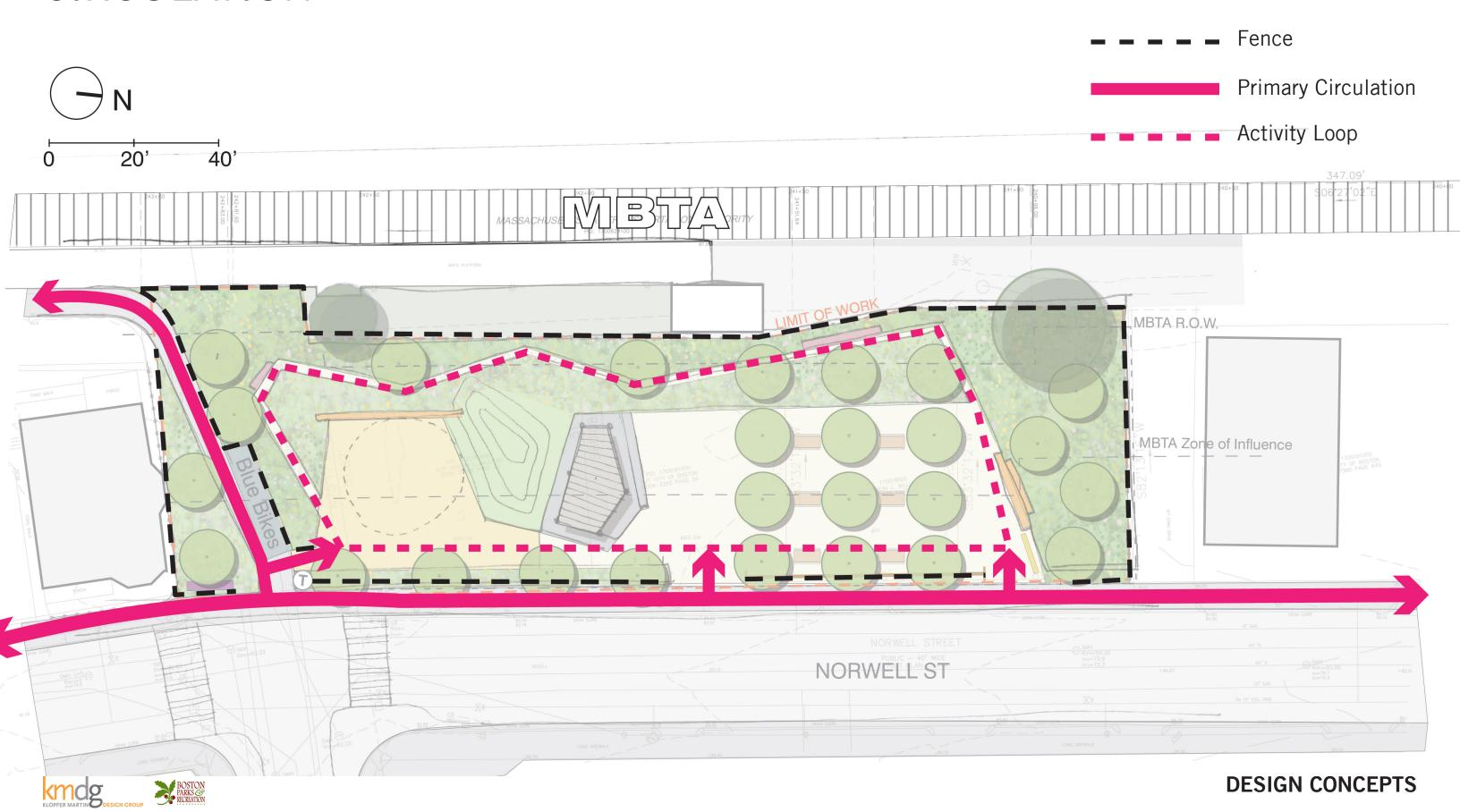






CONCEPT 2 : PLAN GARDEN WALK **PLAY GATHER** 20' 40' Space for ART Space MBTA R.O.W. MBTA Zone of Influence GROVE **PLAY** PEN Bike Racks Community Talbot Ave MBTA Sign Message Board NORWELLST **DESIGN CONCEPTS**

CONCEPT 2: PAVED ACCESSIBLE CIRCULATION



CONCEPT 2: PROGRAM STUDY

2 ROOMS



CONCEPT 2: PRECEDENTS NOTE: Final finishes to be confirmed based on funding and budget

Play Elements



Slide in Landform




Garden Walk



Stage with Shade Structure



Flex Plaza



Grove with Picnic Tables



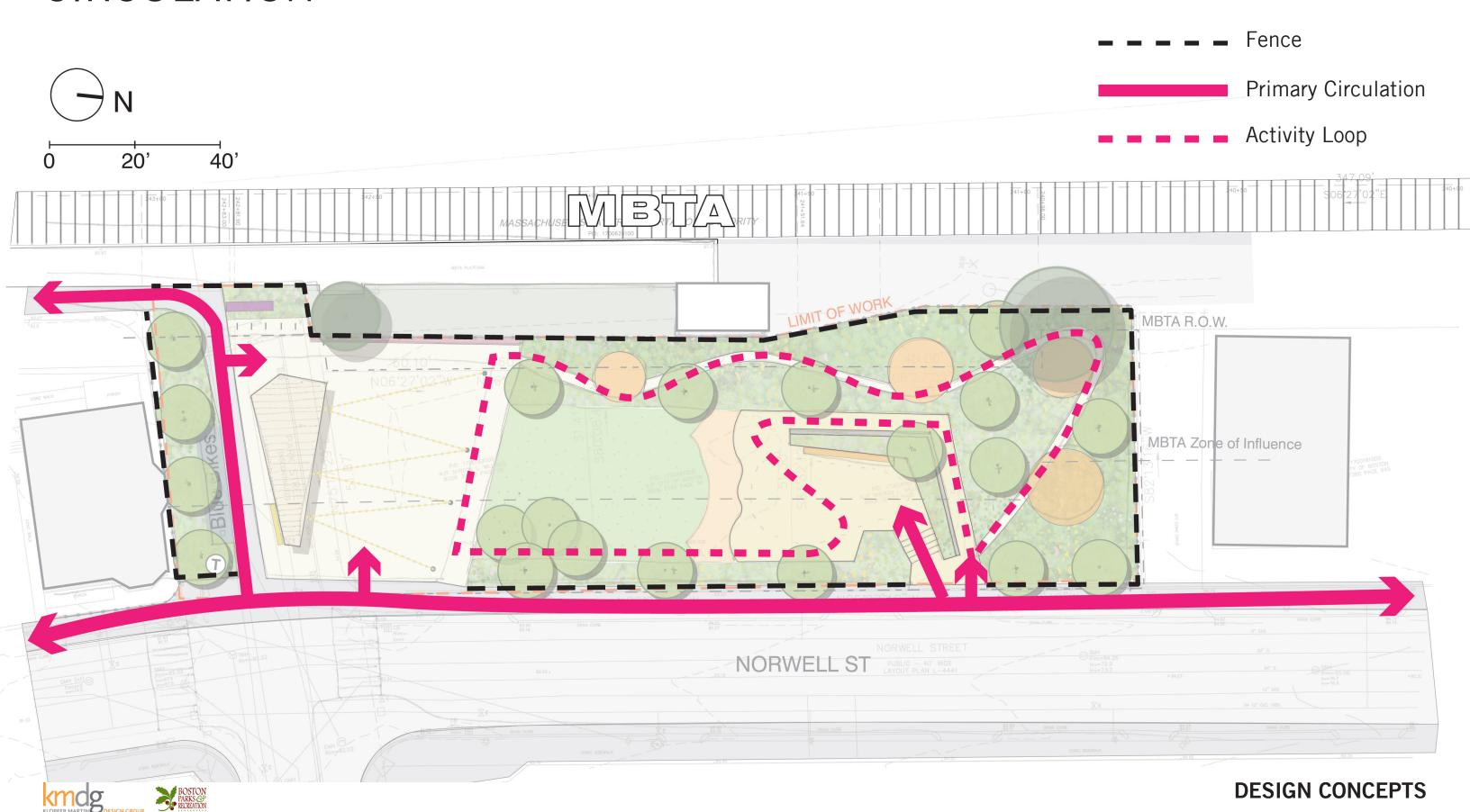


CONCEPT 3: PLAN



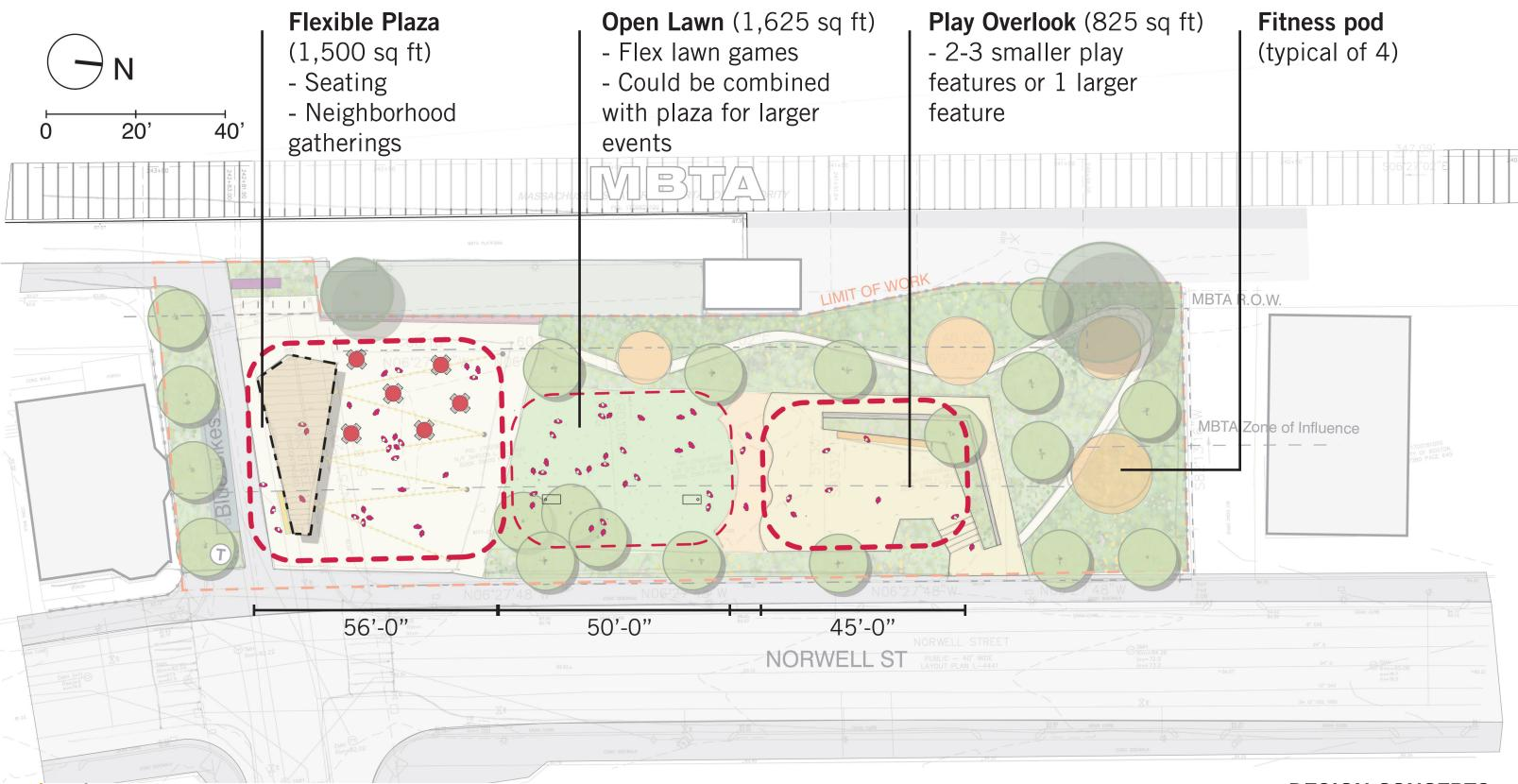
ART

CONCEPT 3: PAVED ACCESSIBLE CIRCULATION



CONCEPT 3: PROGRAM STUDY

3 ROOMS



CONCEPT 3: PRECEDENTS NOTE: Final finishes to be confirmed based on funding and budget

Flexible Plaza



NOTE: Moveable furnishing is not part of this design option

Fitness Loop



Open Lawn




Social Steps



Play Overlook



Fixed Furniture



DESIGN CONCEPTS



PLAY IDEAS

Interactive Feature (sound chimes)



Water Play (mister poles)



Natural Play Elements



Large Feature (climbing structure)



Trike Loop




Landform Slide



Open Lawn



Small Feature (spinner or seesaw)



DESIGN CONCEPTS



SHARE YOUR THOUGHTS

CONCEPT 1
ONE ROOM

CONCEPT 2

TWO ROOMS



Play and gather programming are combined throughout whole site with an activity loop.



Play and gathering are separate rooms with an activity loop.



CONCEPT 3 THREE ROOMS

Three distinct rooms with an activity loop.

LISTENING AND DISCUSSION

OPEN SPACE AND RECREATION PLAN

How well is Boston's park system working for you? How can we do better?


The Boston Parks and Recreation Department is updating our Open Space and Recreation Plan and we'd like to hear from you. Take our survey by May 31, 2022.



boston.gov/open-space



SHARE YOUR THOUGHTS



Scan this QR code to give us your feedback on these design options! Or use this link: https://bit.ly/norwellparkmeeting2

If you have any further questions please contact B Chatfield at abigail.chatfield@boston.gov, 617-504-7709.



SHARE YOUR THOUGHTS

CONCEPT 1
ONE ROOM

CONCEPT 2

TWO ROOMS



Play and gather programming are combined throughout whole site with an activity loop.



Play and gathering are separate rooms with an activity loop.



CONCEPT 3 THREE ROOMS

Three distinct rooms with an activity loop.

LISTENING AND DISCUSSION

PROJECT SCHEDULE & FUNDING

