SULLIVAN SQUARE OPEN SPACE



October 12, 2021

ZOOM TIPS

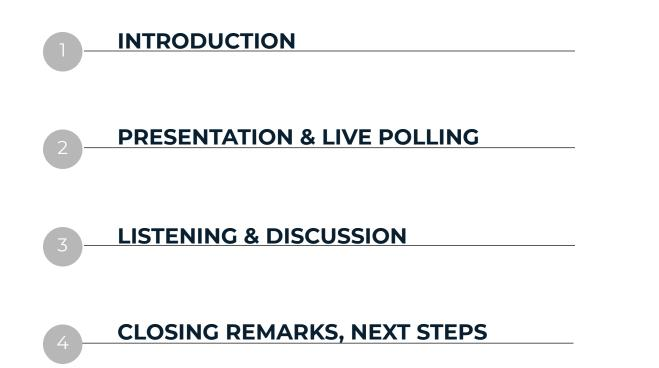
Here is how you can participate during the question and answer part of the presentation.



To use these non-verbal options click on participants (bottom of screen); these options will pop up in side bar.



Raise hand to ask for audio / video permission to ask questions or provide comments.









Boston Planning and Development Agency

Community Engagement Manager: Jason Ruggiero jason.ruggiero@boston.gov

Boston Parks and Recreation

Project Manager: B Chatfield abigail.chatfield@boston.gov

Boston Transportation Department

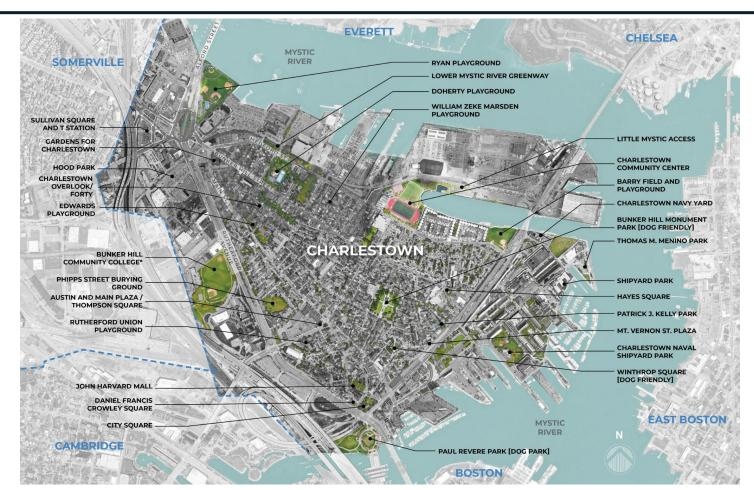
Project Manager: William Conroy william.conroy@boston.gov

Hood Park

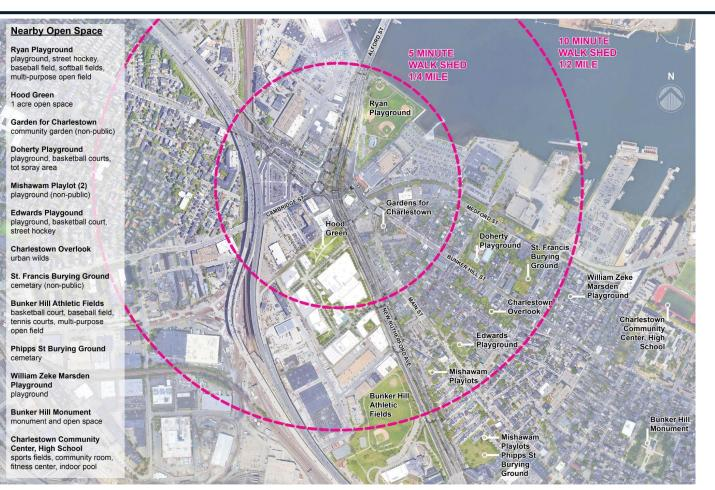
Project Manager: Mark Rosenshein Mark@Trademark.boston

PROJECT CONTEXT

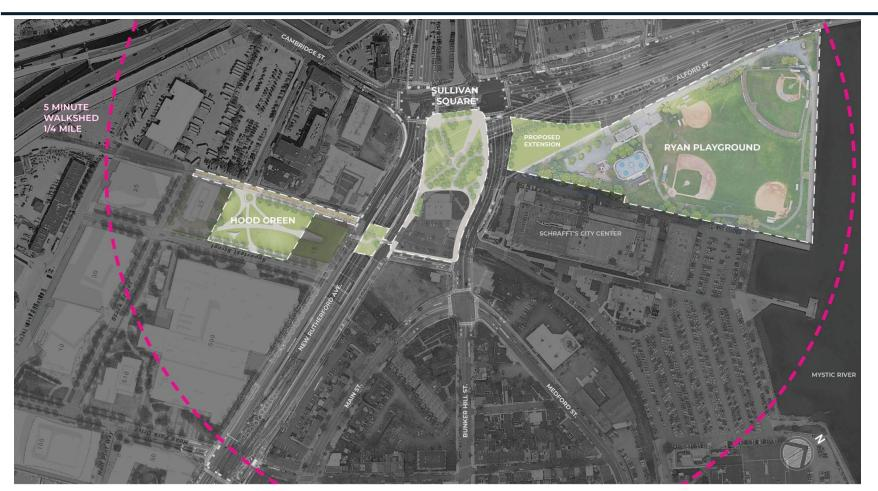
CHARLESTOWN OPEN SPACE CONTEXT



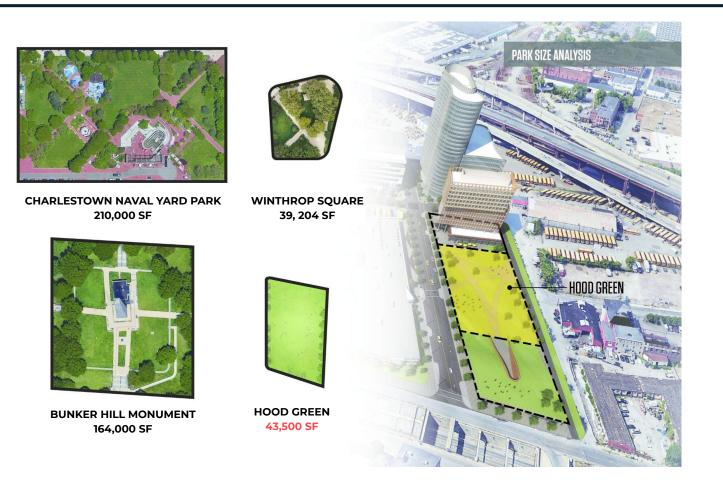
LOCAL OPEN SPACE CONTEXT



PROJECT SITES



HOW DOES HOOD GREEN COMPARE IN SIZE TO OTHER OPEN SPACE IN CHARLESTOWN?





DOHERTY PLAYGROUND 131,551 SF



MENINO PARK 56,628 SF



EDWARDS PLAYGROUND 57,935 SF



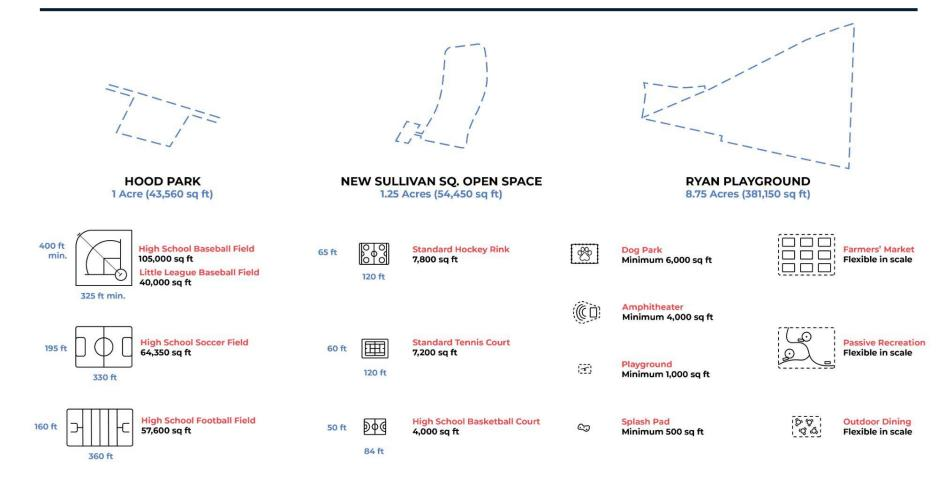
NEW SULLIVAN SQ OPEN SPACE 54,450 SF



HOW DOES RYAN PLAYGROUND COMPARE IN SIZE TO OTHER OPEN SPACE IN CHARLESTOWN?

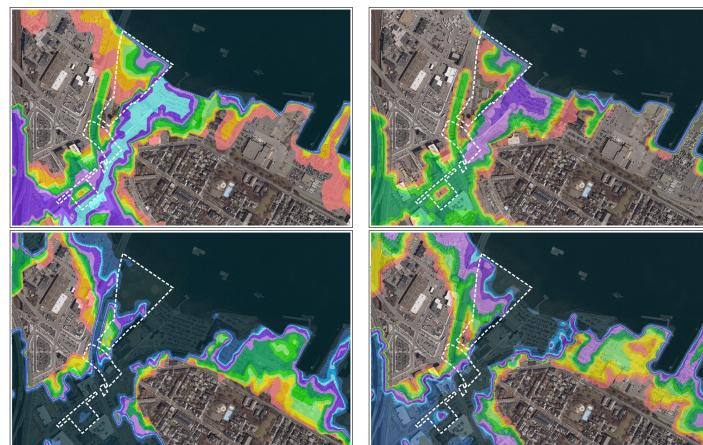


WHAT PROGRAMS COULD FIT IN EACH SITE?

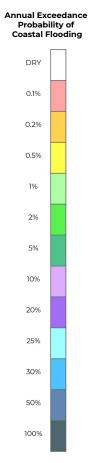


FLOOD RISK ASSESSMENT

MASS COASTAL FLOOD RISK MODEL



BOSTON HARBOR FLOOD RISK MODEL



2030

2070

ALL THE PROCESSES TALKING ABOUT OPEN SPACE IN THIS AREA

PLAN Charlestown Boston Planning

and Development Agency bpda \sim ~~~

Climate Ready Boston Environment Department

Healthy Places: Heat Resilience Study

Environment Department

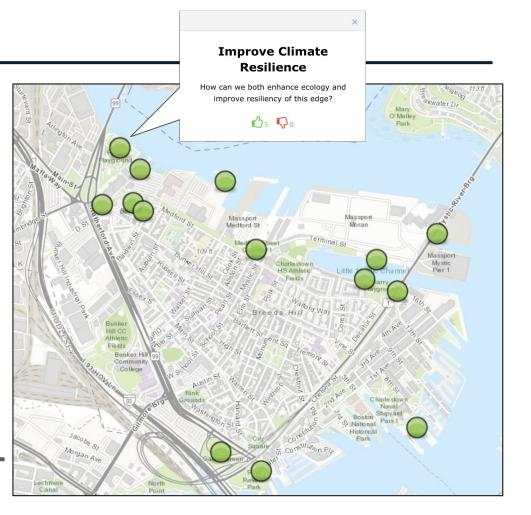
Ryan Playground Boston Parks and Recreation

PLAN: CHARLESTOWN

We've previously discussed Open Space in prior PLAN: Charlestown meetings

- Open Space and Climate Resilience Workshop: Parks shared Charlestown's different park typologies and the Environment Department discussed Climate Ready Boston Phase I and II
- In *Land Use Through Time Part II*, people shared hopes for more parks in the future.
- *Planning Places: Rutherford Avenue and Sullivan Square*: Community members discussed where and what types of open space they hoped to see

Share your thoughts: bit.ly/mapcharlestown



PLAN: CHARLESTOWN



Summarized responses from 4/7 Land Use Through Time Part II Workshop and 5/26 Planning Places: Rutherford Avenue and Sullivan Square

During these meetings we heard hopes for:

- More parks, trees, and open space free of air, light, and noise pollution
- Safe and accessible connections to the waterfront, such as the Harborwalk, and existing open space
- A climate-ready Charlestown with improved flood resiliency
- New public spaces that foster a sense of community
- A dog park
- More active recreation space
- A green corridor

PLAN: CHARLESTOWN

We've also heard in general that the community would like planning in Charlestown to be an *interdepartmental and holistic process*, which is the goal of this meeting.

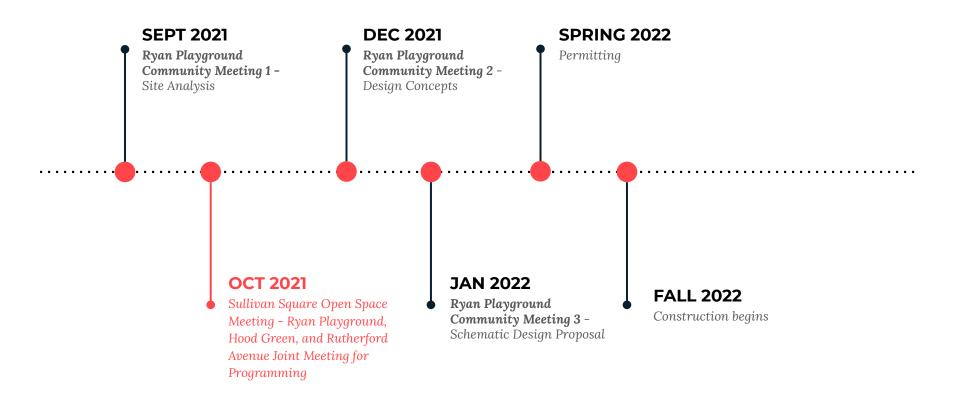
Goal: Gather input on desired futures uses of each site given...

- The opportunities and challenges of each individual site
- The other park sites in Sullivan Square
- Park space in Charlestown as a whole

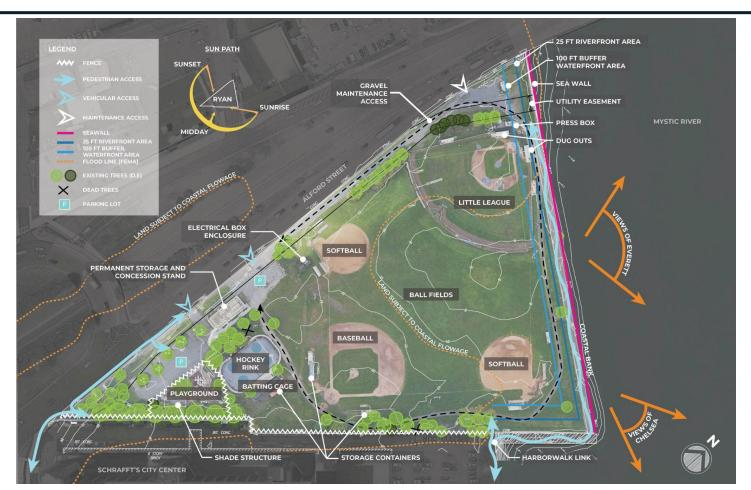


RYAN PLAYGROUND

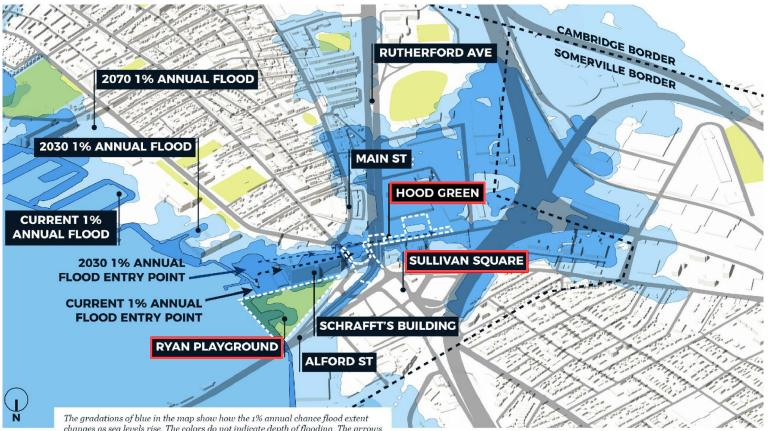
RYAN PLAYGROUND - PROJECT TIMELINE



RYAN PLAYGROUND - EXISTING SITE LAYOUT




CLIMATE READY BOSTON - FLOOD RISK ASSESSMENT



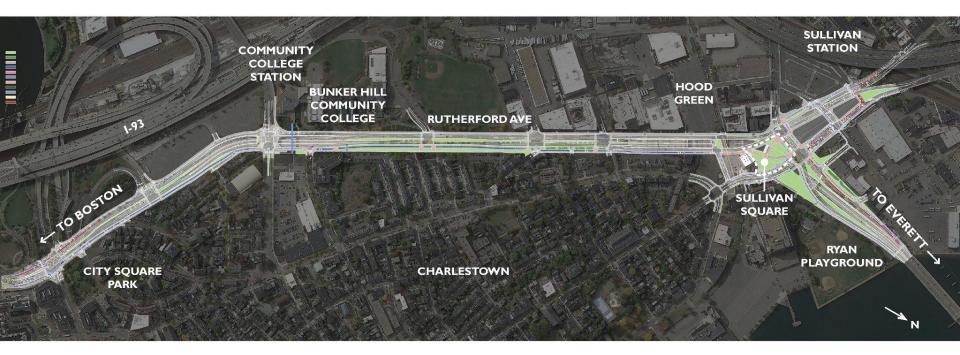
changes as sea levels rise. The colors do not indicate depth of flooding. The arrows show the flood entry points and pathways with current sea levels, 9 inches of sea level rise (2030s), and 36 inches of sea level rise (2070s).

RYAN PLAYGROUND - PARK DETAILS

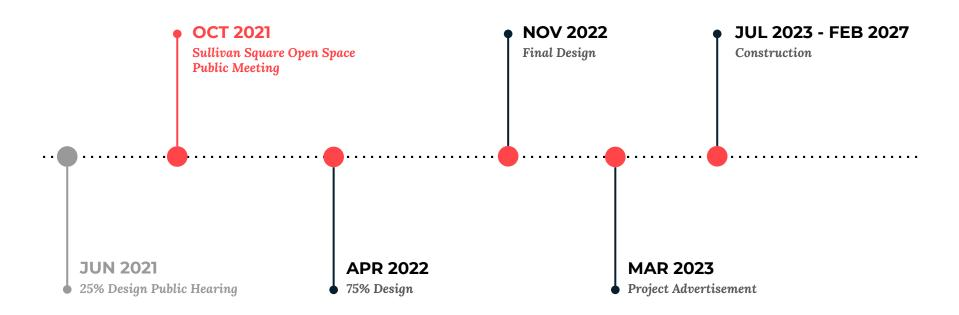


NEW OPEN SPACE AT SULLIVAN SQUARE

RUTHERFORD AVE & SULLIVAN SQUARE OPEN SPACE - PROJECT EXTENTS



Proposed extents of improved pedestrian and bicycle connections to City Square Park, Bunker Hill Community College, Ryan Playground, two MBTA transit stations and the new Sullivan Square open space and Hood Green.



NEW OPEN SPACE AT SULLIVAN SQUARE - PROJECT OVERVIEW



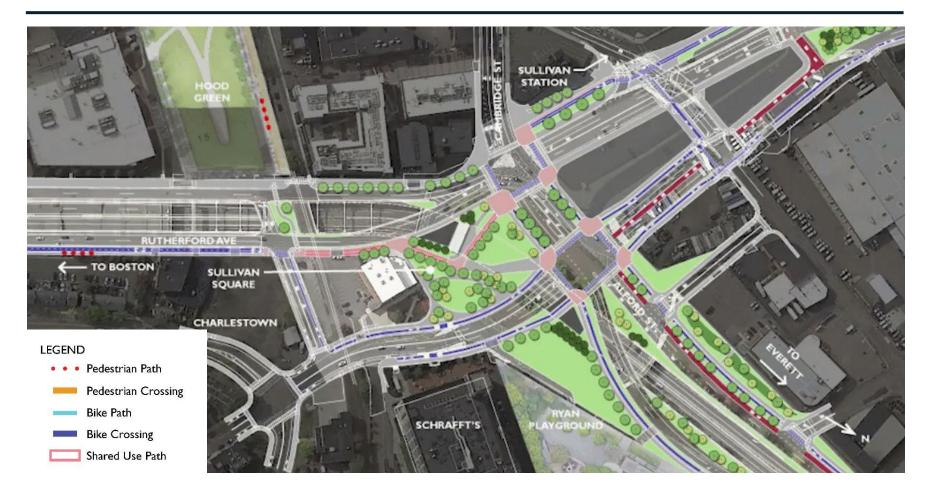
Historic Sullivan Square Park and Train Station



Historic Sullivan Square 1920



NEW OPEN SPACE AT SULLIVAN SQUARE - CIRCULATION



- Ensure safety of all users
- Provide clear flows of circulation
- Allow for passive and active uses to accommodate a range of users

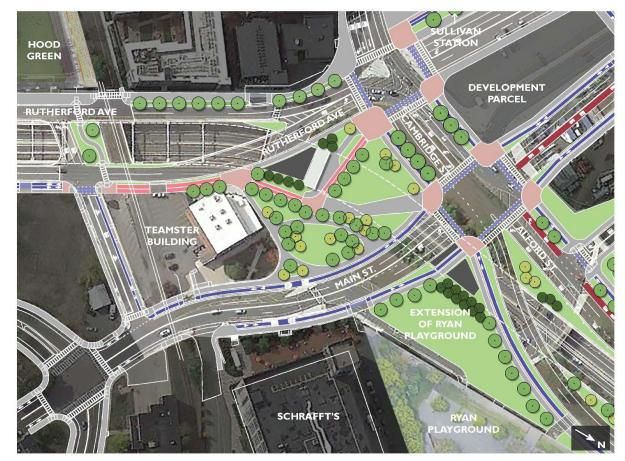
- Incorporate climate resilient design features
- Potential to include food and entertainment programming
- Potential for garden elements living and/or built



NEW OPEN SPACE AT SULLIVAN SQUARE - POTENTIAL SITE FEATURES

- Shared use path for bicycles and pedestrians
- Lighted pedestrian way through square
- Open lawn with stepped seating
- Plaza with table and chair seating
- Tot-lot





HOOD PARK

B B B B B B B B

Stack Street

25

10

Pint W

50



HOOD Trademark

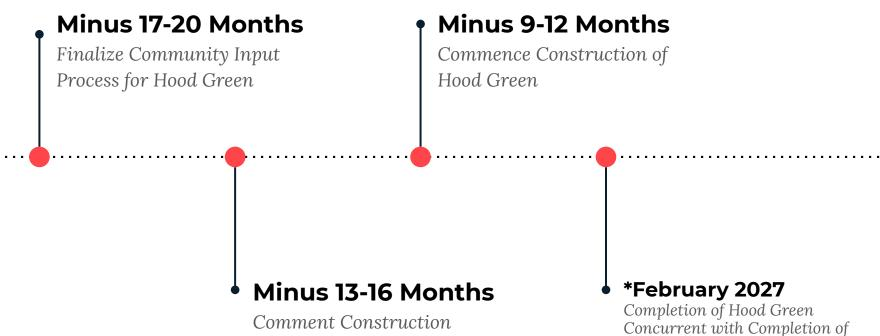
 C
 W
 Copley Wolff Design Group

 D
 G
 Landscape Architects & Planners



HOOD GREEN - PROJECT TIMELINE

*Hood Green Timeline is contingent upon aligning with the timing of completion of construction of the section of Rutherford Avenue between Spice Street and Hood Park Drive (currently using February 2027).



Rutherford Ave Reconstruction

Documents for Hood Green

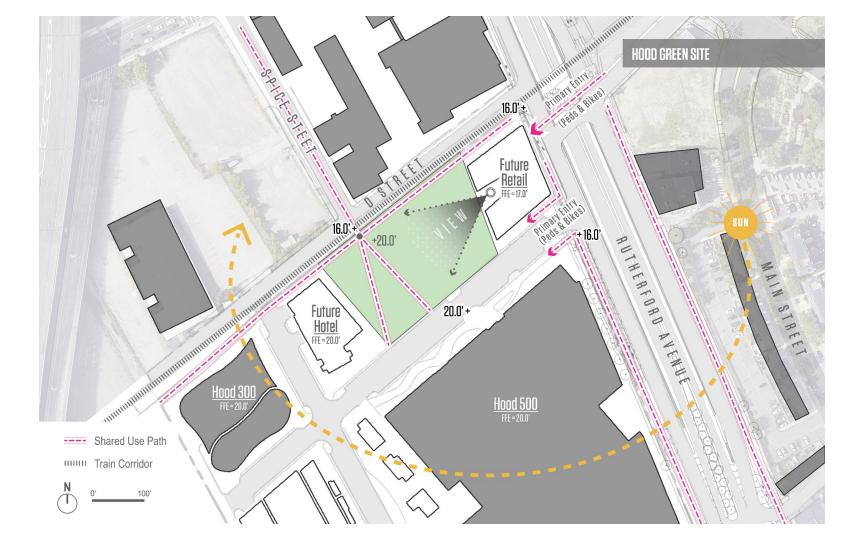












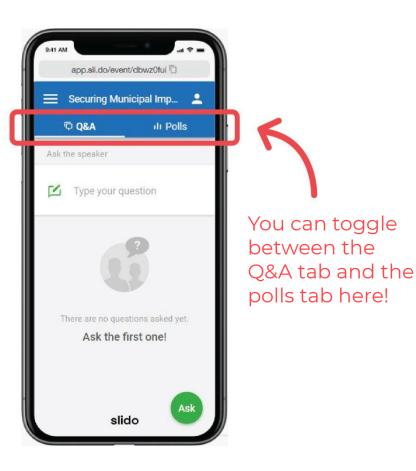
LIVE POLLING

Join us at: slido.com/openspace

OR

- 1. Open a web browser
- 2. Type in slido.com
- 3. Enter code: openspace







What do you enjoy doing in public open spaces that could occur either at Hood Green, Ryan Playground, or the Sullivan Square site? Choose all that apply.

Use ONE word to describe what activity Ryan Playground is uniquely suited for.



Use ONE word to describe what activity Sullivan Square might be uniquely suited for.

Use ONE word to describe what activity Hood Green might be uniquely suited for.



Should activities at these three sites be



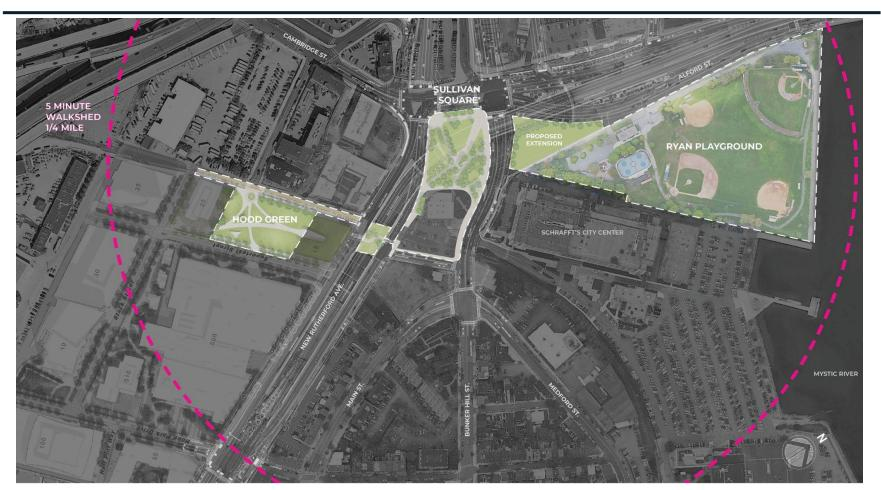
What would make the difference for you in deciding to go visit these sites?



Is there a primary issue in Charlestown that these sites could address? What would that be?

LISTENING & DISCUSSION

LISTENING & DISCUSSION









Boston Planning and Development Agency

Community Engagement Manager: Jason Ruggiero jason.ruggiero@boston.gov

Boston Parks and Recreation

Project Manager: B Chatfield abigail.chatfield@boston.gov

Boston Transportation Department

Project Manager: William Conroy william.conroy@boston.gov

Hood Park

Project Manager: Mark Rosenshein Mark@Trademark.boston

FUTURE EVENTS

Charlestown Little Mystic Channel Park

Autumn Open House – October 16

Event Location





There's a new initiative to re-imagine the area around Little Mystic Channel as a park with a harborwalk loop.

Stop by our Open House, share your ideas, grab a donut, play some Charlestown trivia, and find out how to get involved with the community-driven design process. This is a kid-friendly event.

When: Saturday, Oct 16th, 11:00 am to 1:00 pm

Where: Little Mystic Channel between Charlestown Community Center Athletic Fields & CharlesNewtown (See Map •)



↑ North

Learn more at: mysticriver.org/charlestown

THANK YOU!

Your voice matters!



Take our survey about Ryan Playground, Hood Green, and Sullivan Square Check back in to view survey results or learn more about Ryan Playground:

boston.gov/ryan-charlestown