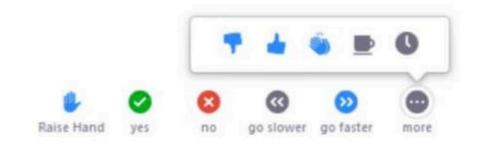


ZOOM TIPS

Here is how you can participate during the question and answer part of the presentation.

DURING THE PRESENTATION:

VIA WEB: Turn video on / off.



To use these non-verbal options click on participants (bottom of screen); these options will pop up in side bar.

DURING THE Q&A:



JOINING VIA PHONE?

Use *9 to raise hand to ask for audio / video permission to ask questions or provide comments.



VIA WEB:

Chat to ask questions / comments or provide responses to poll questions



Raise hand to ask for audio / video permission to ask questions or provide comments.

AGENDA

- PROJECT TEAM INTRODUCTION
- PROJECT OVERVIEW
- **PRESENTATION**
- LISTENING & DISCUSSION
- **CLOSING REMARKS & NEXT STEPS**

PROJECT TEAM

B Chatfield, Boston Parks and Recreation Department

Project Manager, City of Boston abigail.chatfield@boston.gov or 617-504-7709

Christine Brandao, Boston Parks and Recreation Department

Outreach Coordinator

Christine.brandao@boston.gov or 617-961-3006

Brandon Kunkel, RLA

Sr. Team Leader, Weston & Sampson Design Studio

Gracie Villa

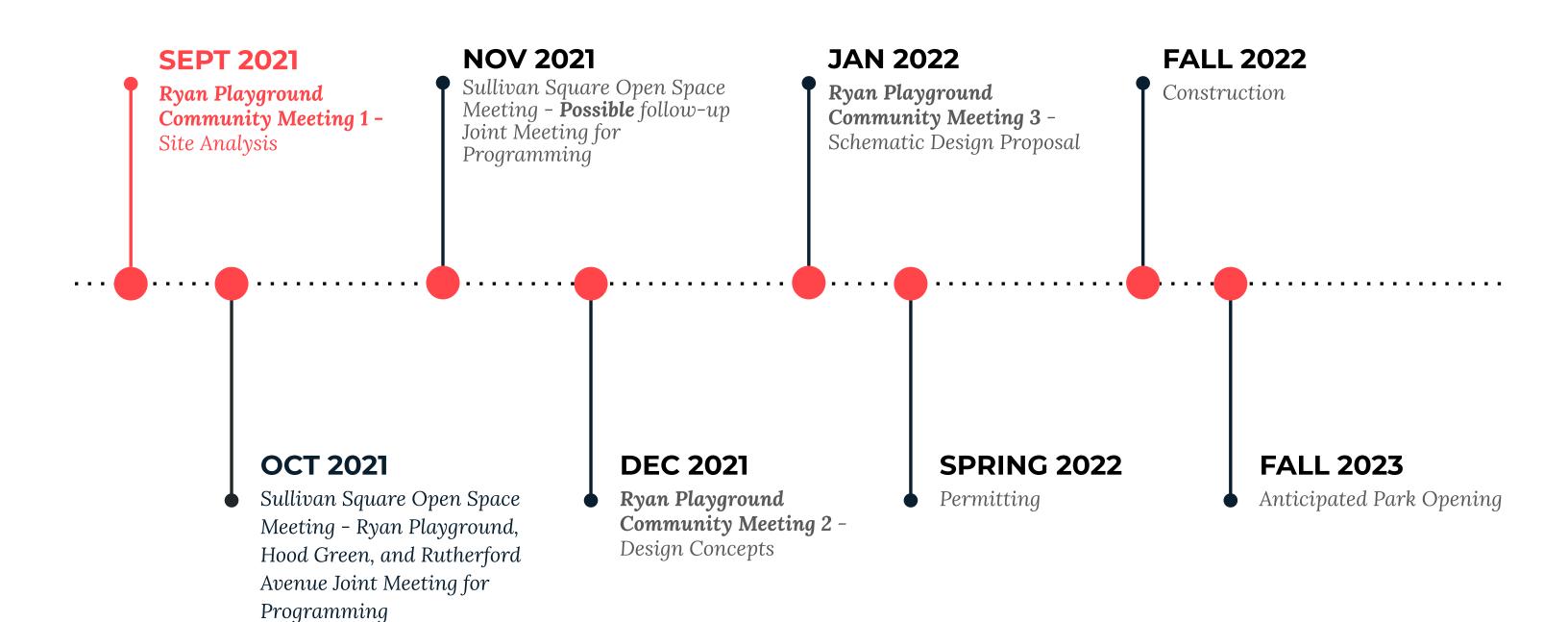
Landscape Designer, Weston & Sampson Design Studio

Stoss Landscape Urbanism

Subconsultant, Master plan design



PROJECT SCHEDULE



City of Boston Priorities

Safety +
Regulatory
Guidelines


PARK DESIGN

Parks +
Recreation
Goals

Community Input

CITY OF BOSTON PRIORITIES

- Increase walkable access to parks
- Addressing equity
- Climate resilience
- Health
- Community building

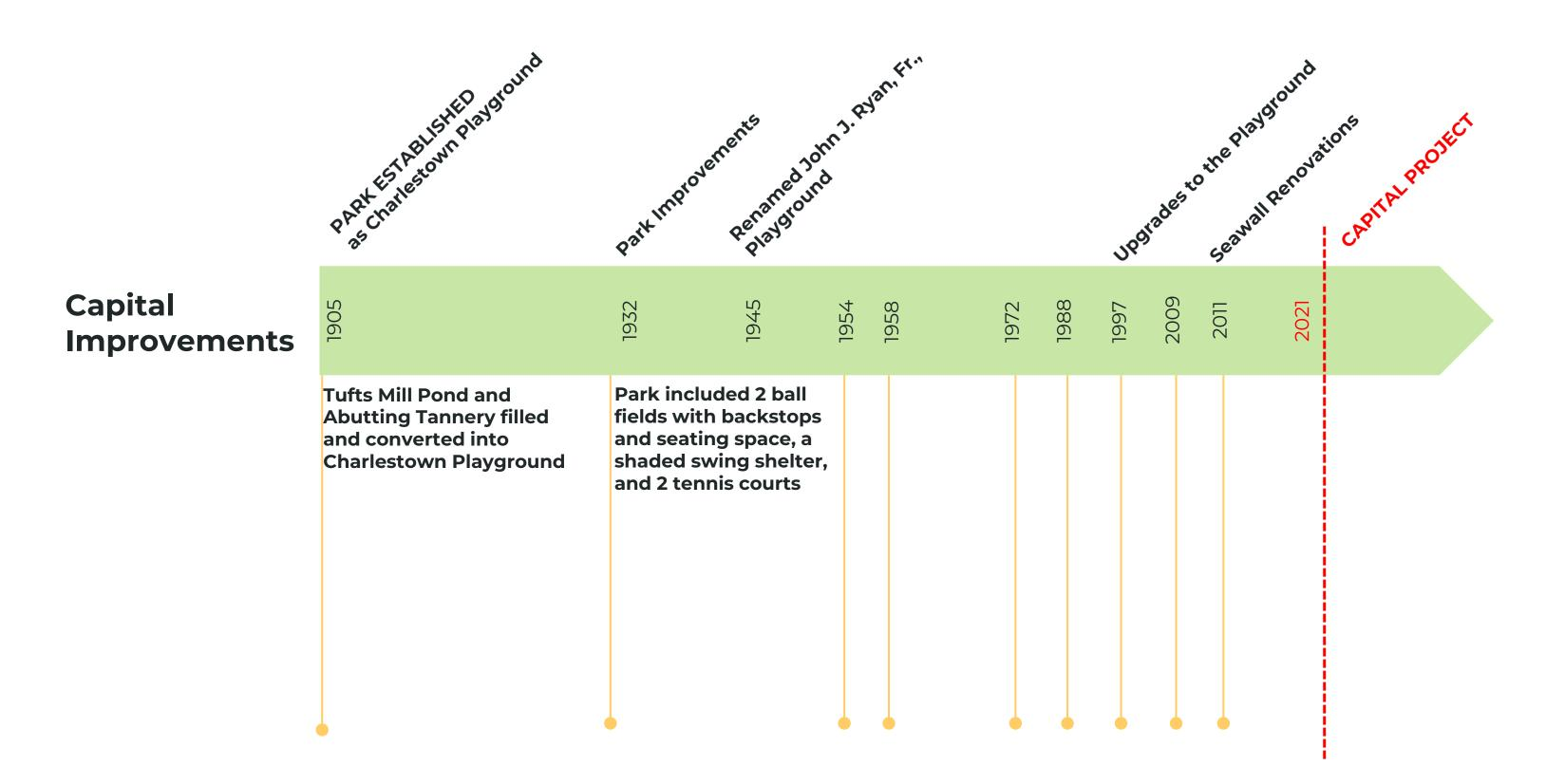


PARK & RECREATION GOALS

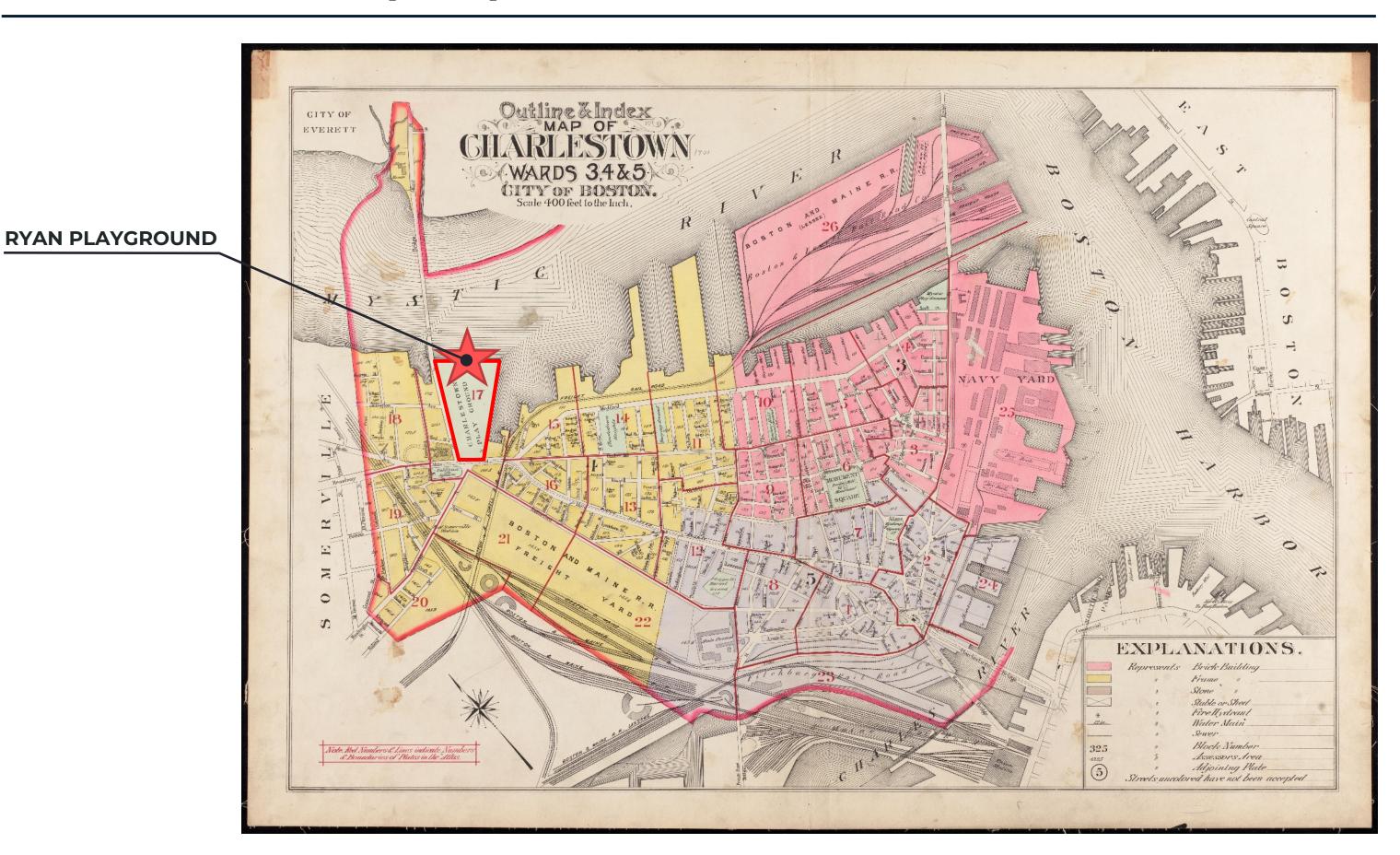
- Make parks accessible and available to all
- Encourage a diverse, balanced, and efficient mix of uses
- Conduct meaningful and inclusive community engagement
- Create adaptive and resilient landscapes
- Promote connections



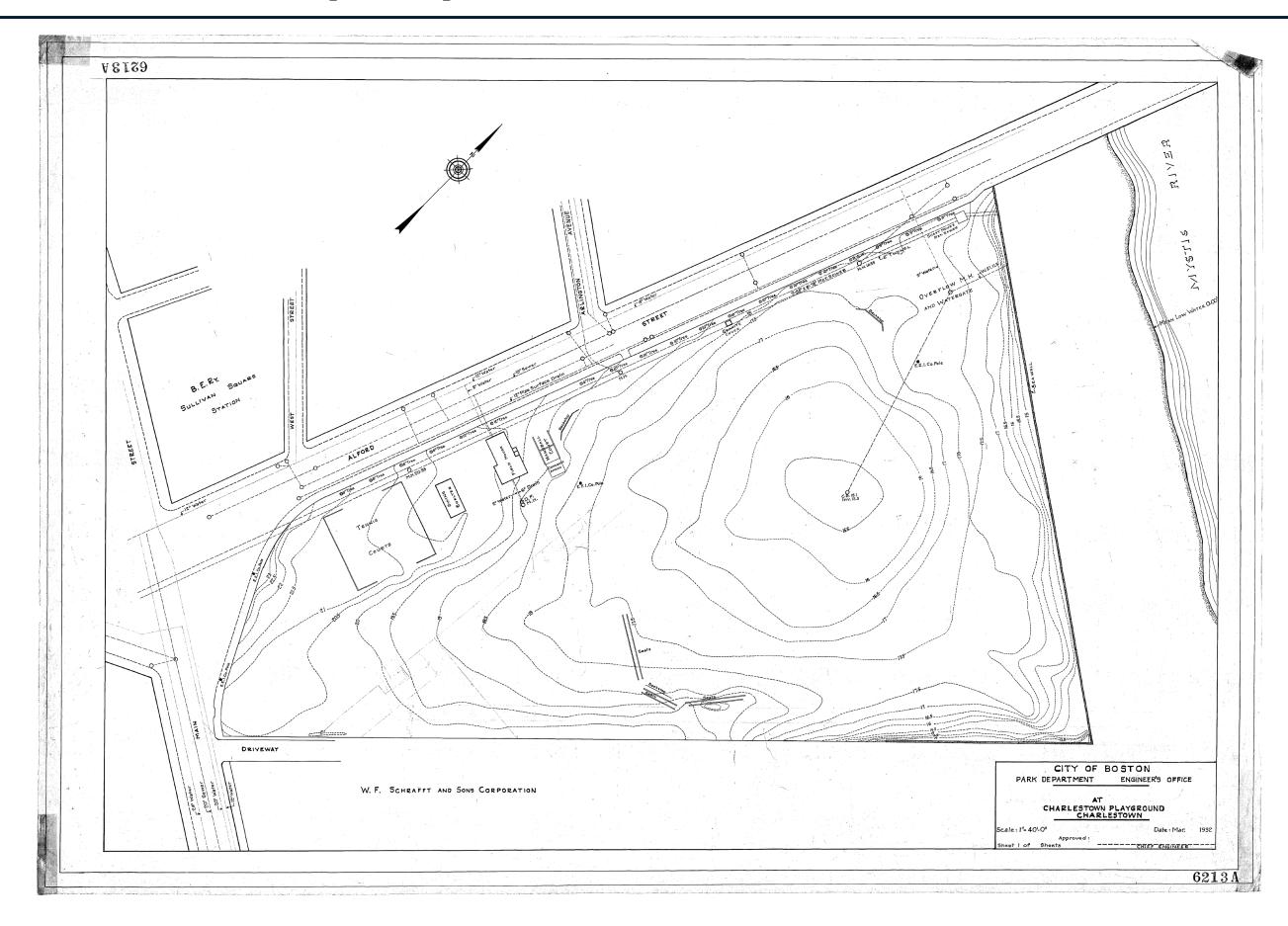
RYAN PLAYGROUND PARK TIMELINE



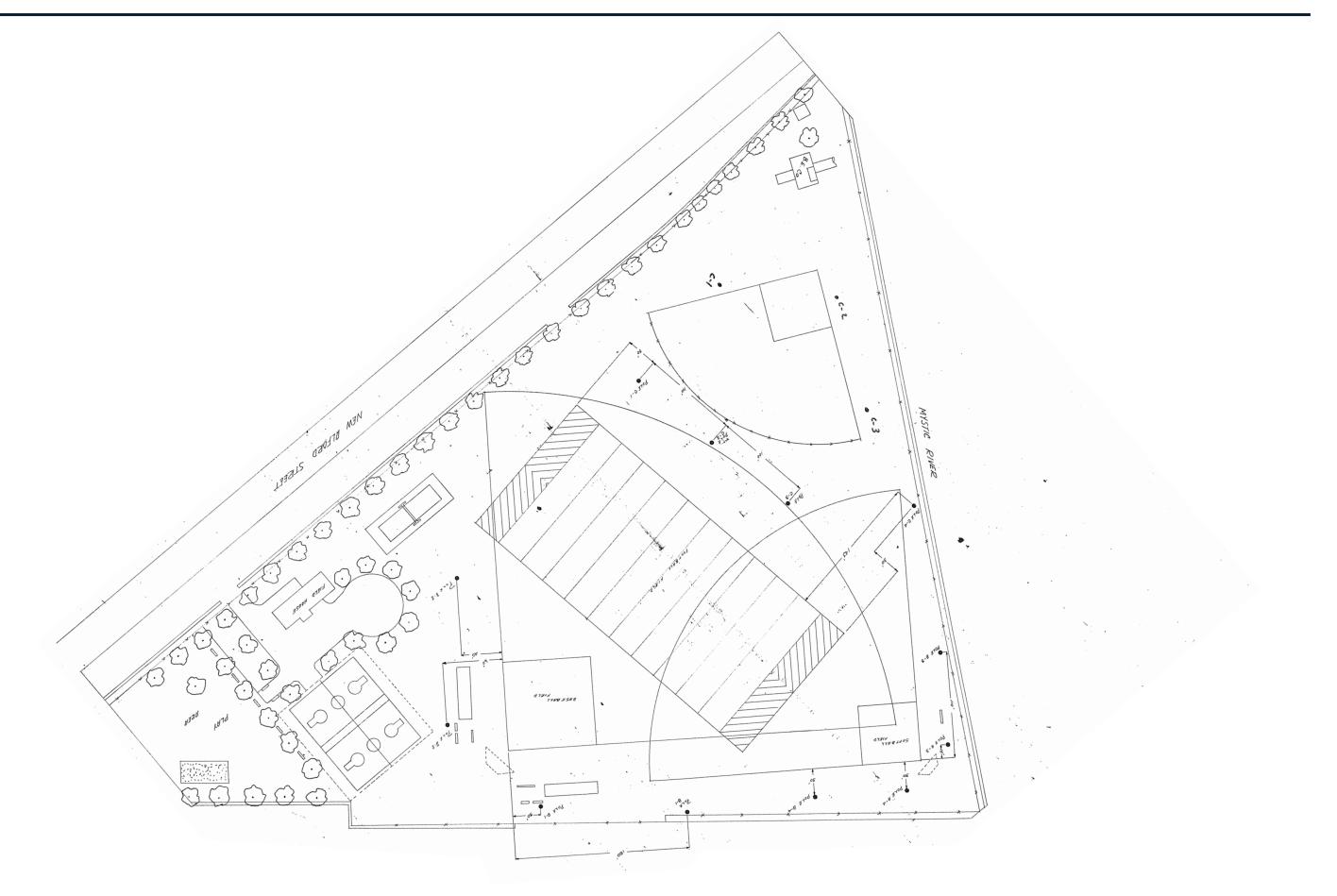
PARK TIMELINE (1901)



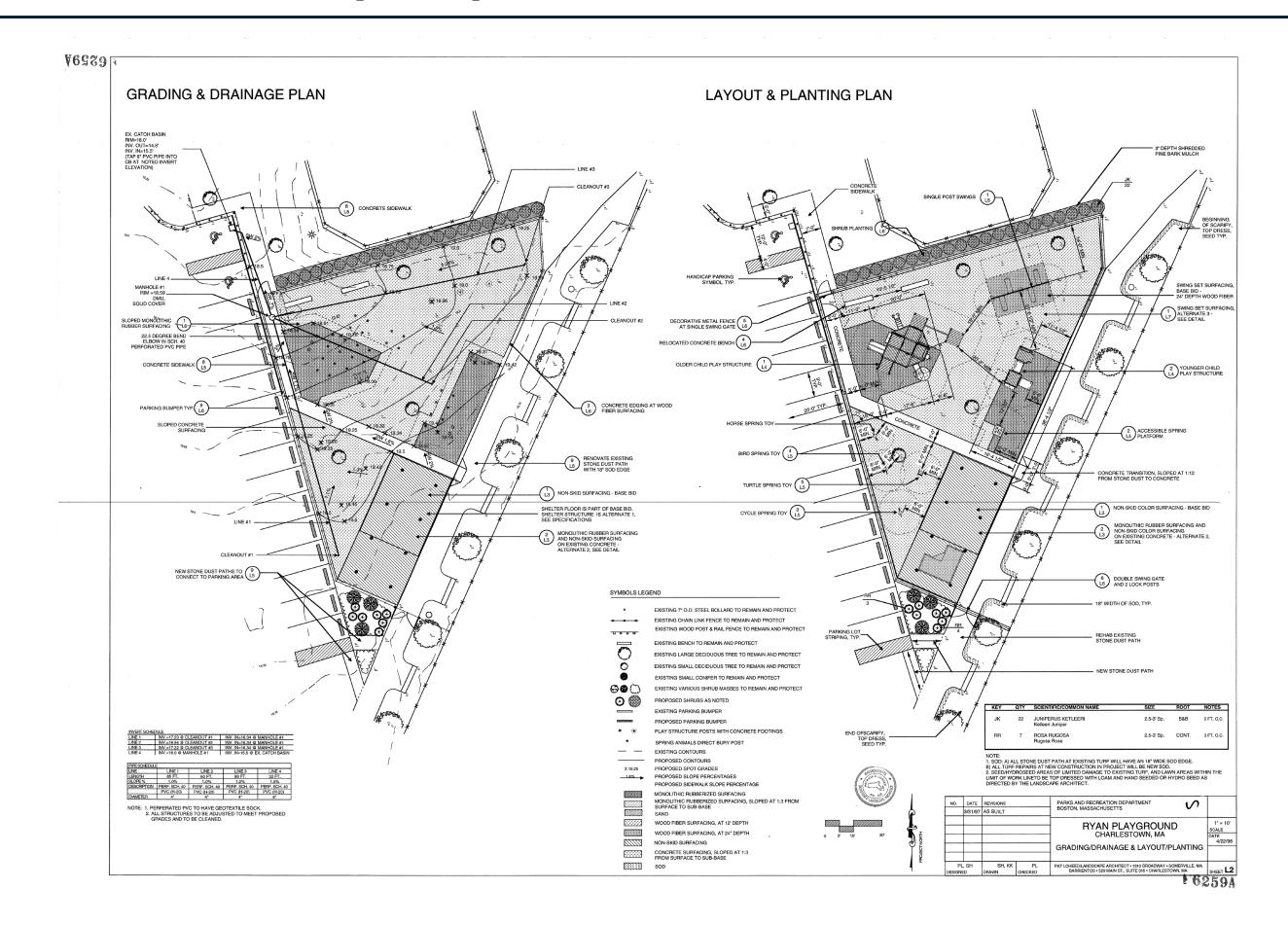
PARK TIMELINE (1932)



PARK TIMELINE (1969)



PARK TIMELINE (1996) (PLAYGROUND)



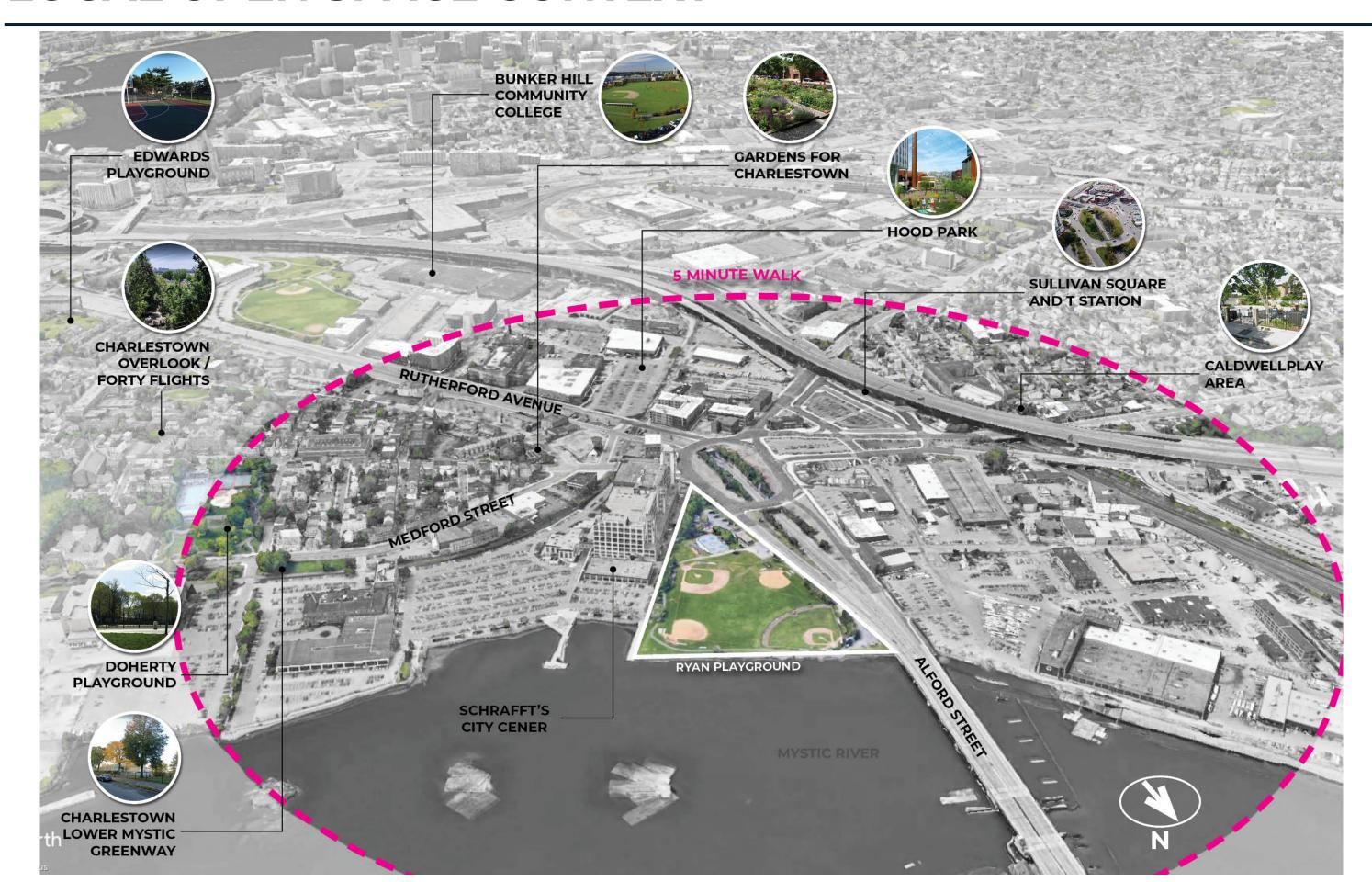
PARK TIMELINE (CURRENT)



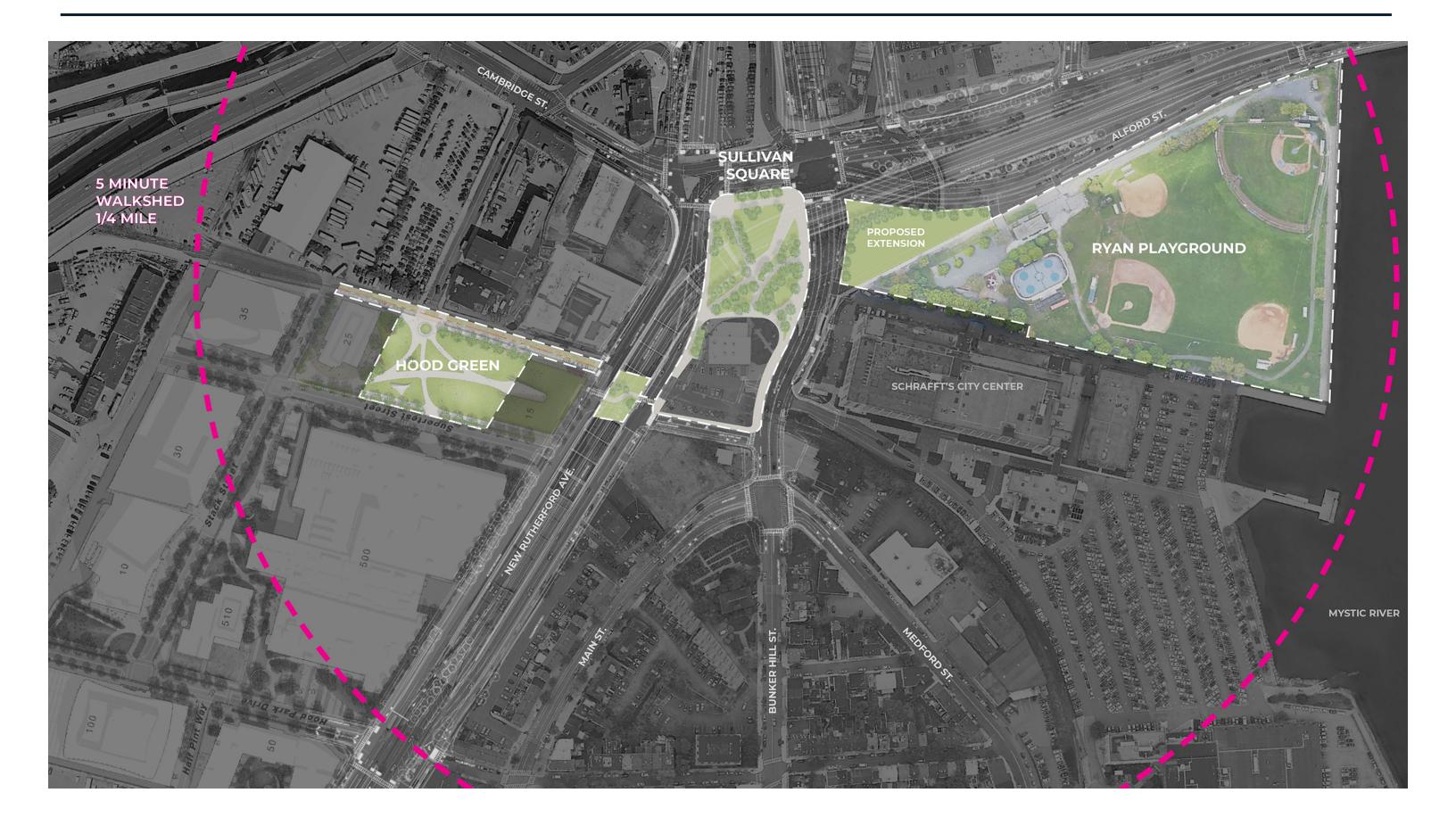
CHARLESTOWN OPEN SPACE CONTEXT



LOCAL OPEN SPACE CONTEXT



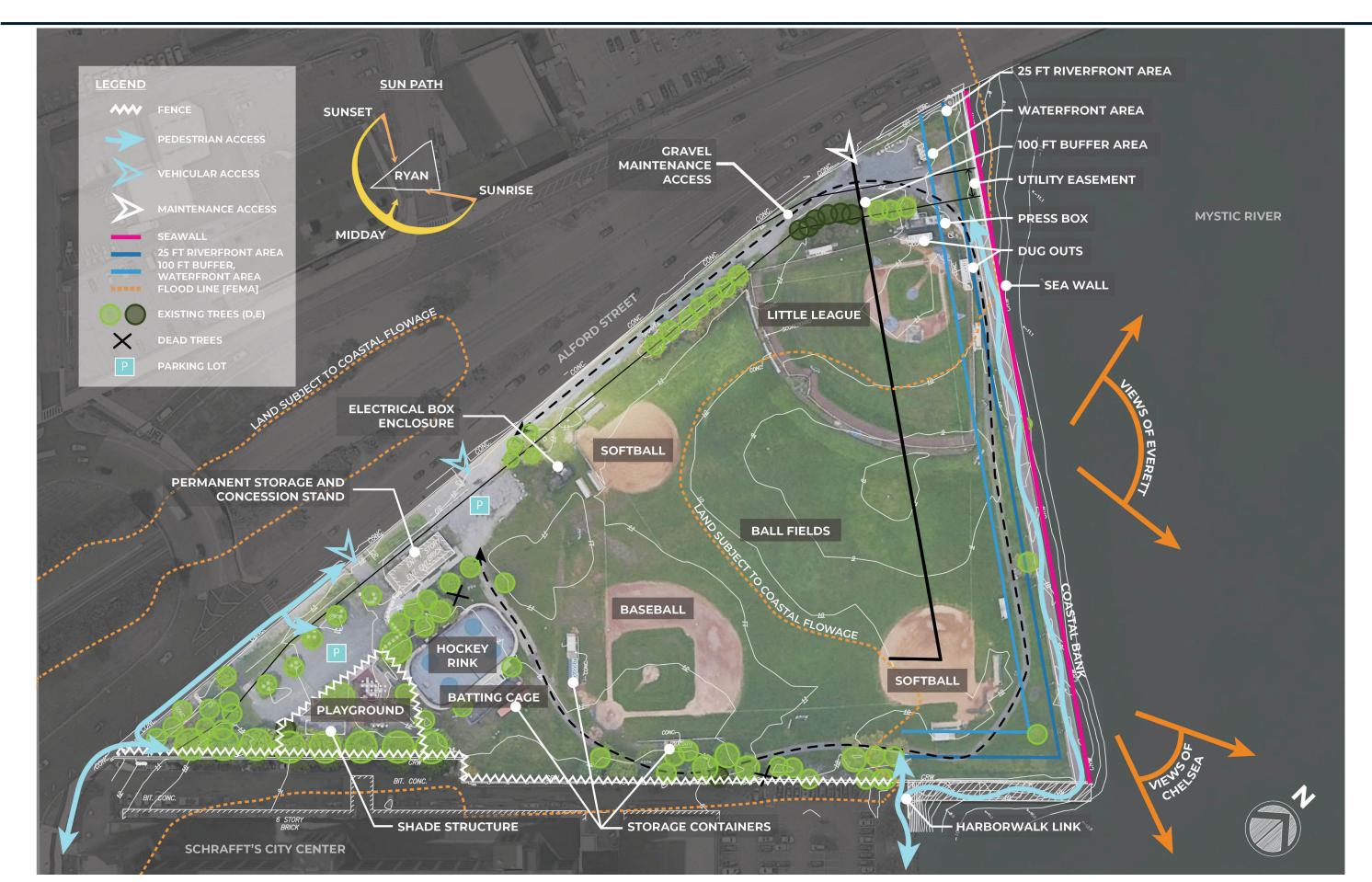
ADJACENT PROJECTS



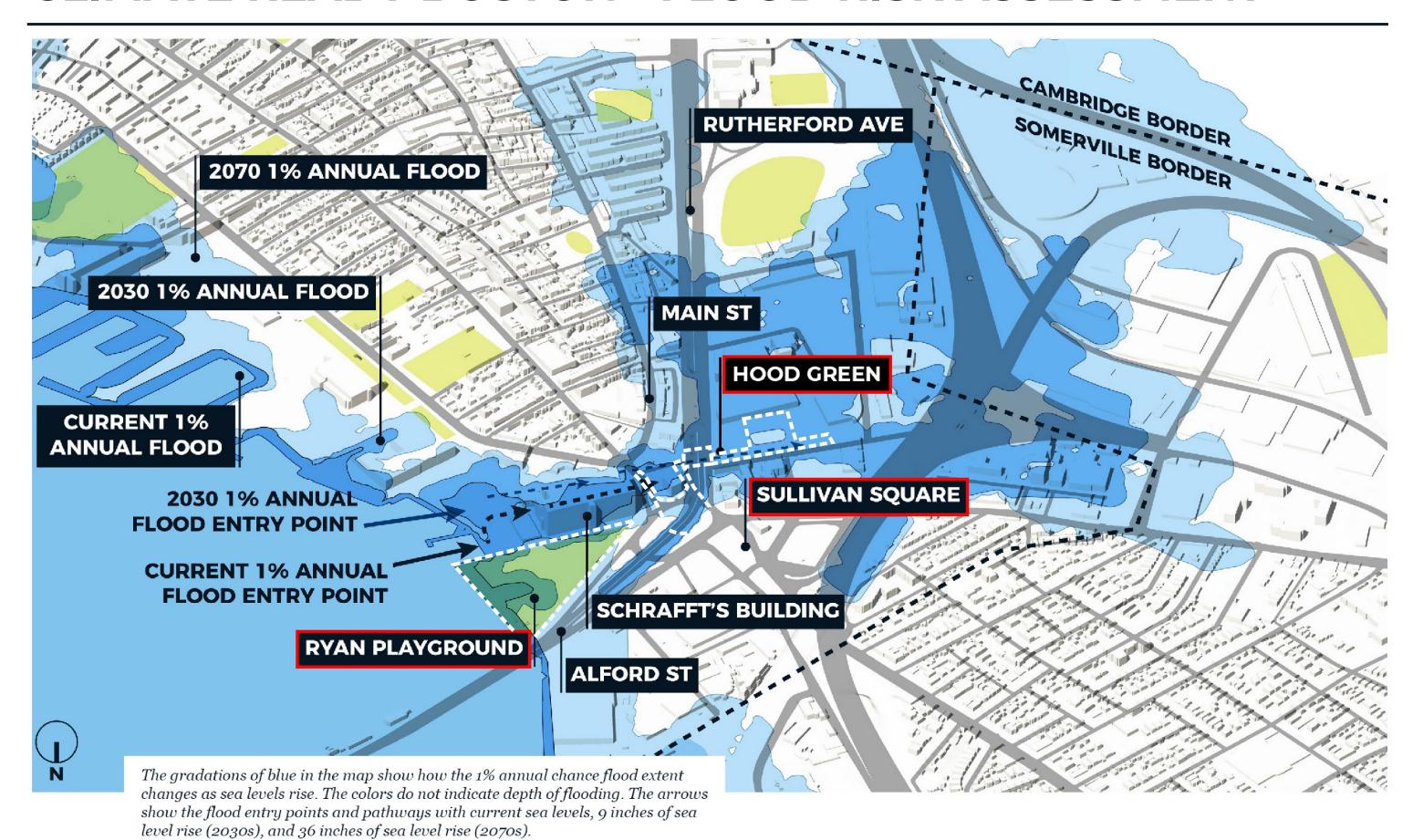
RYAN PLAYGROUND - PROPOSED EXTENSION



EXISTING SITE ANALYSIS

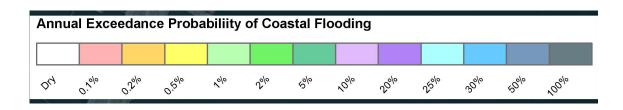


CLIMATE READY BOSTON - FLOOD RISK ASSESSMENT



FLOOD RISK ASSESSMENT

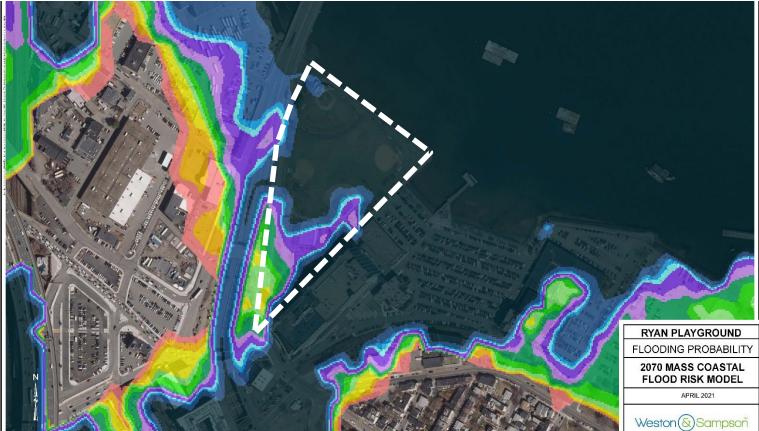
2030

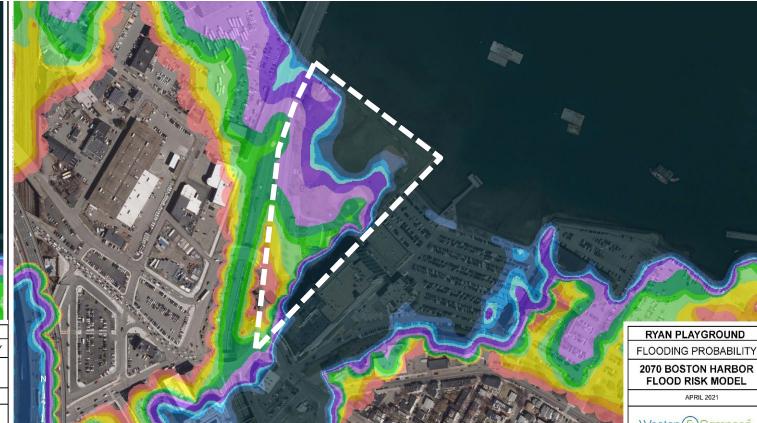


MASS COASTAL FLOOD RISK MODEL

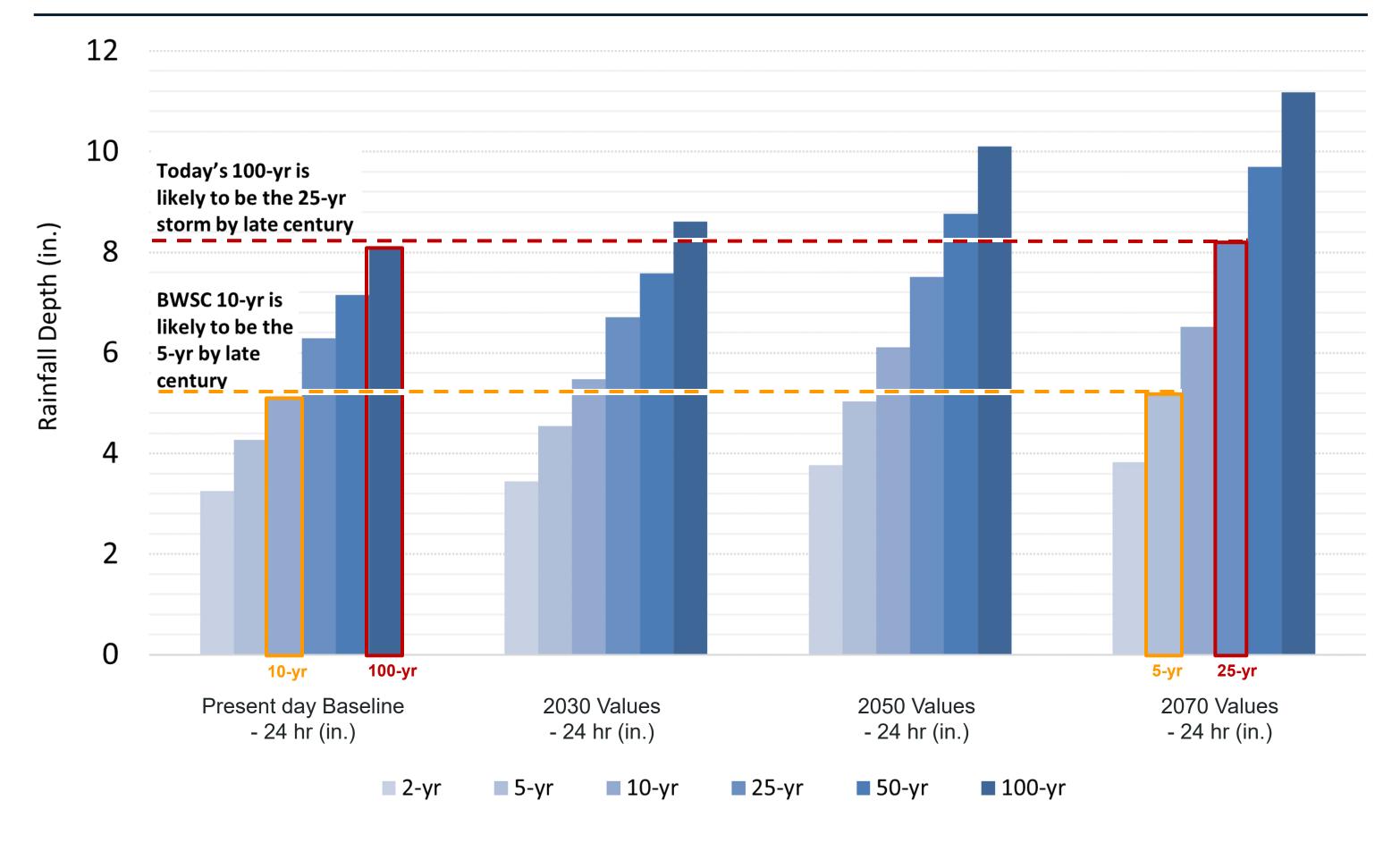
BOSTON HARBOR FLOOD RISK MODEL








FLOOD RISK ASSESSMENT (NOAA)




ACTIVE RECREATION












PARK EDGES

















PLAYGROUND













CIRCULATION














STRUCTURES














WATERFRONT PARKS









WATERFRONT PARKS









LISTENING & DISCUSSION

Help us build great parks. Let us know what matters to you.



Next Meeting: December 2021

Keep up to date by checking our Project Page:



boston.gov/ryan-playground

Take our survey!



Ryan Playground - Community Survey

