# **MASSACHUSETTS AVENUE BETTER BIKE PROJECT**

# **FINAL DESIGN**

**JUNE 2021** 

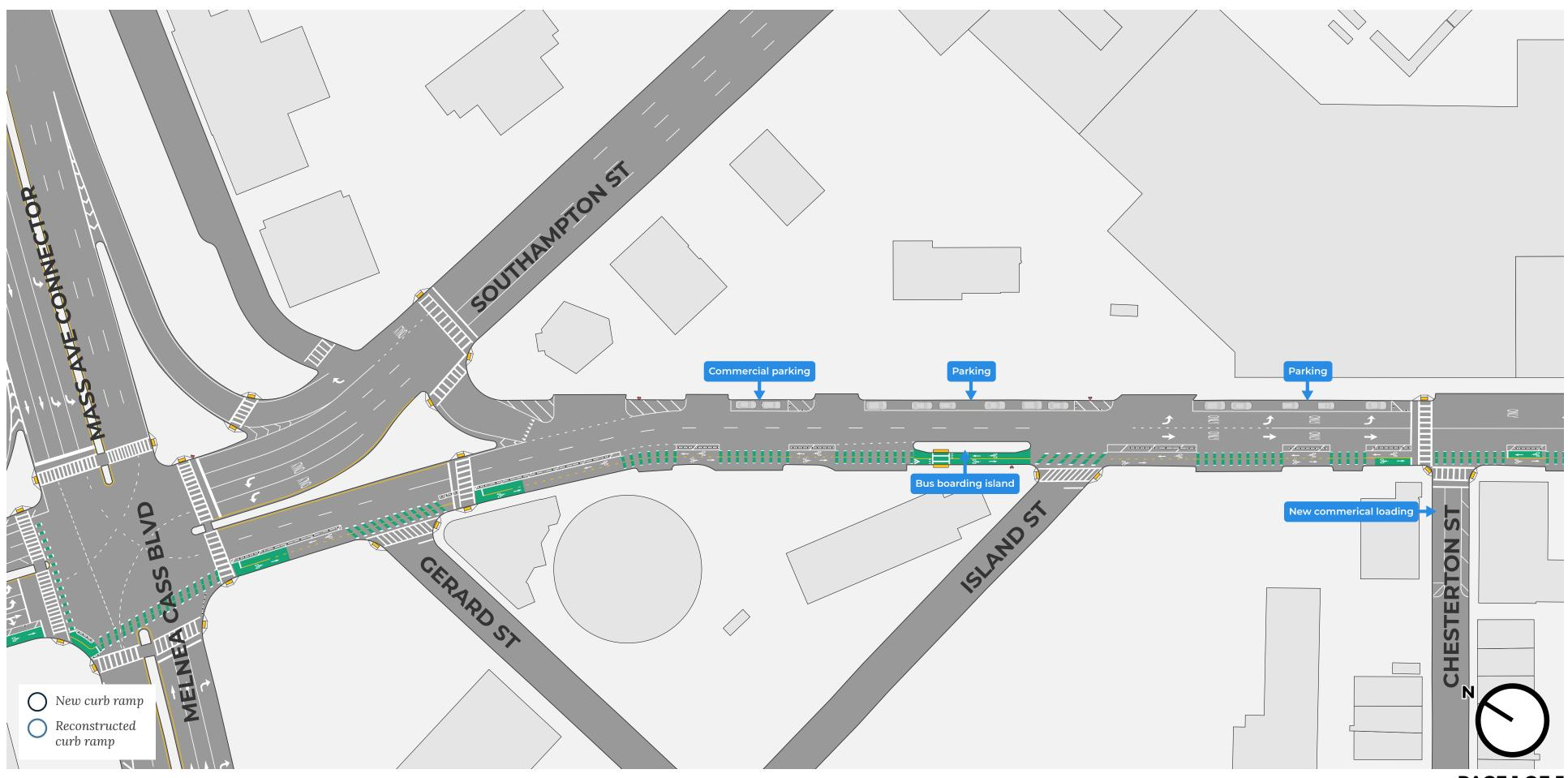
#### CONTACT THE PROJECT TEAM

jennifer.rowe@boston.gov 617-635-4680 boston.gov/mass-ave-south



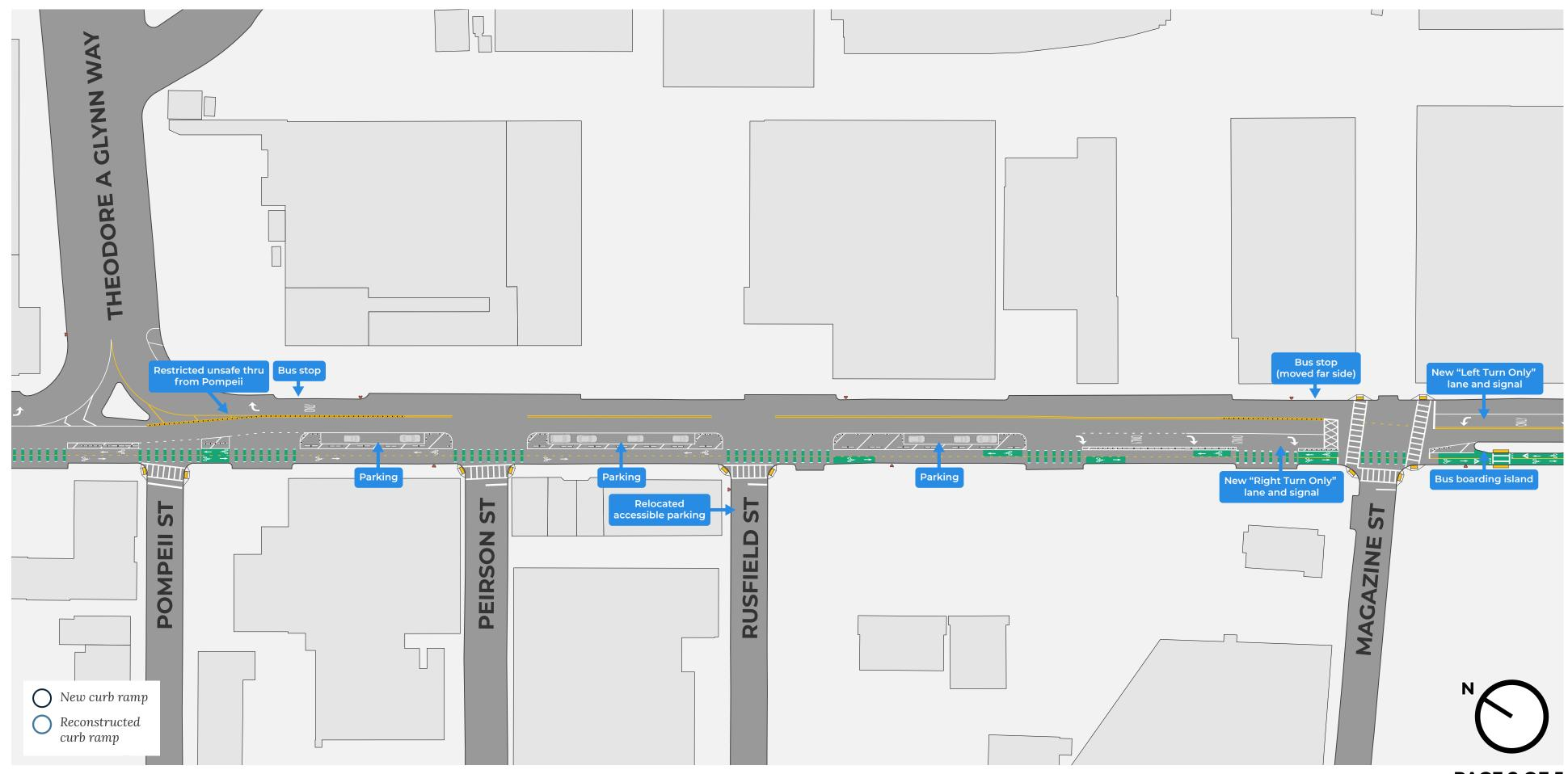


BOSTON TRANSPORTATION DEPARTMENT Greg Rooney, Commissioner



This rendering is for illustrative purposes only and is not intended for construction. It contains features that are not drawn to scale.

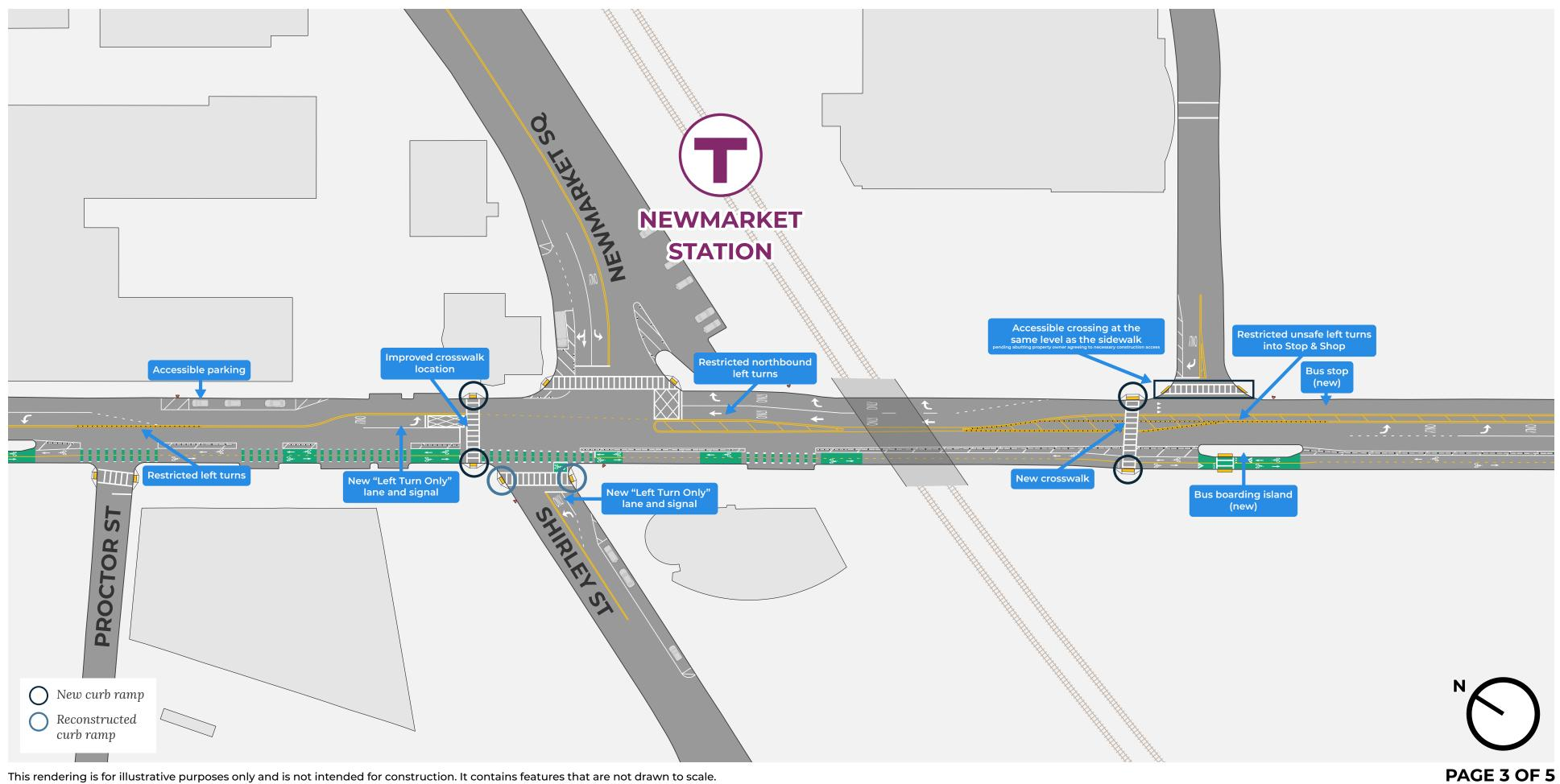
# MELNEA CASS BLVD TO THEO GLYNN WAY



This rendering is for illustrative purposes only and is not intended for construction. It contains features that are not drawn to scale.

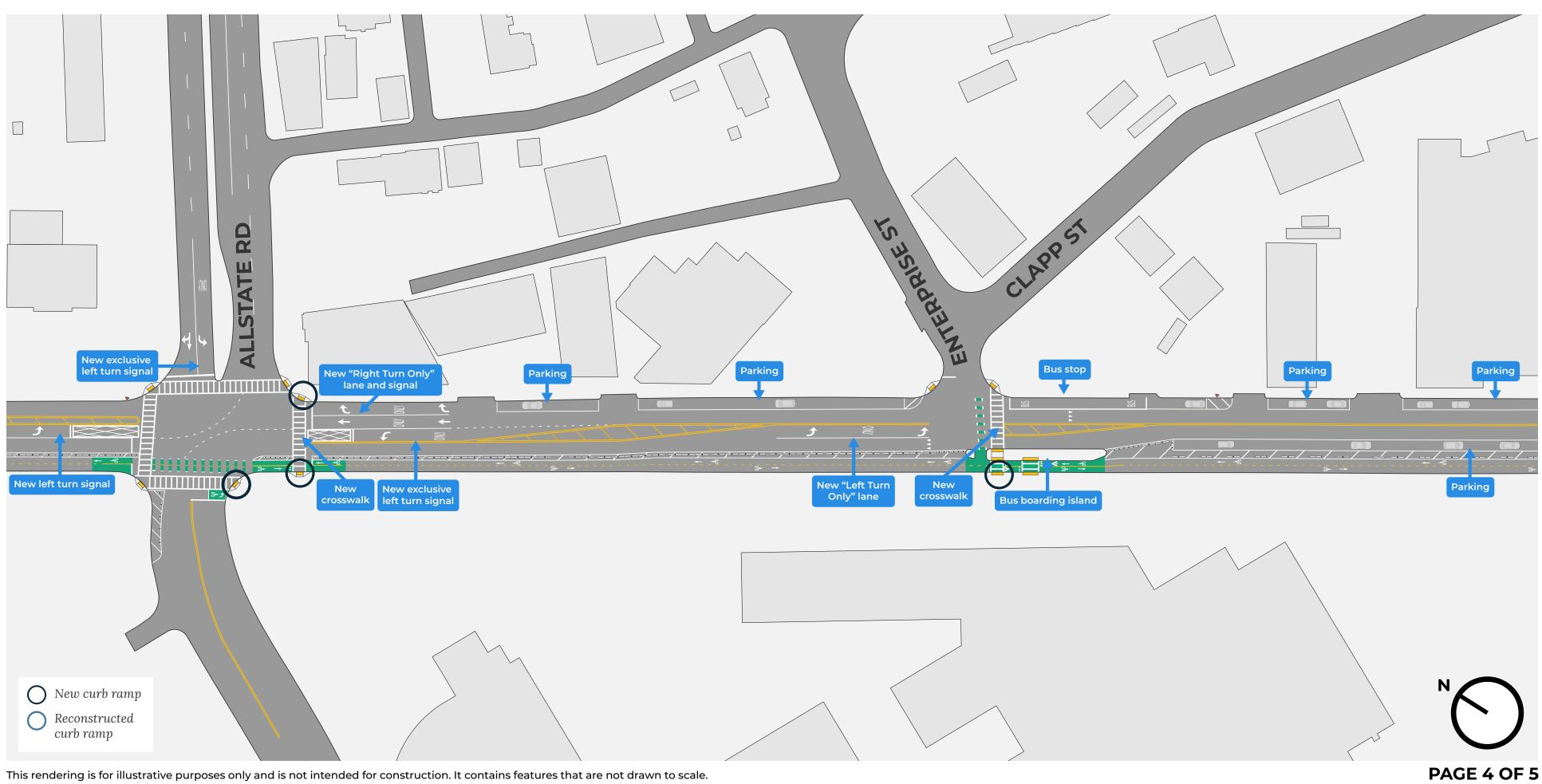
# THEO GLYNN WAY TO MAGAZINE ST

PAGE 2 OF 5

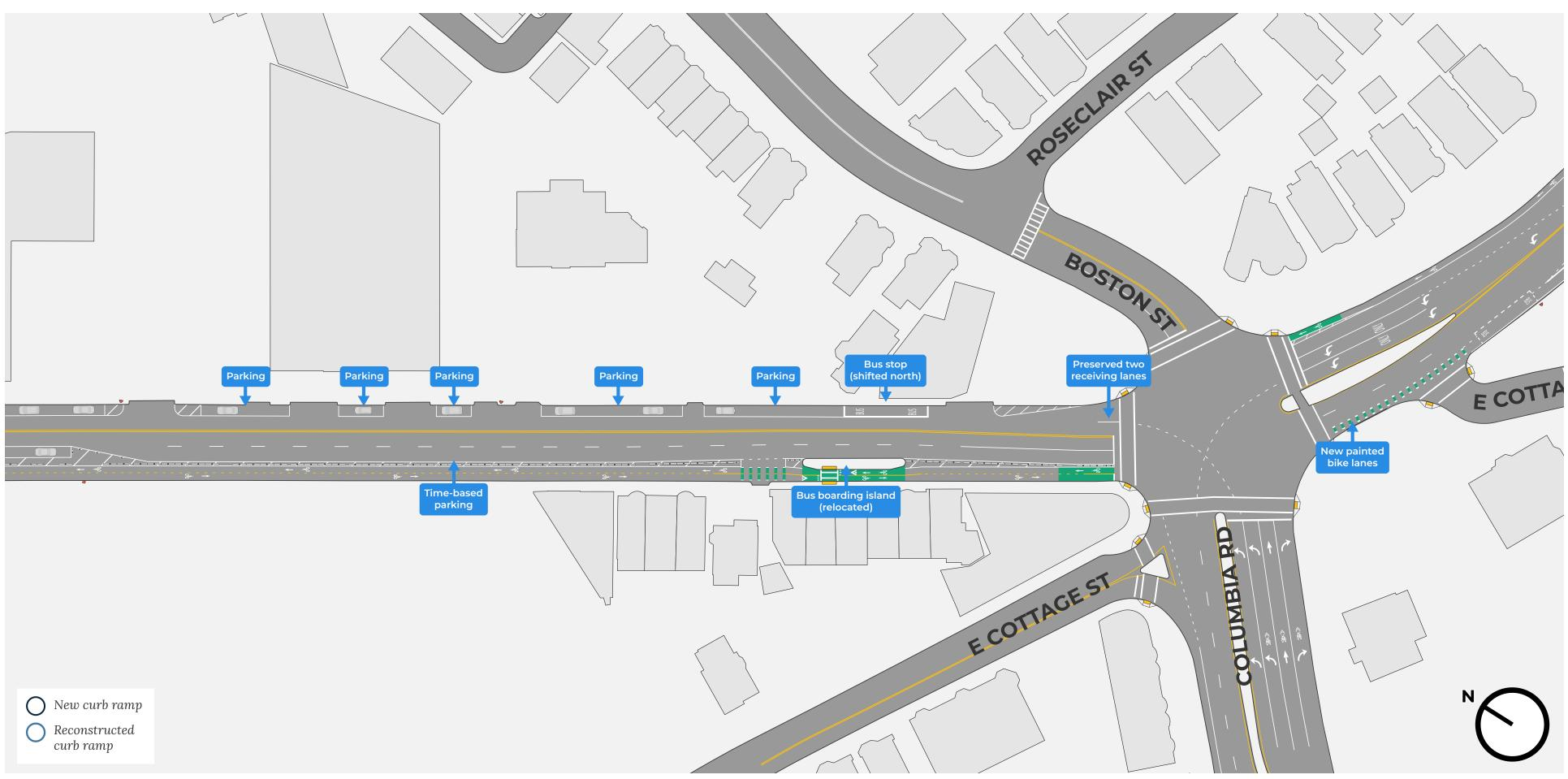


This rendering is for illustrative purposes only and is not intended for construction. It contains features that are not drawn to scale.

#### **PROCTOR ST TO ALLSTATE RD**



## ALLSTATE RD TO CLAPP ST



This rendering is for illustrative purposes only and is not intended for construction. It contains features that are not drawn to scale.

#### 1240 MASS AVE TO COLUMBIA RD