BOSTON COMMON

MASTER PLAN

Landmarks Commission **24 November 2020**

AGENDA:

Project Background

Common-wide Strategies

Areas of Opportunity









Property Owner & Project Proponent



Liza Meyer, RLA Chief Landscape Architect

Nate Frazee, RLA Project Manager



Liz Vizza President

Bob Mulcahy
Director of Parks Case &
Capital Projects





Gene Bolinger, RLA Vice President

Cheri Ruane, RLA Vice President













FRIENDS
PUBLIC GARDEN

Park Steward

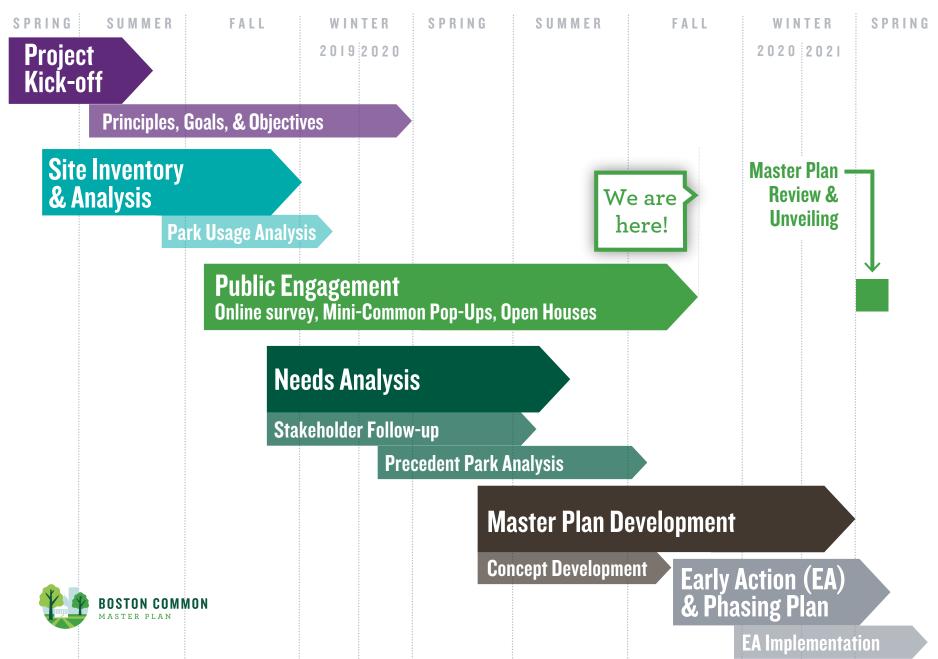
& Project Proponent







PROJECT SCHEDULE



GUIDING PRINCIPLES



MANY THINGS TO ALL PEOPLE



DESTINATION AND CROSSROADS



HISTORIC AND CONTEMPORARY



BALANCE PARK USE AND CARE



CHAMPION RESILIENT STRATEGIES



WHAT WE HEARD

PARK MAP / HANDOUT

INTERNAL WALKING ROUTES

DESTINATION & NOTJUST A CUT THROUGH

PICNIC AREAS

BETTER FOOD **OPTIONS** NO SMOKING/ **DESIGNATED** SMOKING AREA

MORE LOCAL

IMPROVE **MORE** SAFETY/ SECURITY RESTROOMS

SPLASH **FEATURES AT FROGPOND**

LIGHTING / VISIBILITY AT NIGHT

BIKE LANE AT PARK PERIMETER

IMPROVE PAVEMENT

ART

ADA **ACCESSIBILITY** FENCED-IN **DOG PARK**

WAYFINDING / SIGNAGE

KFFP THF COMMONFREE

> NATURAL PLAY / TREE HOUSE

MORE **TREES**

EVENTS TO PROMOTE SENSE OF COMMUNITY & YOUTH **ENRICHMENT**

BETTER LAWN

BETTER BENCHES / MORE SEATING **OPTIONS**

MORE FREE **EVENTS**

SEASONAL/ HOLIDAY INSTALLATIONS & ACTIVITIES

BIGGER **PLAYGROUND**

> **MORE SHADY PLACES TO SIT**



AREAS OF OPPORTUNITY

CENTER CORE

King Boston Memorial
Frog Pond and Pavilion
Tadpole Playground
Visitor Information Center and Plaza
Accessibility at Parkman Bandstand and Venue Upgrades
Earl of Sandwich Plaza improvements

RECREATION

Sports Fields Upgrades and Reconfiguration Tennis Court Realignment Enclosed Dog Park

ENTRANCES

Beacon and Charles Street Entrance Charles Street Mid-Block Crossing at Mayor's Walk Park Street Plaza Boylston Street Station Plaza General Entrance Upgrades





FROG POND AND PAVILION



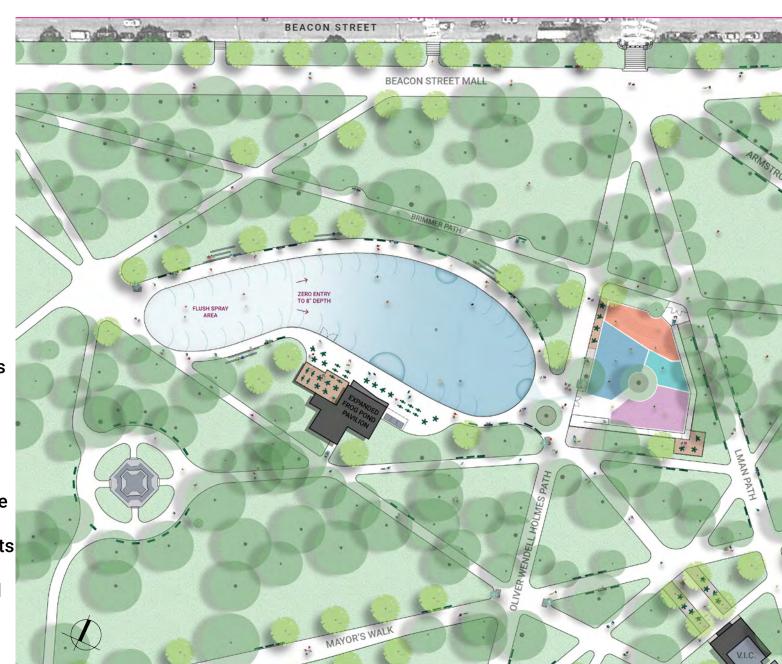






FROG POND AND PAVILION


- Expand the Frog Pond Pavilion with added amenities
- Plant trees to increase shade
- Expand the children's playground with diverse play opportunities
- Expand seating options
- Provide support infrastructure for multiseason events and flexible programmed use







VISITOR INFORMATION CENTER









VISITOR INFORMATION CENTER

- Invest in visitor resources and amenities; expand the V.I.C. building footprint
- Establish a pedestrian connection between the V.I.C. and Mayor's Walk
- Provide pathway connections to the forthcoming King Memorial
- Expand seating options for increased convenience
- Increase parkwide wayfinding





ENTRANCES

ENTRANCES

Beacon and Charles Street Entrance Charles Street Mid-Block Crossing at Mayor's Walk Park Street Plaza

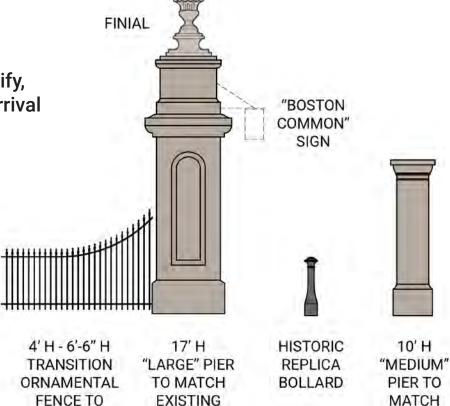
MATCH

EXISTING

Boylston Street Station Plaza General Entrance Upgrades

RECOMMENDATIONS:

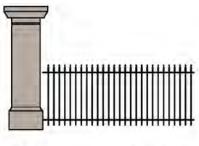
 Coordinate, clarify, and celebrate arrival at the Common



EXISTING

8' H "SMALL" PIER TO MATCH EXISTING

* Each gateway will receive a combination of some or all of these elements depending on what type of gateway it is: major, intermediate, or minor



4' H ORNAMENTAL FENCE TO MATCH EXISTING

BEACON & CHARLES STREET ENTRANCE









BEACON & CHARLES STREET ENTRANCE

- Enhance
 pedestrian arrival
 with historic based gateway
 and paving
- Limit vehicular access with a controlled gate entry
- Improve accessibility
- Restore historic tree allée along Beacon Street Mall
- Upgrade vending support infrastructure
- Increase parkwide wayfinding
- Ensure bike safety with oneway bike lane



CHARLES STREET MIDBLOCK ENTRANCE









CHARLES STREET MIDBLOCK ENTRANCE

- Enhance pedestrian arrival with historic based gateway and paving
- Restore formal tree allée on Mayor's Walk
- Upgrade vending support infrastructure
- Increase parkwide wayfinding
- Provide new restroom facility adjacent to the Athletic Fields
- Ensure bike safety with oneway bike lane



PARK STREET PLAZA









PARK STREET PLAZA

