

RINGER PARK COMPREHENSIVE PLAN

October 20, 2020 Boston Parks and Recreation

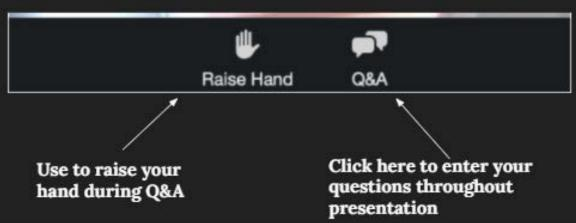


How to use Zoom Webinar

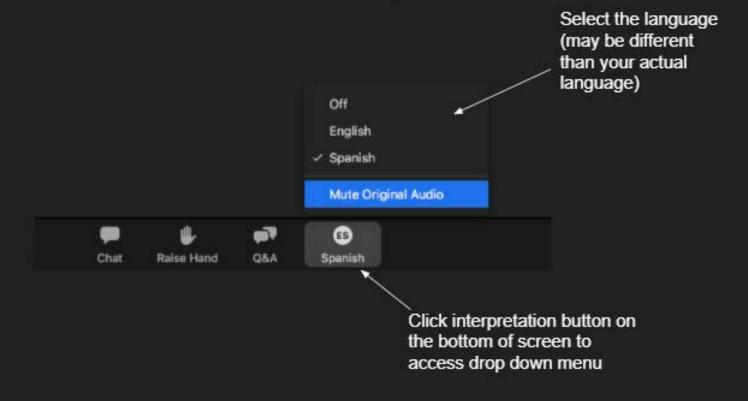
Please note during this presentation, attendees can see the presenters but we can't see you. Here is how you can participate during the question and answer part of the presentation.

Joining via Phone? (dial) *9 to raise hand *6 to unmute/mute

Joining via web (i.e computer, tablet, etc?)



How to access Interpretation









PROJECT STATUS/RECAP







PROJECT TEAM

Cathy Baker-Eclipse

Project Manager cathy.baker-eclipse@boston.gov or 617-961-3058

Christine Brandao

Outreach Coordinator, External Affairs christine.brandao@boston.gov or 617-961-3006

Kyle Zick

Principal, Kyle Zick Landscape Architecture, Inc.

Danielle D. Desilets

Senior Associate, Kyle Zick Landscape Architecture, Inc.

Conor Newman

Office of Neighborhood Services conor.newman@boston.gov or 617-635-2678



CITY OF BOSTON PRIORITIES

- Expanding walkable access to parks
- Addressing equity
- Climate resilience
- Health
- Housing and community building



PARK & RECREATION GOALS

- Accessible and available to all
- Diverse, balanced, and efficient mix of uses
- Meaningful and inclusive community engagement
- Adaptive and resilient landscapes
- Promote connections



RINGER PARK COMPREHENSIVE PLAN SCOPE OF WORK

 Plan for long-term and short-term improvements for the entire park





PROJECT OVERVIEW



SURROUNDINGS



PROJECT OVERVIEW

SURROUNDING AMENITIES

Fidelis Way Park: Spray feature, basketball court & playground

Roberts/Hooker St. Playground: Spray feature & playground

McKinney Playground:

Baseball/softball/little league, batting cage, basketball court, street hockey & playground

Penniman Road Play Area: Basketball court & playground

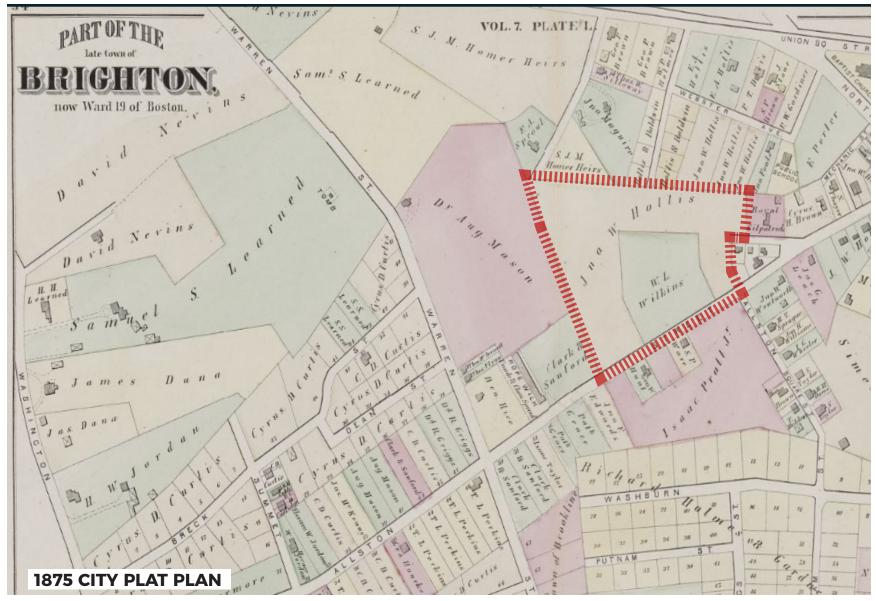
Portsmouth Playground:

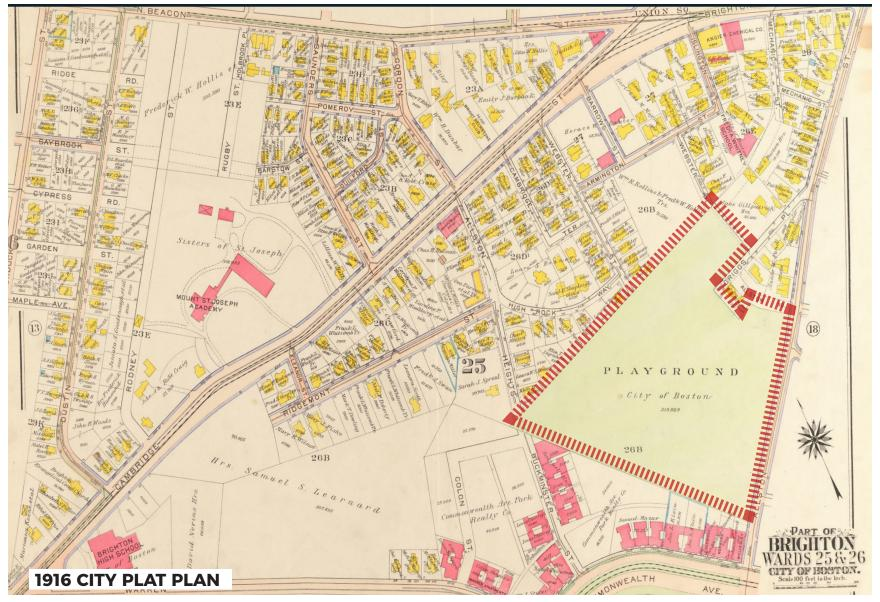
Basketball court, multi-use field, soccer, fitness station, & playground



BIRD'S-EYE VIEW









1923:

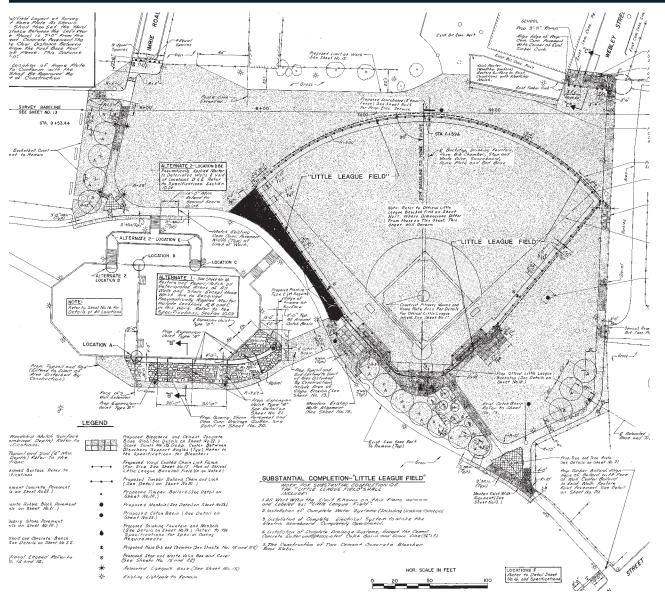
Survey conducted, park included tennis courts, ball field, field house, swings & flagpole

1931:

Park renovated & West End house indicated on plans (see left)

1972:

Renovations to park (basketball courts already replaced 2 tennis courts); field house removed and 2 tot lots added



1977:

Major renovation & reorientation of ball field

1988:

Pathways updated & turnaround added; play space & park entrances renovated

1997:

Updated to ball fields

2005:

Significant improvements to play space with new layout & addition of splash pad and ramp for access

SITE VARIETY





PLAYGROUND







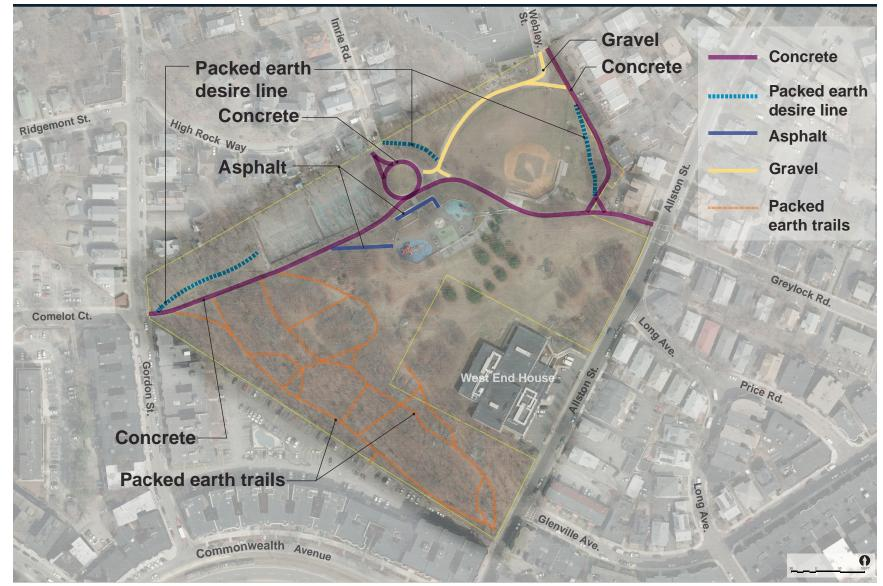
PARK USE



PARK USE



PATHS



PATHS





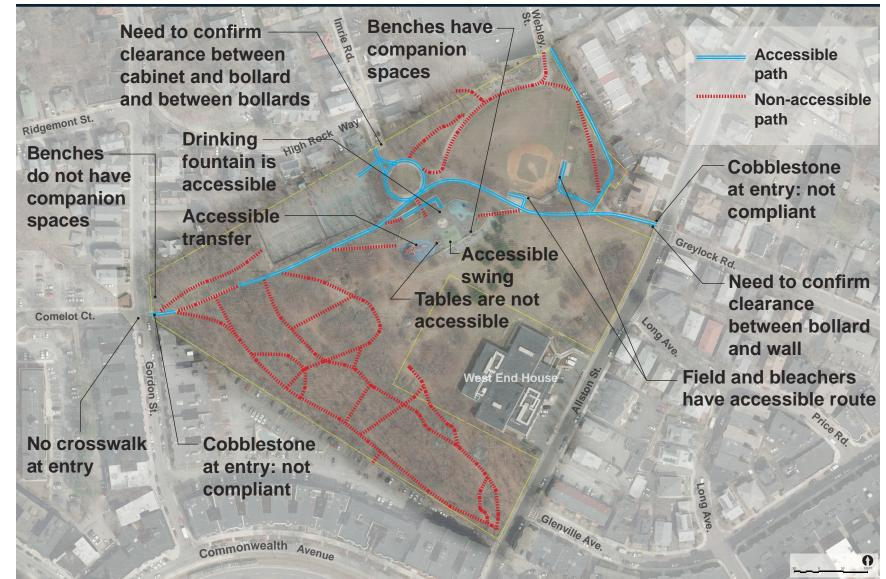


PACKED EARTH DESIRE LINE



PACKED EARTH TRAIL

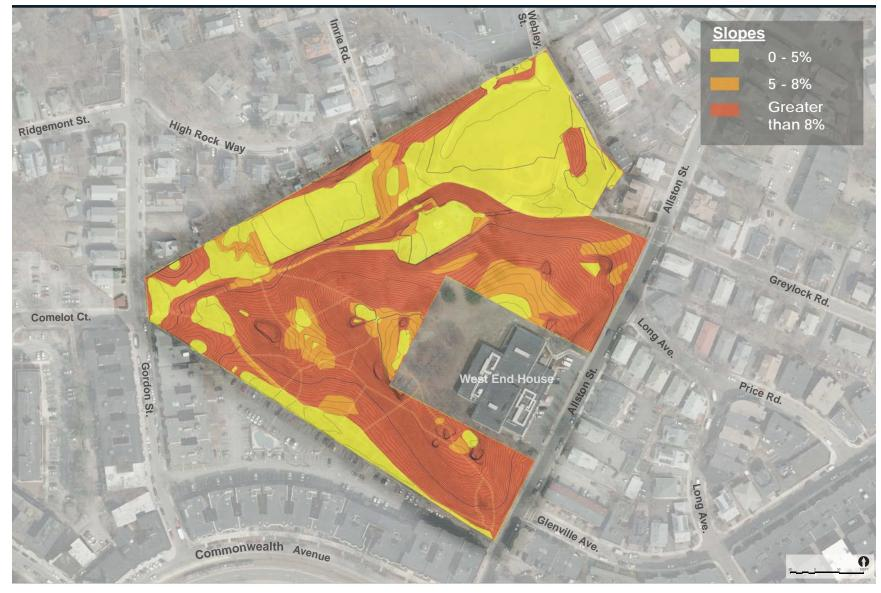
ACCESSIBILITY



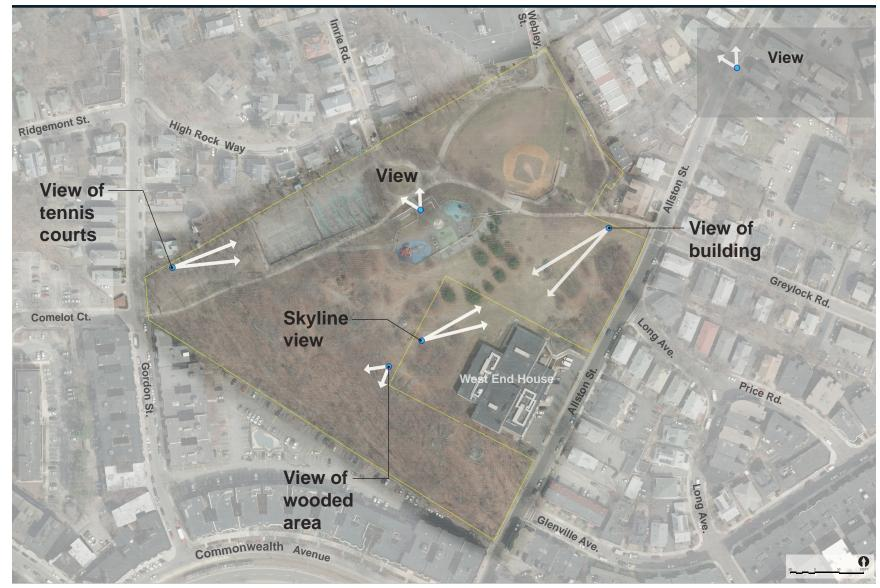
ELEVATION ANALYSIS



SLOPE ANALYSIS



VIEWS



VIEWS



SKYLINE VIEW

VIEW

FURNISHINGS



FURNISHINGS












VEGETATION



PLAY SPACE



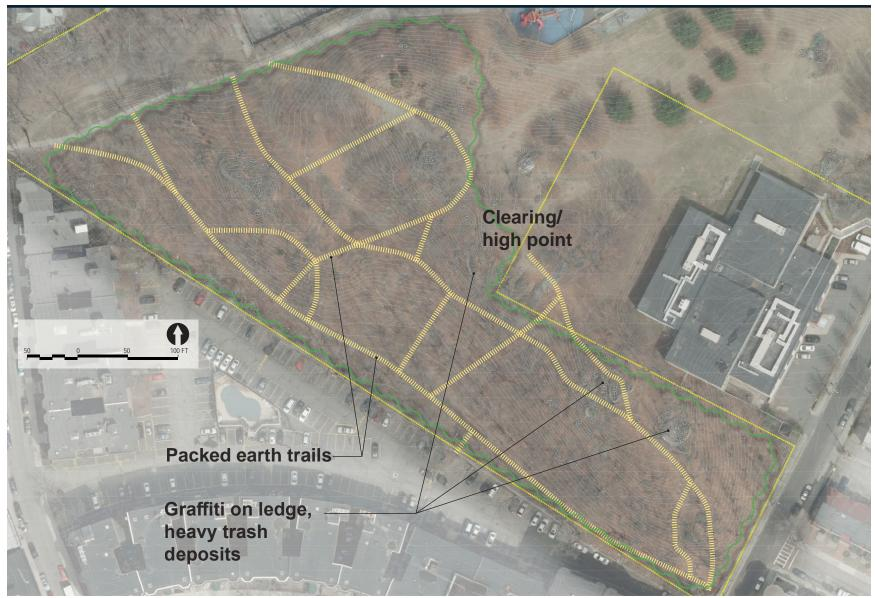
PLAYGROUND







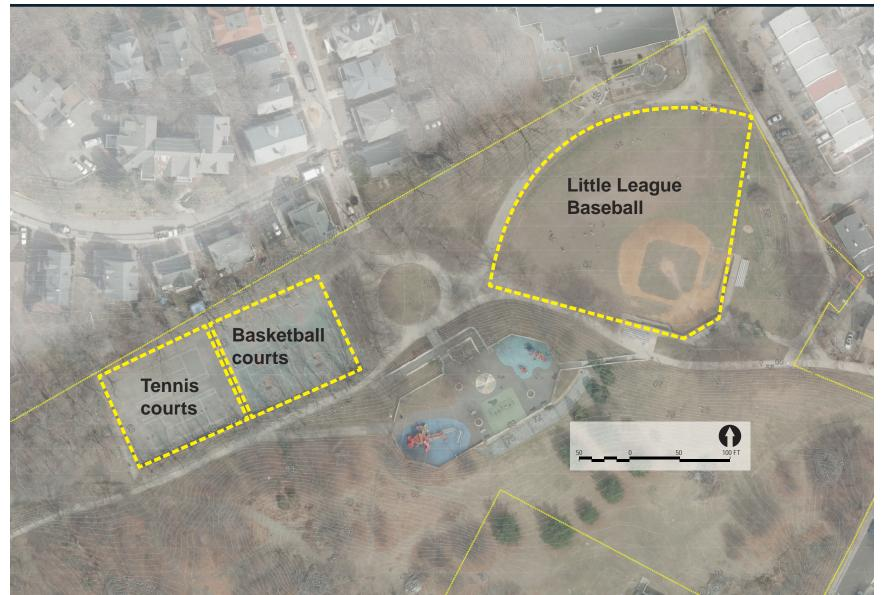
URBAN WILD



URBAN WILD



ATHLETIC FIELD AND COURTS



ATHLETIC FIELD AND COURTS



TENNIS COURT FENCE









ENTRANCES



ENTRANCES




ENTRANCE ON WEBLEY ST.









LIGHTING



LIGHTING



LIGHTING FIXTURE AND EMERGENCY TELEPHONE







NIGHT VIEW APPROACHING PLAYGROUND







NIGHT VIEW AT PATH

LIGHTING



NIGHT VIEW AT PATH APPROACHING PLAYGROUND

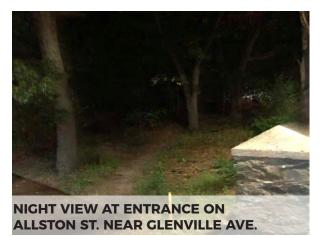


NIGHT VIEW AT PLAYGROUND





NIGHT VIEW AT ENTRANCE ON ALLSTON ST. NEAR GREYLOCK RD.



LISTENING & DISCUSSION

Help us build great parks.

Let us know what matters to you.

Group Agreements for a **Fair, Productive Conversation**

- Be respectful and use respectful language
- Share airtime so everyone gets a chance to be heard
- If you disagree, consider asking a question rather than arguing to prove your point
- It's OK to disagree but don't personalize it. Focus on the idea, not the person.
- Speak up if the process doesn't seem fair
- If you talk about people who are not here, don't use their names
- Speak for yourself, not the group.
- We all share responsibility for making the group productive
- Listen to each other

NEXT STEPS

ON-LINE SURVEY

WEB LINK:

https://www.surveymonkey.com/r/ringermp1

PARK DROP-IN SATURDAY, OCTOBER 24TH 10 AM-12 PM

NEXT PUBLIC MEETING (WINTER)

VISIT PROJECT WEBSITE

WEB LINK:


https://www.boston.gov/departments/parks-and-recreation/ ringer-park-improvements





Scan me with your

RINGER PARK COMPREHENSIVE PLAN



RINGER PARK COMPREHENSIVE PLAN





See the project website for future updates.

For questions, maintenance requests or concerns regarding any of our parks contact 311



October 20, 2020 Boston Parks and Recreation

