

## 217 Albany Street

## **South End Landmark District Commission**

Presented by Samantha Gajewski, National Development Nicole Benjamin-Ma, VHB June 4, 2019



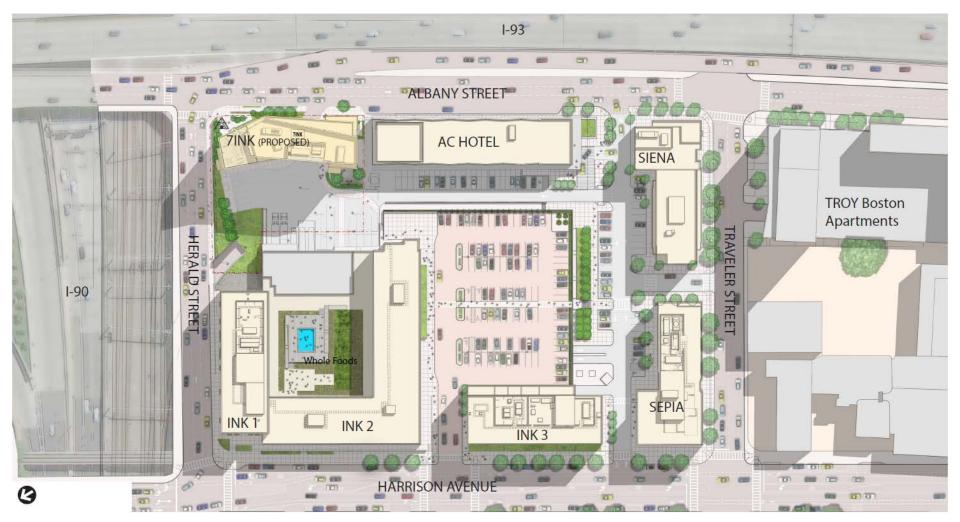


## Transit Insurance Agency Building, 217 Albany: History



- Constructed c. 1960, after urban renewal of "New York Streets"
- Home of Transit Insurance Agency office 1961-2016





CURRENT INK BLOCK BUILDINGS

UNDER CONSTRUCTION

INDER CONSTRUCTION

PROPOSED 217 ALBANY STREET BUILDING

ELKUS MANFREDI





217 ALBANY STREET 4

SITE CONTEXT > BUILDING HEIGHTS









Building Elevations North Elevation



7INK South End - Boston, Massachusetts





Building Elevations -East Elevation





Building Elevations -West Elevation







Building Elevations -South Elevation





## ELKUS MANFREDI



Project Rendering Looking North

7INK South End - Boston, Massachusetts





Project Rendering Looking South







**CROSSING HERALD STREET** 


217 ALBANY STREET NATIONAL DEVELOPMENT > ELKUS MANFREDI ARCHITECTS



ELKUS MANFREDI

Aerial View








View toward Project from Tremont and Herald Streets at northeast comer of district. Dashed line indicates proposed building, located behind existing buildings; solid orange area indicates portion of proposed building visible from this location.



View toward Project from near the East Berkeley and Tremont Street intersection. Dashed line indicates proposed building, located behind existing buildings and trees.



View toward Project from East Berkeley and Washington Streets. Dashed line indicates proposed building, located behind existing buildings.



View toward Project from Peters Park. Dashed line indicates proposed building, located behind existing buildings.