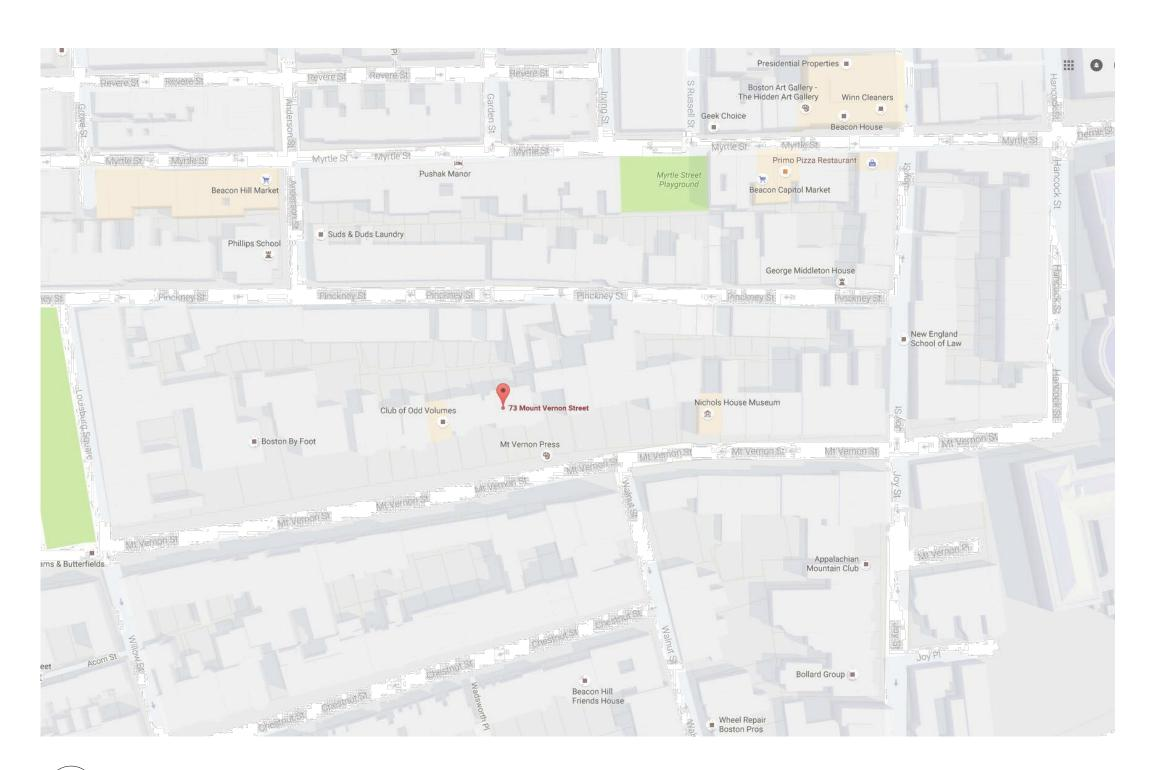
73 MOUNT VERNON STREET BOSTON, MA 02108

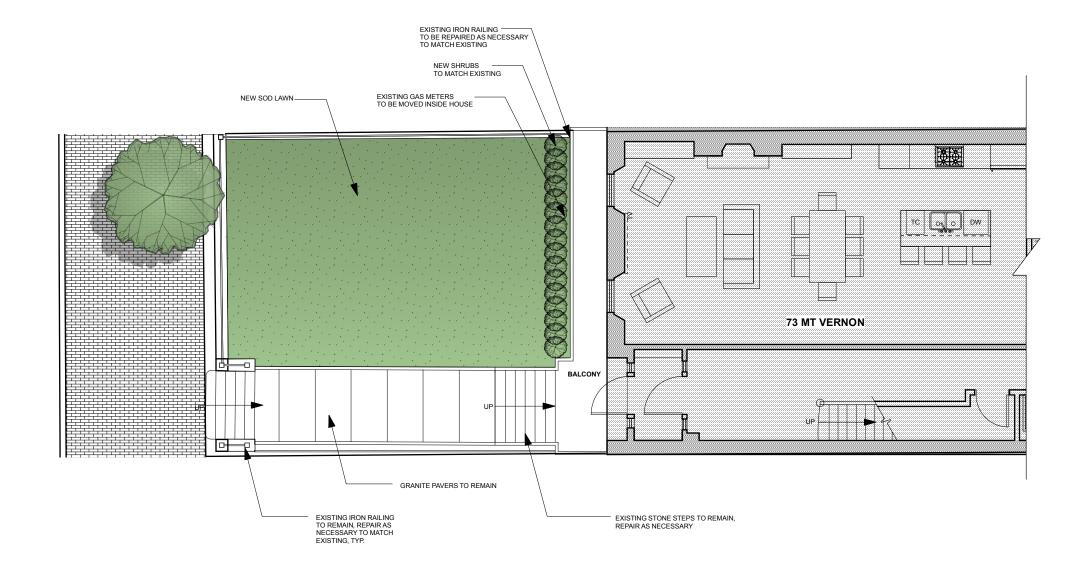
BHAC SUBMISSION 04.26.17

617 . 879. 9100





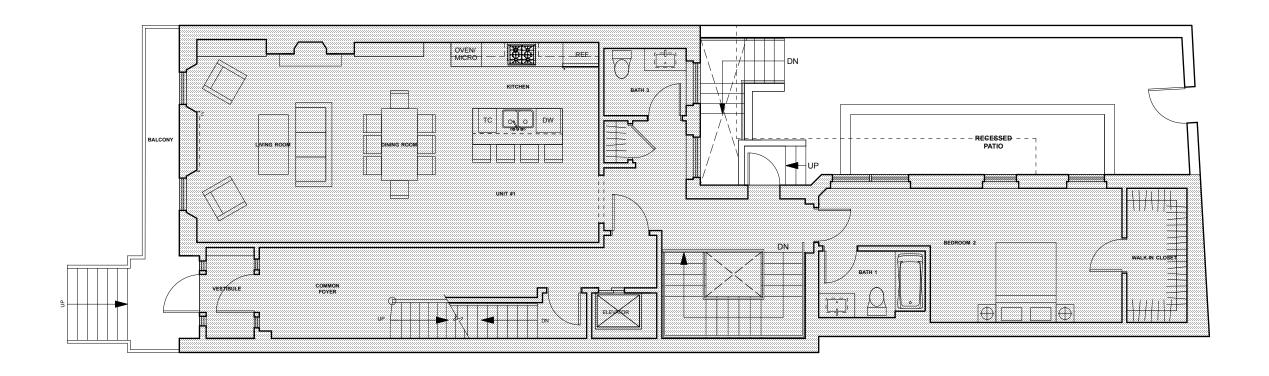
SOUSA design



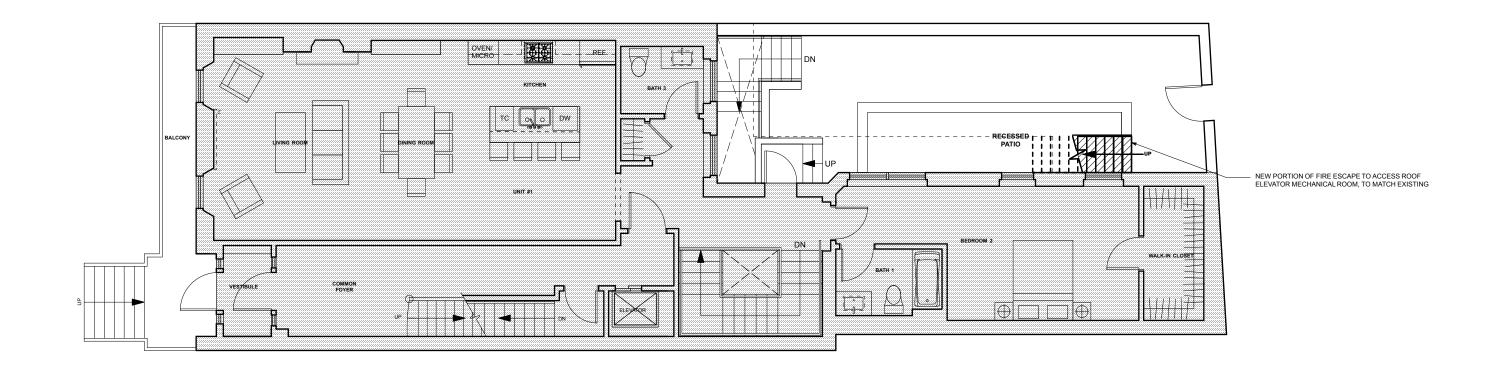
MT. VERNON STREET

PROPOSED LANDSCAPE PLAN
Scale: 1/8" = 1'-0"

SOUSA design Architects

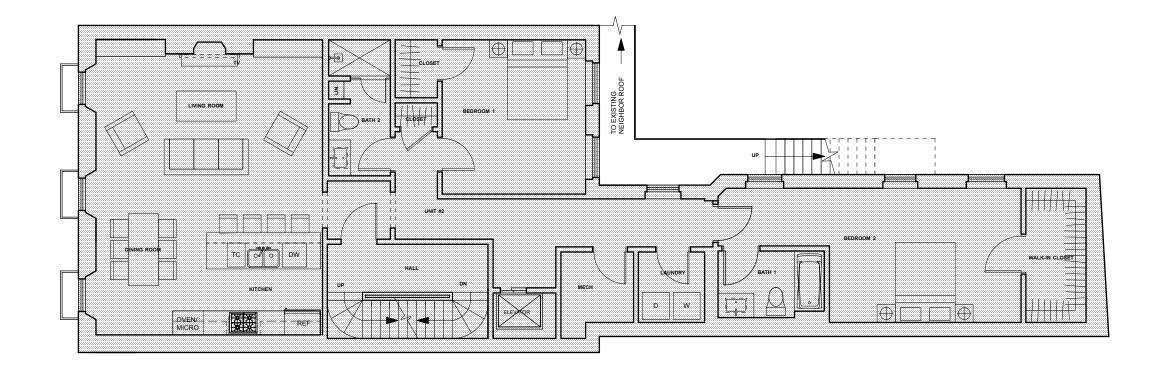




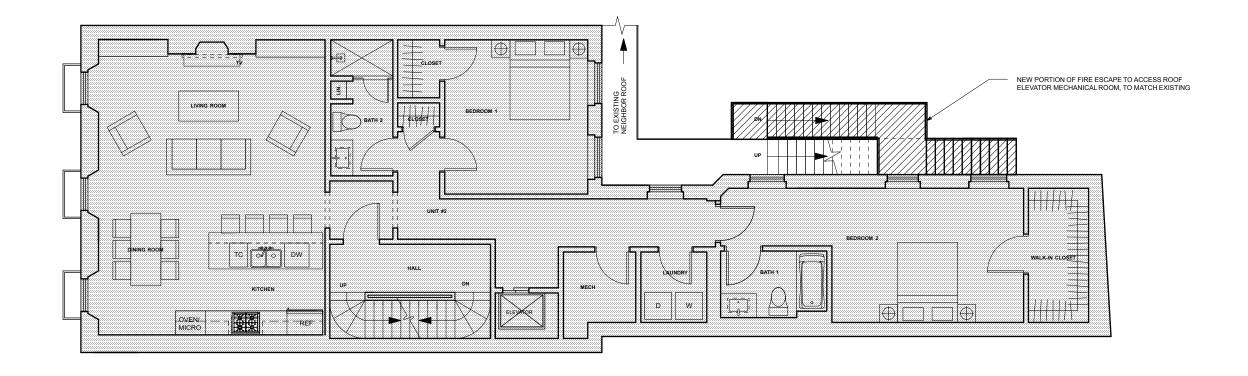




Scale: 1/8" = 1'-0"

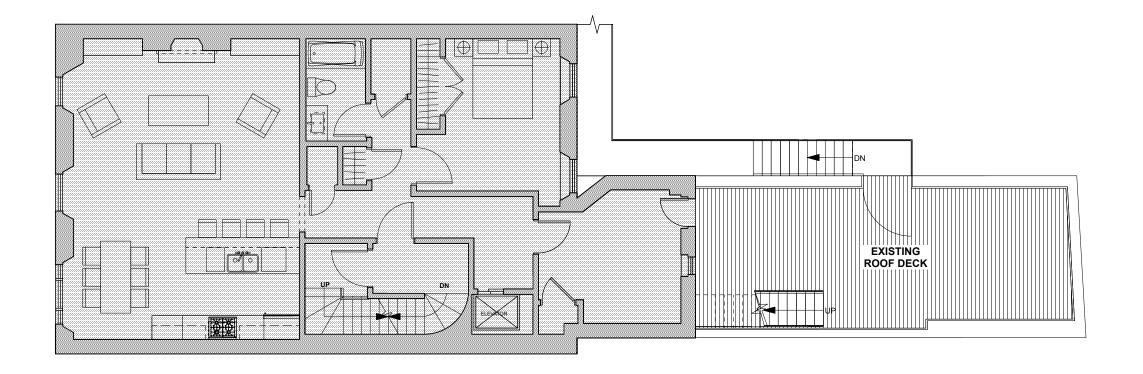




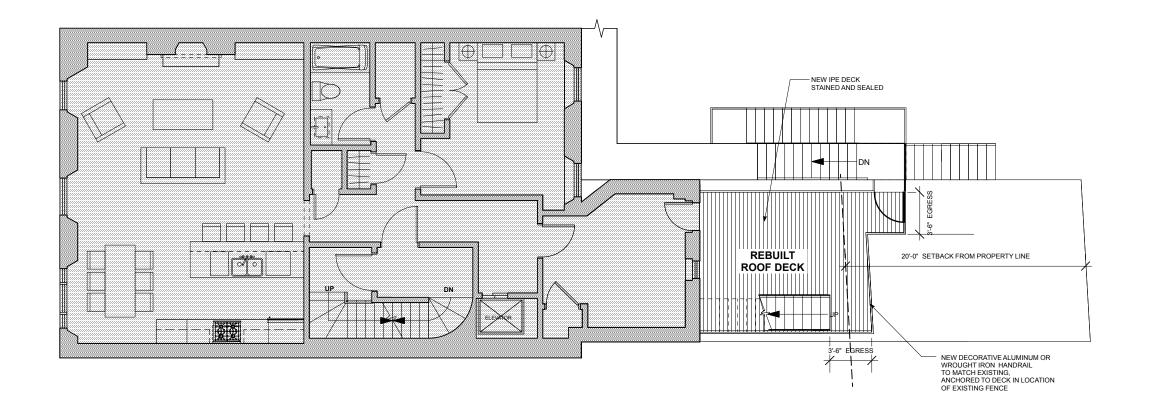




Scale: 1/8" = 1'-0"

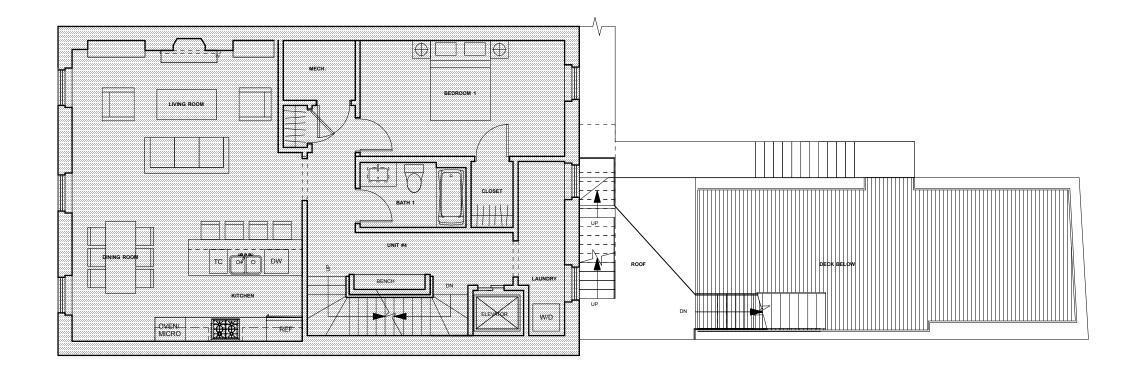




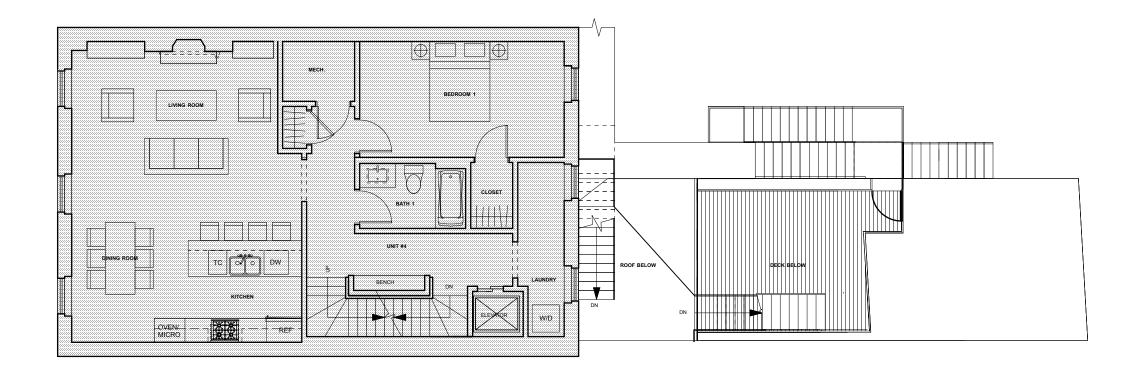




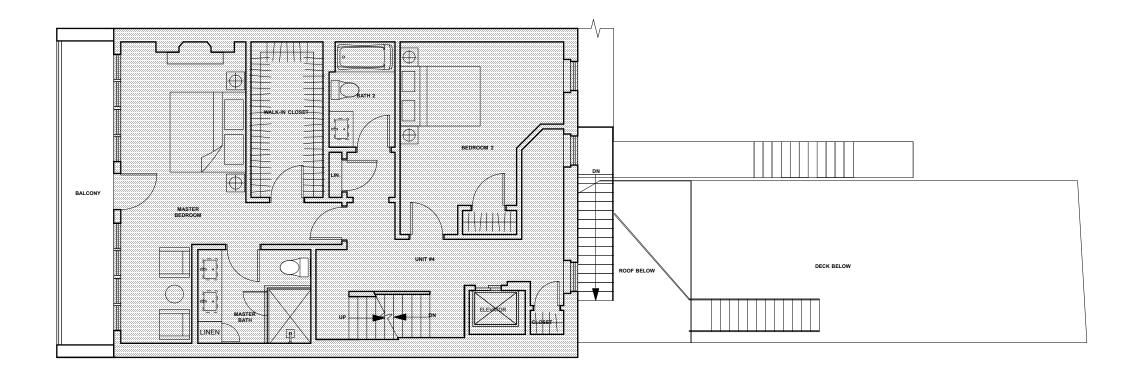
Scale: 1/8" = 1'-0"



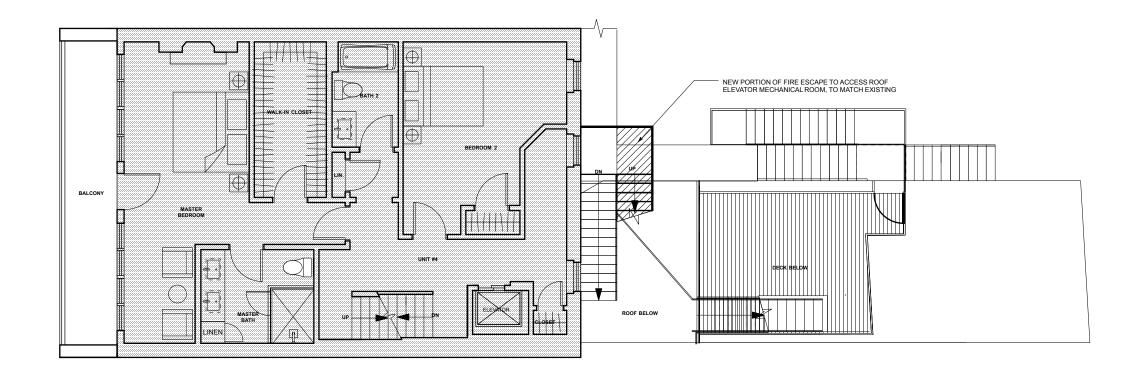




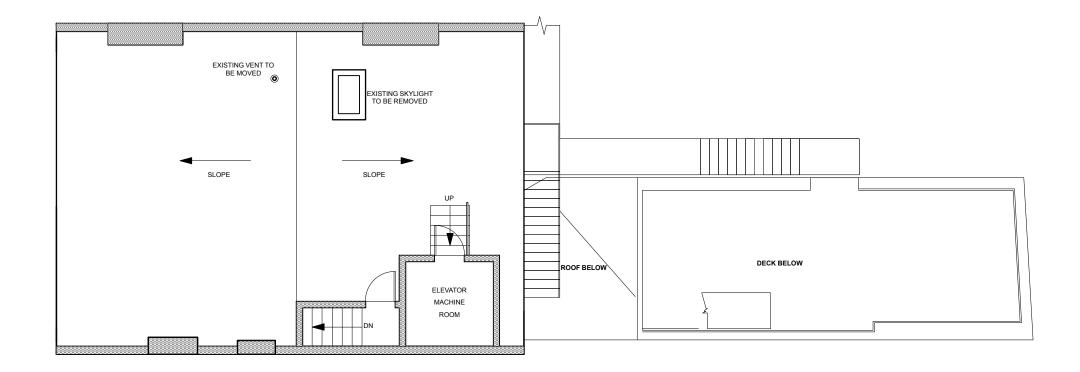


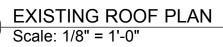




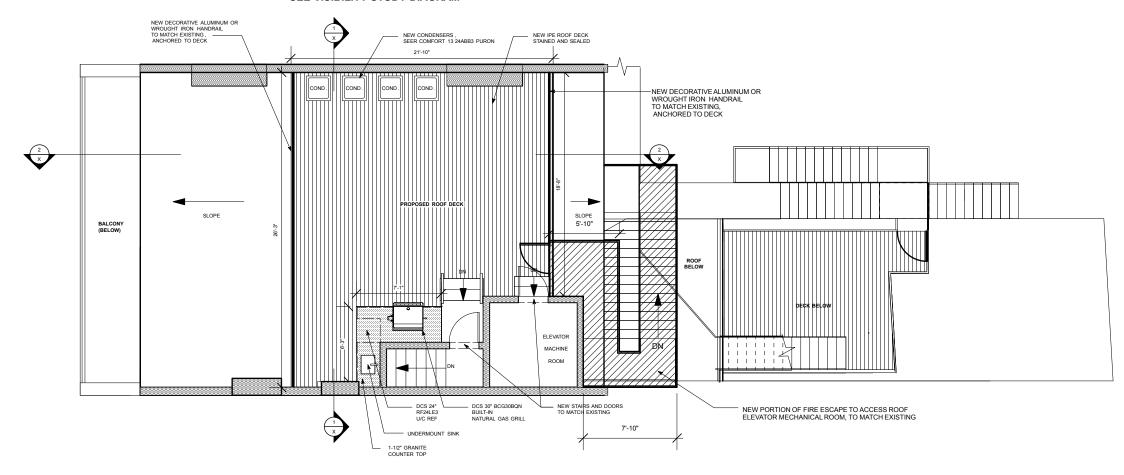


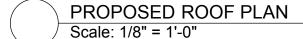


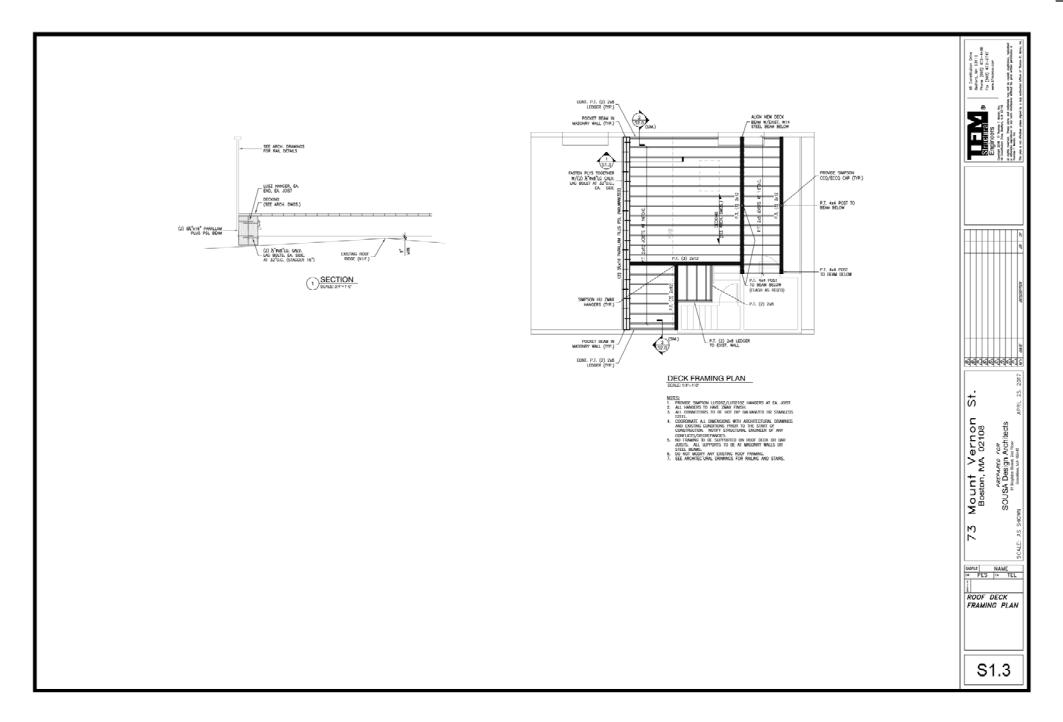




NOTE: DECK AND RAILING CANNOT BE SEEN FROM PUBLIC WAY (MT VERNON ST), SEE VISIBILITY STUDY DIAGRAM









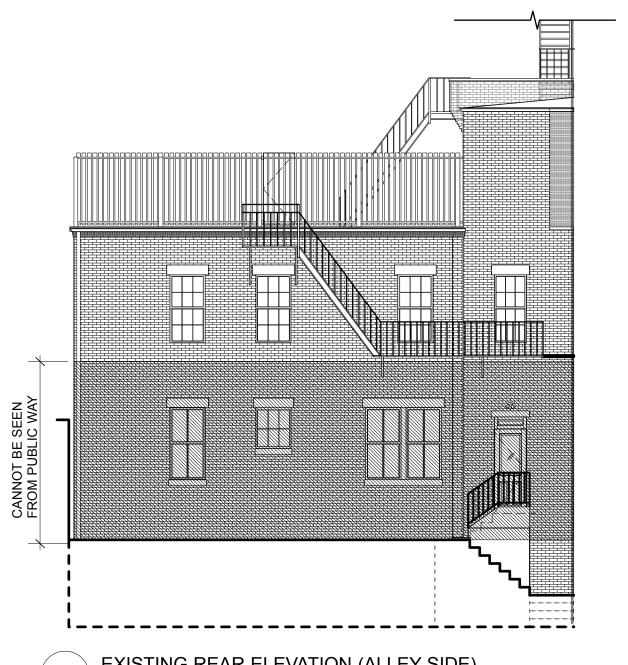


EXISTING FRONT ELEVATION (MOUNT VERNON STREET) Scale: 1/8" = 1'-0"

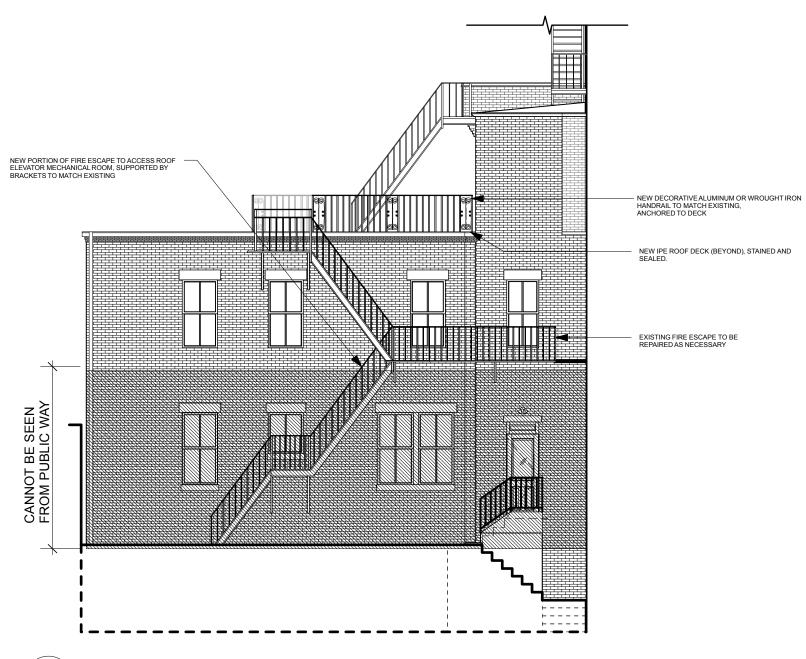
PROPOSED FRONT ELEVATION (MOUNT VERNON STREET) Scale: 1/8" = 1'-0"



73 MOUNT VERNON STREET BOSTON, MA 02108



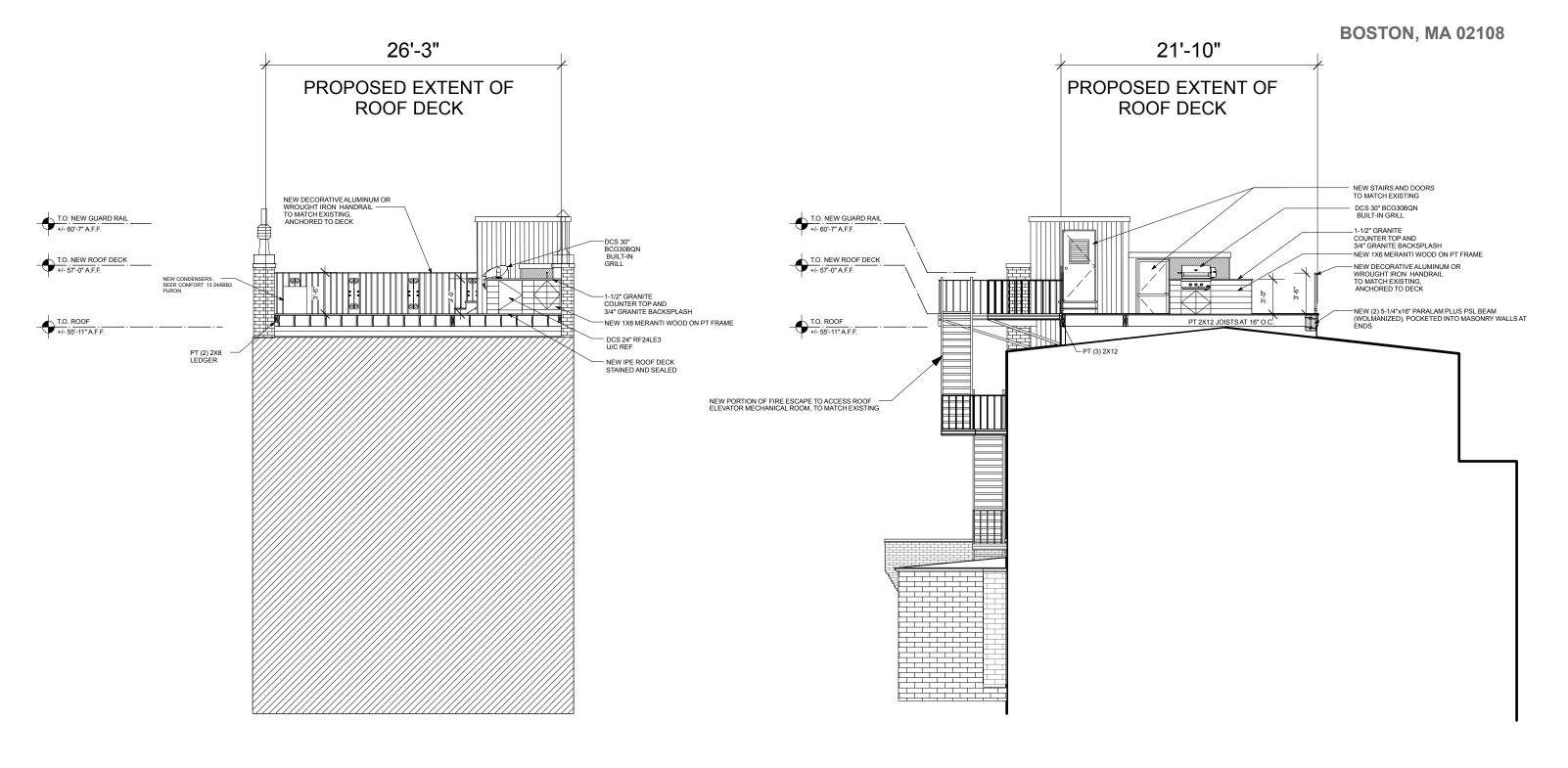
EXISTING REAR ELEVATION (ALLEY SIDE)
Scale: 1/8" = 1'-0"



PROPOSED REAR ELEVATION (ALLEY SIDE)
Scale: 1/8" = 1'-0"

SOUSA design Architects

73 MOUNT VERNON STREET

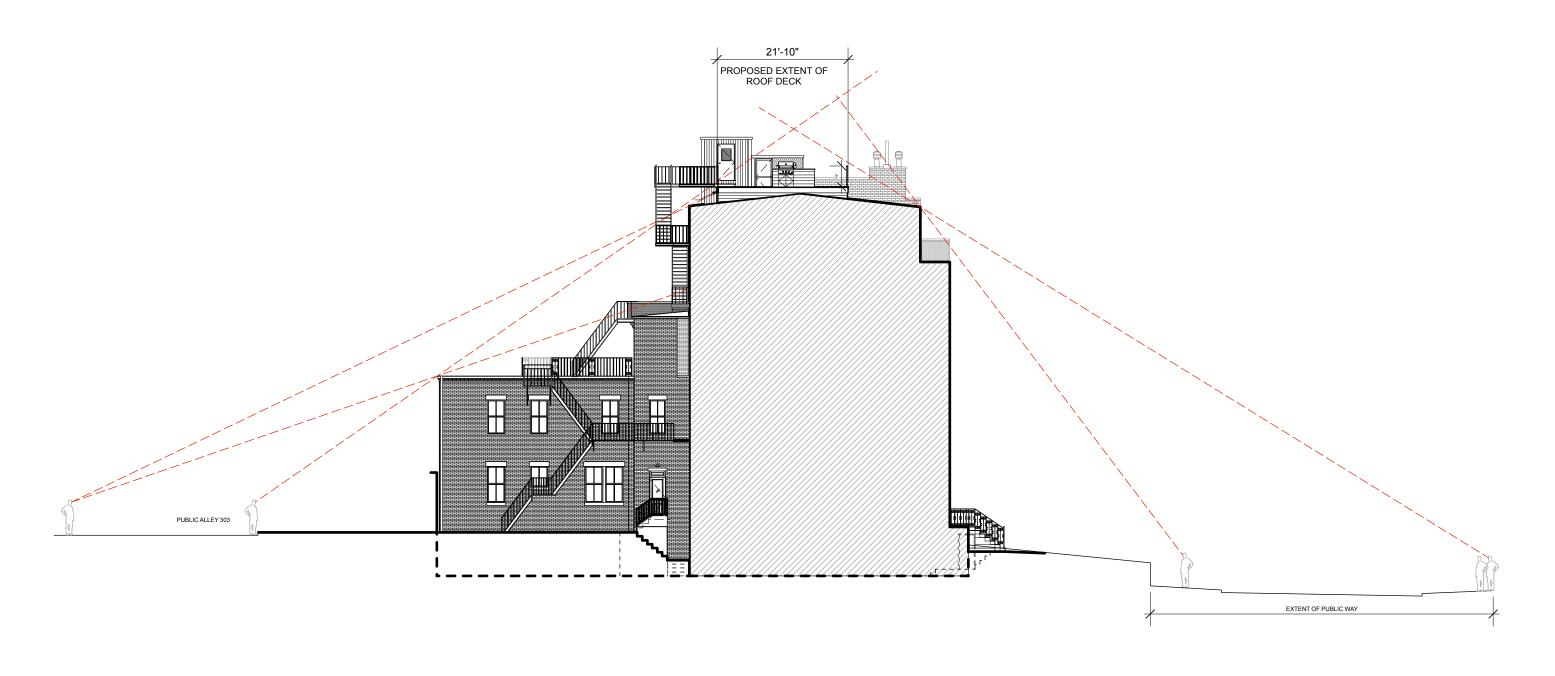


PROPOSED ROOF DECK SECTION
Scale: 1/8" = 1'-0"

PROPOSED ROOF DECK SECTION
Scale: 1/8" = 1'-0"

SOUSA design

73 MOUNT VERNON STREET BOSTON, MA 02108





SITE PLAN (VISIBILITY STUDY) - PUBLIC ALLEY 303

SOUSA design






PHOTO #1

PHOTO #2



SOUSA design


Architects



73 MOUNT VERNON STREET BOSTON, MA 02108


SOUSA design A r c h i t e c t s














NOTE: DECK AND RAILING CANNOT BE SEEN FROM PUBLIC WAY (MT VERNON ST), SEE VISIBILITY STUDY DIAGRAM






NOTE: DECK AND RAILING CANNOT BE SEEN FROM PUBLIC WAY (PUBLIC ALLEY 303) WHEN TREES ARE IN BLOOM













Lamb and Ritchie Company, Inc. 5k Copper Gutter Royal Brown Finish



Lamb & Ritchie Company, Inc.
3" Corrugated
Copper Downspout
Royal Brown Finish

